

	Ł
71	
\boldsymbol{u}	

^b UNIVERSITÄT BERN

OESCHGER CENTRE CLIMATE CHANGE RESEARCH



ERA-CLIM2 Review Meeting

WP3 Overview

Stefan Brönnimann

Overview



^b UNIVERSITÄT BERN

- Work achieved during last 9 months D.3.3
 D.3.6, 3.7
 D.3.10, 3.13, 3.14
 D.3.19
- > Outreach and publications

Registry -> Updated, Delivered

UNIVERSITÄT BERN

Portuquês

OESCHGER CENTRE CLIMATE CHANGE RESEARCH



Global Climate Data Registry



Surface Data

Data Submission

Guidelines



Upper Air Data



🕑 Sian Up

Login

Moving Upper Air Data



Maritime Data

Meteo Database



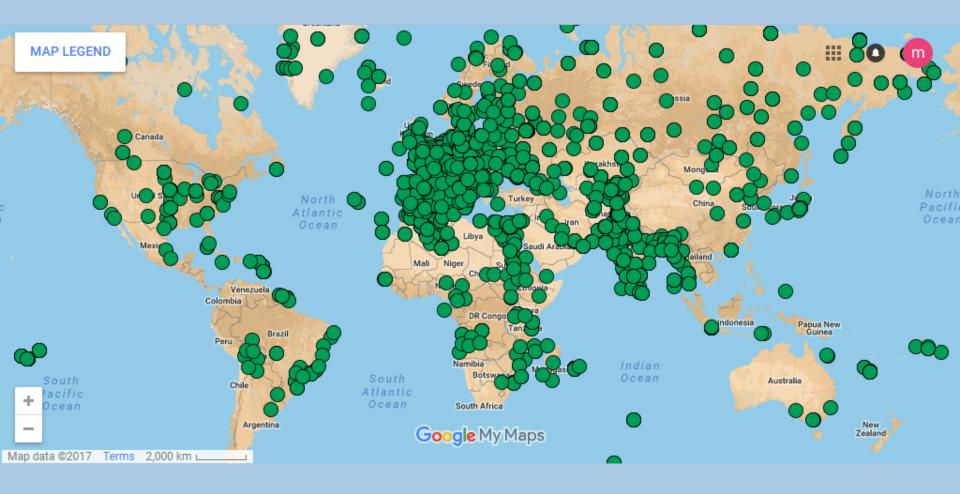


European Reanalysis of Global

Upper-air data (fixed platforms)

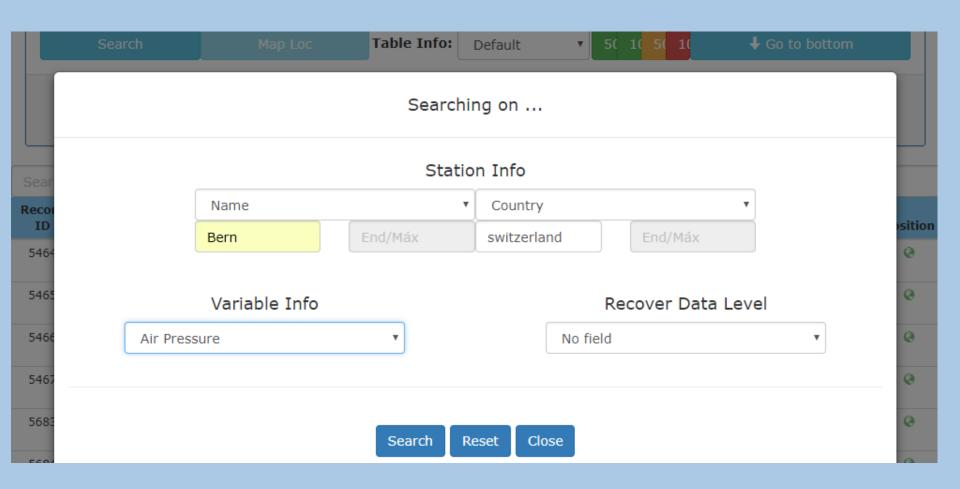


[⊅] UNIVERSITÄT BERN



Cross-searchable

^b UNIVERSITÄT BERN



D3.6/D3.7: QC'ed version of rescued data

^D UNIVERSITÄT BERN

OESCHGER CENTRE CLIMATE CHANGE RESEARCH

- Surface data QC'ed by FCiências.ID
- Upper-air data sent to RIHMI for QC, then distributed to UVIE, UBERN and ECMWF
- > Data and report delivered....

> ... but data rescue will go on



Observations for reanalyses

^b UNIVERSITÄT BERN

- > Initial disappointment ("our data are not used") is now resolved
- > Observations are one cycle ahead of production
- > Data will be used in ERA5 extension
- No "ERA-CLIM2" data sets, but rather contributions of ERA-CLIM2 to updates af many individual data sets (ISPD, CHUAN, HadISST, etc.)
- > Session on observations at IRC5 conference
- > Overview paper on "Observations for Reanalysis" submitted

QC'ed Data

 Table 2: Upper-air observations (in station days) digitized and processed within ERA-CLIM and ERA-CLIM2 (CHUANv2.1, http://giub-torrent.unibe.ch/eraclim2).

Source	Imaged	Digitized	QC'ed
Russian radiosonde data, for 41 stations, 1938-1964	167401	167401	167401
Daily Weather Report, Germany, 1903-1934	118020	117837	114187
India Meteorol. Dept., 1928-1936	113779	113779	113779
Indian Daily Weather Report, 1938-1942	106379	106379	106379
Pakistan daily Weather report, 1949-1956	101714	101714	101714
Daily Weather Report, Cairo, 1920-1953	68184	68184	<mark>68184</mark>
Aerological Observations, Netherlands, 1909-1940	59054	59054	59054
Internatioanl Days, 1923-1928	53883	53883	53725
Monthly Bulletin, Portugal, 1938-1956	27402	23292	23292
Annual Bulletin, Finland, 1919-1934	19583	19583	19583
Moving upper-air data, 1888-1947	9000	9000	9000
MétéoFrance Data Base, 1948-1958	0	33818	33818
Comptes Rendus, 1923-1957	216608	86476	67201
Other French sources, 1900-1957	98894	35375	25210
Spanish data, 1913-1961	15239	5011	5011
Portuguese Annals, 1912-1972	28772	28772	28772
Other sources, upper-air	77632	75746	75762

December 15, 2017

Data Rescue and QC: FCiências.ID

UNIVERSITÄT BERN ..

b

1

1358	1951	1952	1959	1954	1955	1956	1357	1958	Profind	
						Alla Palesa	Alla Palesa		Zgearnareie	Sigiliard
					Arrest	Anned	Annual	Ad	Agraesseeie	In Program
						AntoFaganta	AntoFaganta	AntoFaganta	- Square areir	Schigiliech
						Ariss	Arias	Aries	- Square areir	Se bele
								Raja Palena	Agramatic	
						Palmaneda	Palmaneda	Palmaneda	Agreen average	
IIala	Pellala	Pellala	Pellala	Pellala	Pellala	Pellala	Pellala	Pellala	A generation of the	
					Castra	Castra	Castra		A generative	
						Chailanal	Chailanal	Chailanal	A generative	
						Chile Chine	Chile Chine	Chile Chine	Squeenerie.	
			Chills.			Chills.	Chillis.	Chills.	1-1 generation	
lina	Calina	Calina	Calina	Calina	Calina	Calina	Calina	Calias	A generation of the	
			Casaryaifa		Casarpaiés	Casargaiúa	Casarpaiés		1-3 generative	
						Capitapé	Capispé	Capispé	Agreements.	
						Caghaigae	Caghaigar	Caghaigar	A generative	
iala Redealar	Crists Redealar				Crisis Redealar		Crisls Redealer	Crisls Redeales	A generation of the	
riaŭ	Carial	Carial	Carial	Carial	Carial	Carial	Cariaé	Cariaé	2-Equation and in	
				Infade Panna			Infa de Pannoa	Inlade Panna	Squarenerie	
Pasgar	El Pangar	El Pangar	El Pangar	El Pangar	El Paugar	El Dangar	El Pasgar	El Pangar	Age are acceled	
					Talaleafa	Palalenta	Palaleafa	Palaleafa	Agranateir	
						Ignigue - Canana			Agranation	
					Ignigar - Lan Car			Igniger - Lee Ce	Agranatio	
			La Serena	La Serena	LaSerena	La Serena	La Serena	La Serena	Square series	
						Linaren	Lisarra	Lisarra	Agrangerie	
					Lassashr	Lassasbr	Lassasbr		A generative in the	
			Las Regeles			Las Augeles	Las Asgeles	Las Augeles	1-1 generative	
• Cereillau	Las Crevillas	Las Crevillas	Las Crevillas	Las Crevillas	Las Creeillas	Las Crevillas	Las Creeillas	Las Creeillas	Agramatic	
					0	0	0	0	Agraesseeie	
alle	Onally	Onally	Onally	Onally	Onally	Onally	Onally	Onally	Agraes seeie	
							Parrla Agafa	Parrla Agafa	A grant areir	
						Parela Edfa		Parrla Edfa	Adaptar areir	
						Parria Haali	Parria Haall	Parria Haall	Agraesseeie	
					Quellán	Quellés	Quellés	Quellés	Agraesseeie	
ialeea	Quistres	Quislees	Quistres	Quisters	Quislees	Quislees	Quislers	Quislers	Agrammerie .	
	Rannágna	Rannágna	Rannägna	Rannágna	Rannágna	Rannágna	Rannágna	Rannägna	A generation of the	
						Ris Cissra	Ris Cissra	Ria Ciaara	A grant areir	
			Trass		Trass	Trass	Trass	T	14 generation	
				Takalaka	Takalaka	Takalaka	Tabalaba	Tabalaba	Squarenerie	
					Valdinia	Yaldinia	Yaldinia	Valdinia	Agearanceie	
						Vallenae	Vallenae	Vallenae	A general average	
			Vieleria		Vieleria	Vieleria	Yislaria	Vieleria	1-1 second second	

MeteoFrance

^b UNIVERSITÄT BERN

OESCHGER CENTRE CLIMATE CHANGE RESEARCH

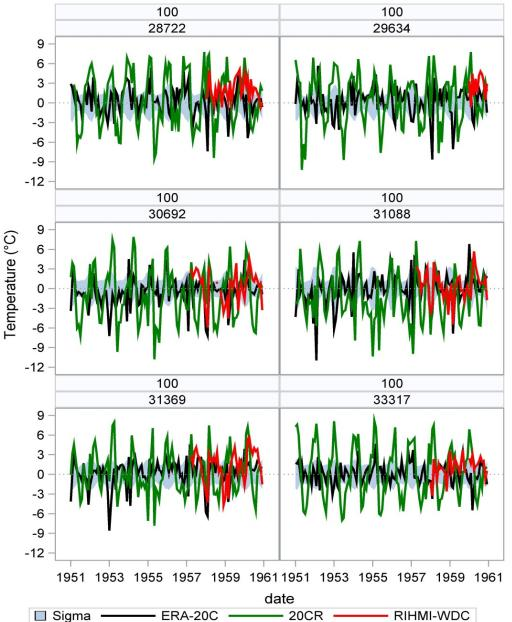
- > Data rescue has become an internal activity that is continued
- Involves many MeteoFrance offices overseas
- Keying is mainly outsourced
- > Basic QC before delivery (unit, thresholds)
- > 176 out of 413 lines of ERA-CLIM2 inventory identified as high priority
- > Two deliveries of QC'ed series in 2017 (June and October)

Status today:

Upper-air digitising has been completed for 145 high priority lines of ERA-CLIM2 inventory (82 % of high priorities lines). Few digitised series have not been supplied (QC in process)

ERA-CLIM2 Review Meeting

RIHMI: Upper-air data





^b UNIVERSITÄT BERN

OESCHGER CENTRE CLIMATE CHANGE RESEARCH

Panel: monthly anomalies for 100hPa Temperature for group of 6 stations for 1951-1960 Grey shaded – monthly climatology sigmas ERA-20C – black 20CR v2 – green **RIHMI digitized - red** ERA-20C better corresponds to climatology!



Continuation within Copernicus

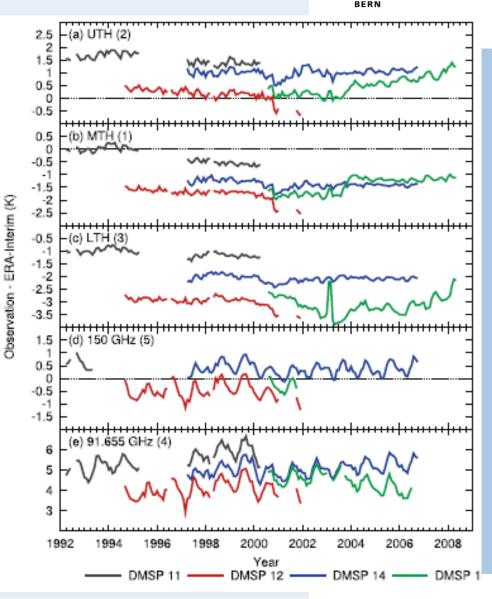
b UNIVERSITÄT BERN

- Several partners now in Copernicus C3S "Data Rescue Services" (together with UERRA, etc.)
- No data rescue funded (except Southern Extratropics)
- > But registry, QC code, formatting tools, etc.
- New link to data holdings (Lot 2)

D3.11 - FCDR SSM/T2 and AMSU-B/MHS radiances (1991-2012) In collaboration with CM SAF (MetOffice)

Done:

- CM SAF evaluated the following issues: scan & time dependent biases, diurnal cycle aliasing (orbit drift), assessment of intercalibration method;
- CM SAF prepared inter-calibration ATBD for SSM/T2, AMSU-B and MHS, and delivered first data record which had not the quality expected;
- Revised the method for all instruments using the ERA Interim feedback archive and generated FCDR;
- Validated and delivered D3.11 in August 2017.



U

UNIVERSITÄT

D3.12 - FCDR MFG and MSG radiances (1982-2014)

^b Universität Bern

OESCHGER CENTRE CLIMATE CHANGE RESEARCH

Done:

- Developed infra-red (IR) and water vapour (WV) re-calibration method;
- Generated IR and WV re-calibration coefficients for each individual MFG and MSG instrument (could not finish until end of 2016 because of not enough disc space for IASI data in the old compute environment);
- Generated band adjustment factor matrix (to enable homogenisation of the time series to any of the Meteosat satellites);
- Presented method in several conferences (EUMETSAT, ESA Living Planet, SPIE Asia), publication in preparation;
- Verified impact of re-calibrated IR/WV data for land surface temperature retrieval (CM SAF);
- Defined standard NetCDF format of the FCDR of MFG and MSG radiances;
- Generated the MFG and MSG image files containing the re-calibration coefficients in standard NetCDF format and standalone calibration coefficient files;
- Wrote report and submitted D3.12 in August 2017.

D3.10 - AVHRR polar winds (1982-2011)

u^{b}

^b UNIVERSITÄT BERN

OESCHGER CENTRE CLIMATE CHANGE RESEARCH

Done

- Collected AVHRR GAC data (1982-2014) from the CM SAF (based on NOAA PATMOS-X AVHRR L1b data);
- Implementation, testing and verification of AVHRR-GAC based polar winds;
- Ingestion of AVHRR GAC data into EUMETSAT algorithm;
- Adaptation of EUMETSAT algorithm to AVHRR GAC resolution. Verified that GAC data do not look different compared to LAC data
- Implementation, test and verification of EUMETSAT algorithm;
- Processing and validation with EUMETSAT algorithm (ongoing);
- Drafting of report (ongoing);
- D3.10 expected on 12 January 2018.

D3.13 - TCDR MFG and MSG AMVs (1982 - 2014)

D UNIVERSITÄT BERN

Item	Development	Integration	Processing
Processing Environment	Modified framework on new infrastructure	Completed	N/A
Cloud Detection	Integration of CM SAF algorithm for MFG/MSG	Completed	Completed
Cloud Top Height	MFG development, MSG exist (based on EUMETSAT method)	Completed	Completed
ASR	None (reuse of EUMETSAT method)	Completed	Completed
CSR	None (reuse of EUMETSAT method)	Completed	Completed
AMV	Adaptation of MSG algorithm to MFG	Completed	Ongoing

- Uses new images from D3.12;
- AMV processing will need until early January 2018;
- Final report can only be finished by 25 January 2018.

D3.14 – FCDR Radio Occultation (2001-2014) (GRAS/CHAMP/COSMIC/GRACE)

b
UNIVERSITÄT
BERN
OESCHGER CENTRE

CLIMATE CHANGE RESEARCH

Done

- Completed the update to WaveOptics based processor for GRAS on Metop;
- Processed GRAS data (Metop-A and Metop-B) with the WaveOptics processor;
- Validation of GRAS bending angles revealed systematic error in height referencing due to non consideration of 26,000 year Earth precession;
- Corrected and reprocessed Metop-A (27/10/2016-31/12/2015) and Metop-B (29/09/2012-31/12/2015) with a further improved WaveOptics processor (improved vertical smoothing);
- Processed whole COSMIC mission data;
- Processed whole CHAMP mission data;
- Still work on validation items for COSMIC and CHAMP;
- Drafted deliverable report to be finished by 12/01/2018.
- News from 9:58 today: report already finalised Joerg reviews it on the train and submits next week.

D3.18/D3.19 – Snow Data Products



OESCHGER CENTRE CLIMATE CHANGE RESEARCH

D3.19: What is a snow course

 A typical Eurasian snow course (from Finland)



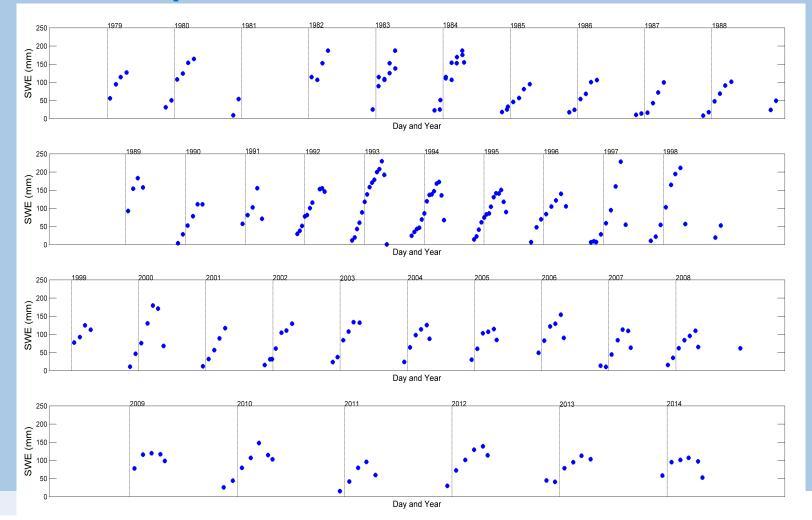


D3.19 – Snow Course Data



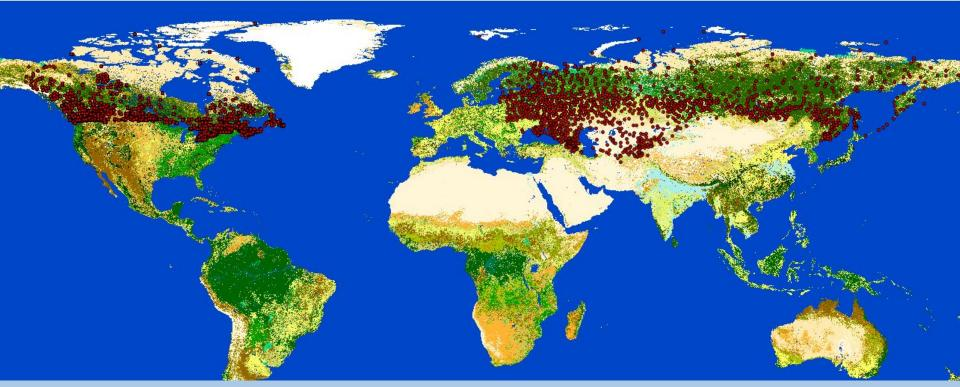
OESCHGER CENTRE CLIMATE CHANGE RESEARCH

Example on Finnish snow course data



Deliverable D3.19: Quality controlled in situ snow data base (from snow courses) http://litdb.fmi.fi/eraclim2.php





- Time period 1935-2009 (30 000 snow courses)
- Total number of observations around 1 million
- Variables (average values from distributed samples):
 - Snow Water Equivalent (SWE)
 - Snow Dept (SD)
 - Snow Density



OESCHGER CENTRE CLIMATE CHANGE RESEARCH

http://litdb.fmi.fi/eraclim2.php

ILMATIETEEN LAITOS METEOROLOGISKA INSTITUTET FINNISH METEOROLOGICAL INSTITUTE

> OBSERVATIONS AT THE ARCTIC RESEARCH CENTRE SODANKYLÄ, FINLAND, (67.367°N, 26.629°E, 179M)

> > ERA-CLIM2

HOME

CAMPAIGNS

SATELLITE ACTIVITIES

Measurement fields:

PALLAS

SAARISELKÄ

AUTOMATIC WEATHER STATION

CO₂ FLUX MAST

INTENSIVE OBSERVATION AREA

LICHEN FENCE

MICROMETEOROLOGICAL MAST

MICROMETEOROLOGICAL MAST FIELD

PEATLAND FIELD

RADIATION TOWER

ROAD WEATHER STATION



Description: Northern Hemisphere Snow Water Equivalent (SWE) data compiled by FMI-ARC for the ERA-CLIM2 project.

Data file columns:

- 1. Course (WMO station number or value based on national numbering or running number)
- 2. LAT (decimal degrees)
- 3. LON
- 4. DOY (day of year)
- 5. SWE (snow water equivalent, mm)
- 6. rho (snow bulk density, g/cm^3)
- 7. SD (snow depth, cm)
- 8. Julian day
- 9. Year
- 10. Snow course altitude (m)
- 11. Data Source (1=INTAS-SCCONE/RIHMI-WDC, 2 = Finnish Environment Institute, 3 = Environment Canada)

DATA FILES:

MAT-file

TXT-file

METADATA FILE:

TXT-file

For more information contact Miia Salminen (firstname.lastname@fmi.fi).

Page updated 19 April, 2016

D3.19 – Snow Course Data

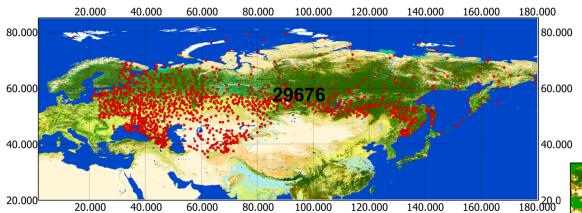


OESCHGER CENTRE CLIMATE CHANGE RESEARCH

29676



Example: WMO station 29676



Deliverable D3.18: Prototype snow data product (GlobSnow development product) for reanalysis


Climate Data Record on snow cover:

- Hemispeheric snow mass given by Snow Water Equivalent (SWE)
- Validated ERACLIM-2 data record giving daily values for the period 1979-2016
- Product based on combination of spaceborne microwave radiometer data, optical satellite data and *in situ* observed synoptic snow depth observations
- Data set available at: http://www.globsnow.info/ swe/archive_v2.1_Eraclim

Snow water equivalent (example for 19.2.2017, white color indicating SWE>200 mm)

UNIVERSITÄT BERN

OESCHGER CENTRE

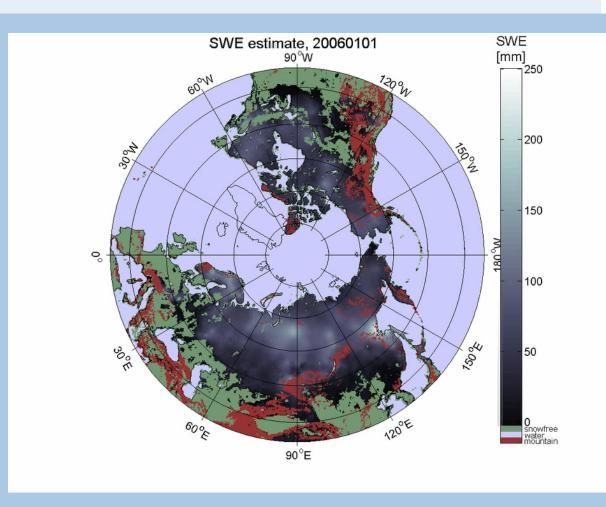




D3.18 – Snow Water Equivalent



OESCHGER CENTRE CLIMATE CHANGE RESEARCH



Finnish Meteorological Institute

Outreach



^b UNIVERSITÄT BERN

- Common WP3 Publication: Submitted to BAMS
- > Researcher's night: video
- > Researcher's night: website
- > Book publication
- > Many other publications