



esiwace

CENTRE OF EXCELLENCE IN SIMULATION OF WEATHER AND CLIMATE IN EUROPE

Joachim Biercamp Deutsches Klimarechenzentrum (DKRZ)

The ESiWACE project has received funding from the European Union's Horizon 2020 research and innovation programme under grant agreement No 675191

This material reflects only the author's view and the Commission is not responsible for any use that may be made of the information it contains.







1. Introduction

2. ESiWACE selected results

3. ESiWACE2 plans



Joachim Biercamp, DKRZ - ESiWACE





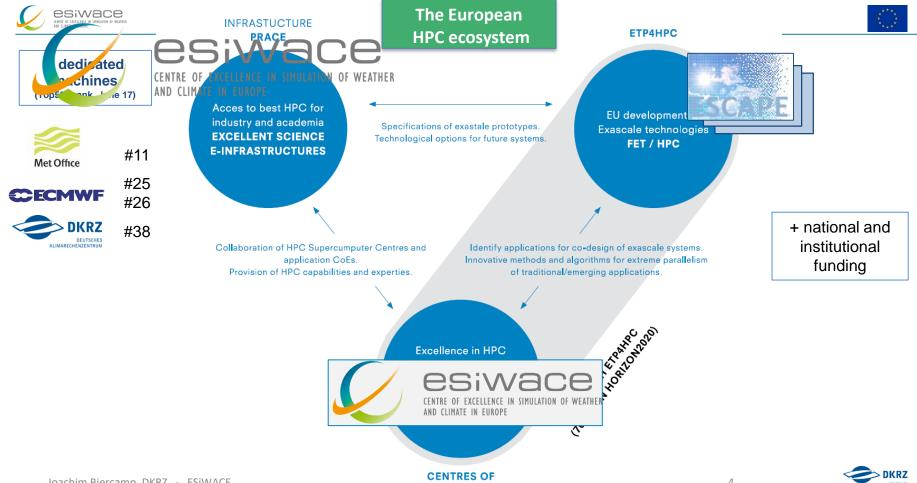
The weather & climate community has a "nearly infinite" need for computing capability and computing capacity:

• We could and would do better science if we had faster (better) HPC

This community has a growing problem with HPC

- Systems get broader not faster (in fact the may get slower)
- It is increasingly difficult to make progress in leveraging new systems
- The market is driven by cell phones and deep learning





EXCELLENCE

Joachim Biercamp, DKRZ - ESiWACE

4







Funded from European Union; Horizon 2020; In grant preparation (ready for signature) Duration Jan. 2019 – Dec. 2022 Funding: ca 8 Mio €







• ESiWACE will substantially improve the efficiency and productivity of numerical weather and climate simulation on high-performance computing platforms.

• ESiWACE will support the end-to-end workflow of global Earth system modelling for weather and climate simulation in high performance computing environments.







Selected results











Global high-resolution model demonstrators:

- Demonstrate computability of:
 - 1km global Atmosphere, IFS, 2017
 - 1km global Atmosphere, ICON, 2017
 - 1km global Ocean, NEMO, 2019
 - at least 10km global, coupled ESM, EC-EARTH, 2019
 - target 1km global, coupled ESM, ICON-ESM, 2019
- Demonstrate that size and communality of the problem justifies a coordinated approach and strategic investment

Developing the next generation of climate and weather codes and related environments for exascale is a long-standing issue, beyond what ESiWACE can do in 4 years, but to which ESiWACE will help paving the way.

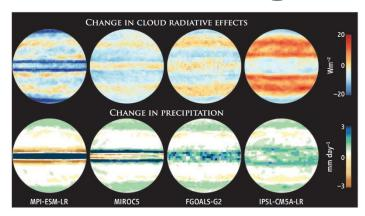




ICON-APE @1.25km

and IFS @1.3km

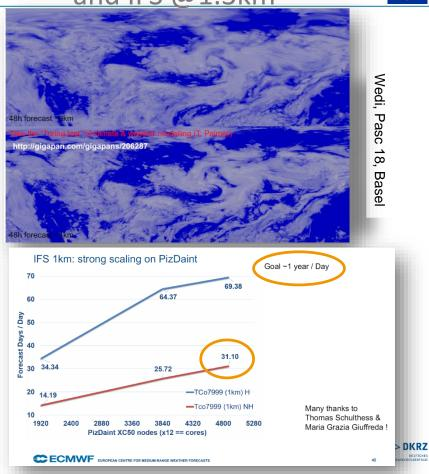




Aqua planet simulations: From Stevens, Bony (2013). Science 340 (6136), 1053-1054

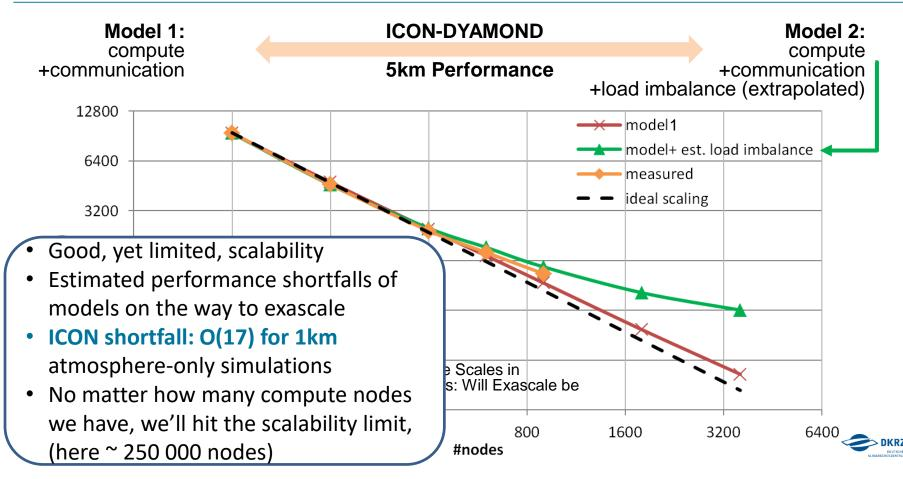
- 1.25km resolution, 335 544 320 horizontal cells, 45 vertical levels
- 1408 nodes, hybrid 2MPI x 18 OpenMP configuration
 -> ca. 50.000 cores
- throughput: 1.8 simulated days per day (no IO)

benchmark (160km - 5km) available at: https://redmine.dkrz.de/projects/icon-benchmark/wiki/









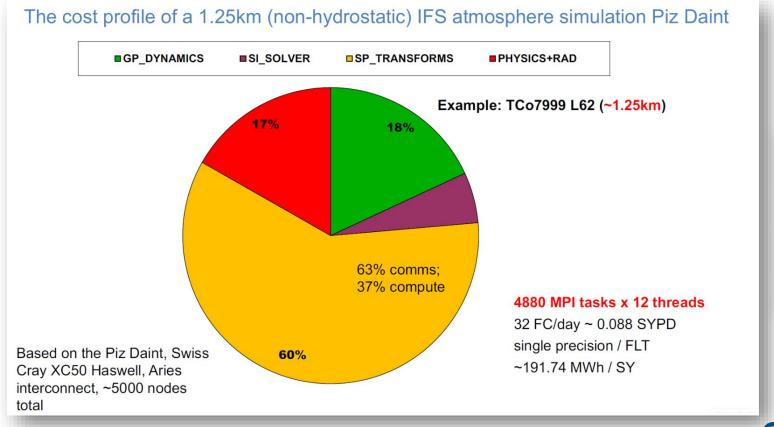




Nils

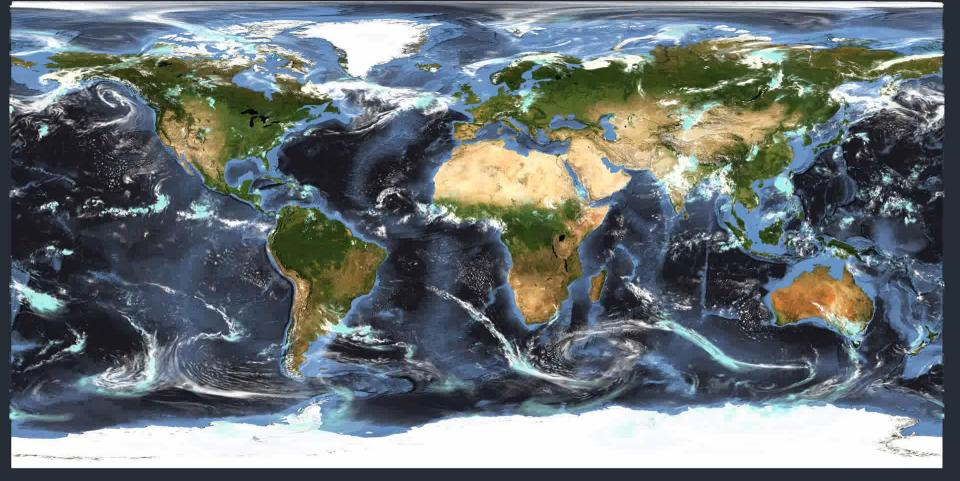
Wedi,

Pasc

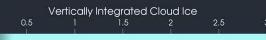


11





ICON DYAMOND R2B10 2.5km Resolution 01.08.2016 at 00:00 Vertically Integrated Cloud Water 0.005 0.01 0.02 0.05 0.1 0.2 0.5 1 2 5






Fostering international collaboration



DYAMOND

DYnamics of the Atmospheric general circulation Modeled On Non-hydrostatic Domains



Identifying similarities and differences that emerge at storm resolving scales (1 km to 5 km) as compared to traditional (hydrostatic-scale) representations of the atmospheric circulation;

Open to all interested international groups Technical support through ESiWACE

https://www.esiwace.eu/services/dyamond

Joachim Biercamp, DKRZ - ESiWACE Reading, 25 Sept 2018








| Model | Horizontal Resolution | Vertical level | Model top | #columns | data | |
|-----------------------------|--------------------------|----------------|-----------|------------|--------|--------------|
| SAM | 4km | 74 | 37km | 42,467,328 | 38TB | \checkmark |
| FV3 | 3.25km | 75 | 3hPa | 56,623,104 | 62TB | \checkmark |
| ICON | 2.5km | 90 | 75km | 83,886,080 | 132TB | \checkmark |
| ICON (varying/fixed SST) | 5km | 90 | 75km | 20,971,520 | 8/28Tb | \checkmark |
| NICAM | 3.5km | 78 | 50km | 41,943,042 | 28TB | |
| NICAM | 7km | 78 | 50km | 10,485,762 | 7ТВ | |










NASA worldview



Matthias Brueck (MPI)







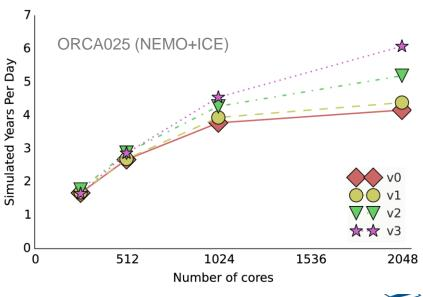
Finding, analysing and solving MPI communication bottlenecks in Earth System models

Journal of Computational Science

Oriol Tintó Prims, Miguel Castrillo, Mario C. Acosta, Oriol Mula-Valls, Alicia Sanchez Lorente, Kim Serradell, Ana Cortés, Francisco J.Doblas-Reyes

Highlights

- There was not a well established method to find MPI issues in Earth Science models.
- A performance analysis of ESMs can lead to productive and efficient optimizations.
- State-of-the-art ESMs still use algorithms not suitable for massive-parallel systems.







Slide:

Neil Massey, STFC, RAL

JDMA: a prototype tape library for advanced tape subsystems

- JASMIN Data Migration App(lication)
- A multi-tiered storage library
 - Provides a single API to users to move data to and from different storage systems
 - HTTP API running on webserver, database records requests and file metadata
 - Command line client which interfaces to HTTP API
- Multiple storage "backends" supported:
 - Amazon S3 (Simple Storage Solution) for Object Stores and AWS
 - FTP, also for tape systems with a FTP interface
 - Elastic Tape a proprietary tape system based on CASTOR
- Backends have a "plug-in" architecture:
 - Extra backends can be added by writing the plug-in
- A number of daemons (scheduled processes) carry out the data transfer
 - Asynchronously
 - On behalf of the user







JDMA: a prototype tape library for advanced tape subsystems

JDMA client Backends Worker Processes ElasticTape jdma lock Web server jdma_pack FTP jdma_transfer HTTP API Database idma monitor jdma_verify ObjectStore jdma_tidy

Figure 2: System structure of the JDMA showing the client, HTTP API residing on the webserver, the central database containing information about the migrations and requests, the worker processes which carry out the migrations and requests, the worker processes which carry out the migrations

0

Slide:

Neil Massey, STFC, RAL



National Centre for Earth Observation



Centre for Environmental Data Analysis Science and technology facilities council Natural environment research council



Exchange and collaborate: ENES HPC workshops







The Series of ENES HPCworkshops is co-organized by ESiWACE and IS-ENES with the ENES HPC task force







Reading, 25 Sept 2018





ESiWACE2 plans

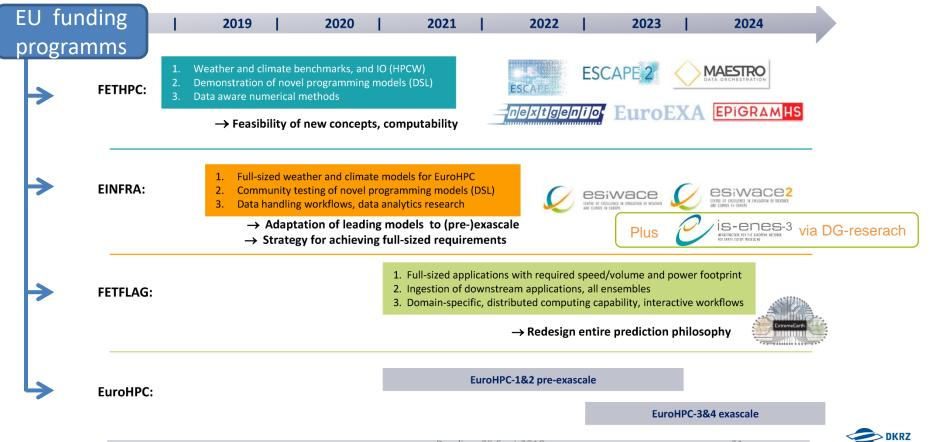






weather & climate computing as driver for HPC









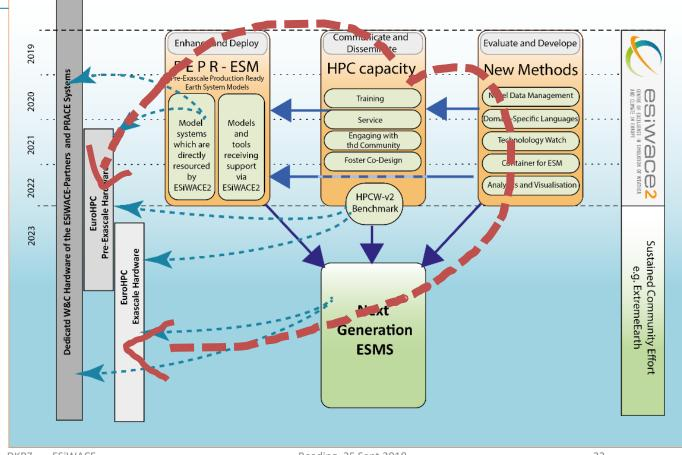


- 1. Enable leading European weather and climate models to leverage the available performance of pre-exascale systems with regard to both compute and data capacity in 2021.
- 2. Prepare the weather and climate community to be able to make use of exascale systems when they become available.















- WP1 Cutting Edge Resolution in Earth system modelling
- WP2 Establish and watch new technologies for the community
- WP3 HPC services to prepare the weather and climate community for the pre-exascale
- WP4 Data Handling at Scale
- WP5 Data post-processing, analytics and visualisation
- WP6 Community engagement and Training
- WP7 Coordination, Management and Dissemination








WP1 will develop coupled weather and climate models in unprecedented technical quality and performance as well as the organisational framework to assess their scientific performance.

Lead: Peter Bauer ECMWF; Joachim Biercamp, DKRZ

- Extend the ESiWACE demonstrator approach to production type configurations:
 For fixed SYPD (=1) push resolution as high as technically feasible. Tentative goal:
 - EC-Earth: 16 km (TL1279) atmosphere coupled to a 1/12 degree (~8 km) ocean
 - ECMWF: 5 km (TCo1999) atmosphere coupled to a ¼ degree (25 km) ocean
 - ICON-ESM: 5 km atmosphere coupled to a 5 km ocean, aiming at higher resolutions for the ocean
 - The IPSL model: 10 km atmosphere coupled to a 1/12 degree (~8 km) ocean
- Extend the DYAMOND idea and provide the necessary infrastructure







WP2 will establish, evaluate and watch new technologies to prepare climate and weather simulation for the exascale era.

Lead: Rupert Ford, STFC; Carlos Osuna, MeteoSwiss

- Establish DSLs in the community
- Evaluate Concurrent Components to improve performance
- Evaluate Containers to port Earth system models to new hardware
- Watch emerging technologies



WP3 will develop and provide services to improve performance and portability of climate codes with respect to existing and upcoming tier1 and tier0 computers..

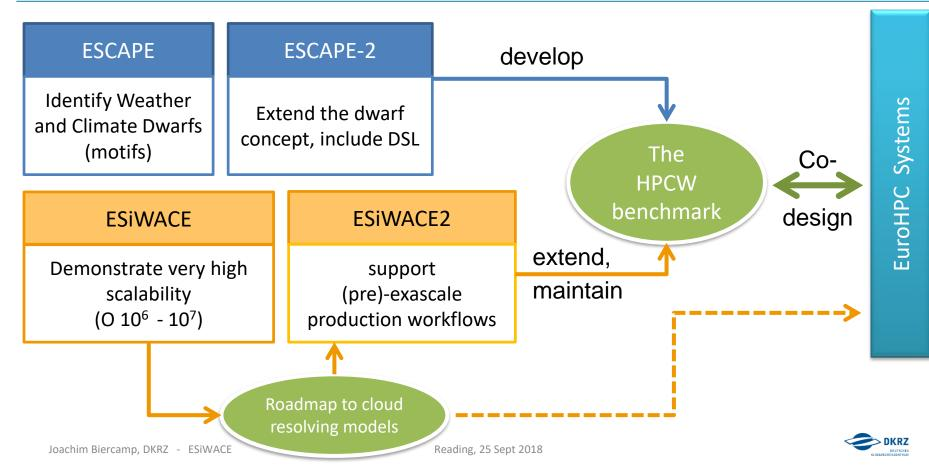
Lead: Ben van Werhoven, NLeSC; Erwan Raffin, Bull/ATOS

- Open call for service requests to organise support for existing Earth system models that target the European pre-exascale systems planned for 2021.
 - Model portability and refactoring
 - Coupling, IO and workflows
- Weather and climate benchmarking
 - "HPCW" (V1.0 developed by ESCAPE-2)





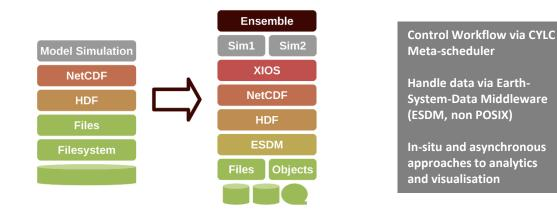






WP4 will provide the necessary toolchain to handle data at pre-exa-scale and exa-scale, for single simulations, and ensembles Lead: Bryan Lawrence, UREAD; Julian Kunkel, UREAD

WP5 will enhance the tools to analyse and visualise these data Sandro Fiore, CMCC; Niklas Röber, DKRZ











WP6 will link ESiWACE2 to the weather and climate community it serves on the one hand and to the European HPC ecosystem on the other hand

Lead: Sylvie Joussaume, CNRS-IPSL; Sophie Valcke, CERFACS

- Community engagement •
 - HPC Workshops
 - HPC task force
 - Interface to PRACE



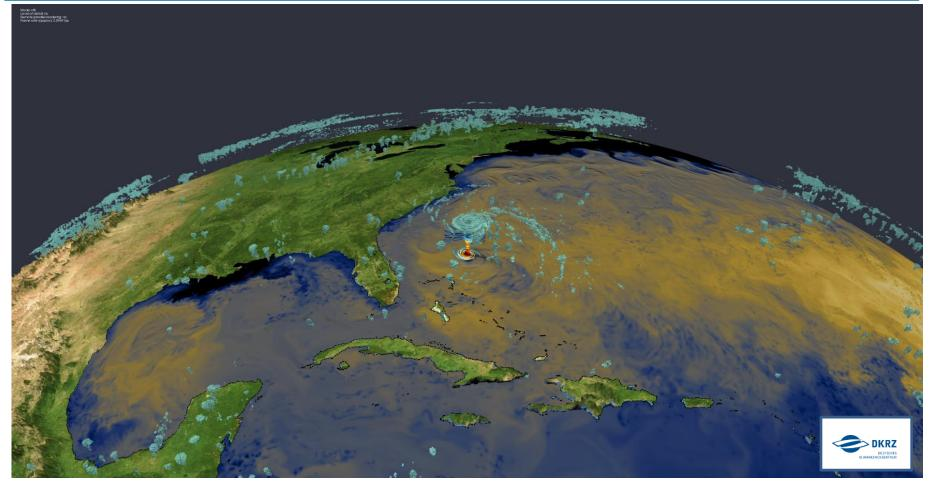
- Training and Schools
 - IO and HPC awareness
 - DSL
 - C++ for HPC

- OASIS3-MCT
- High performance Data Analytics
- Docker
- Summer school in HPC for weather and climate























ENDE

