

ECMWF and Copernicus outputs in support of multi-hazard Early Warning Systems in Member and Co-Operating States

David Richardson Head of Evaluation Section, Forecast Department, ECMWF

david.richardson@ecmwf.int

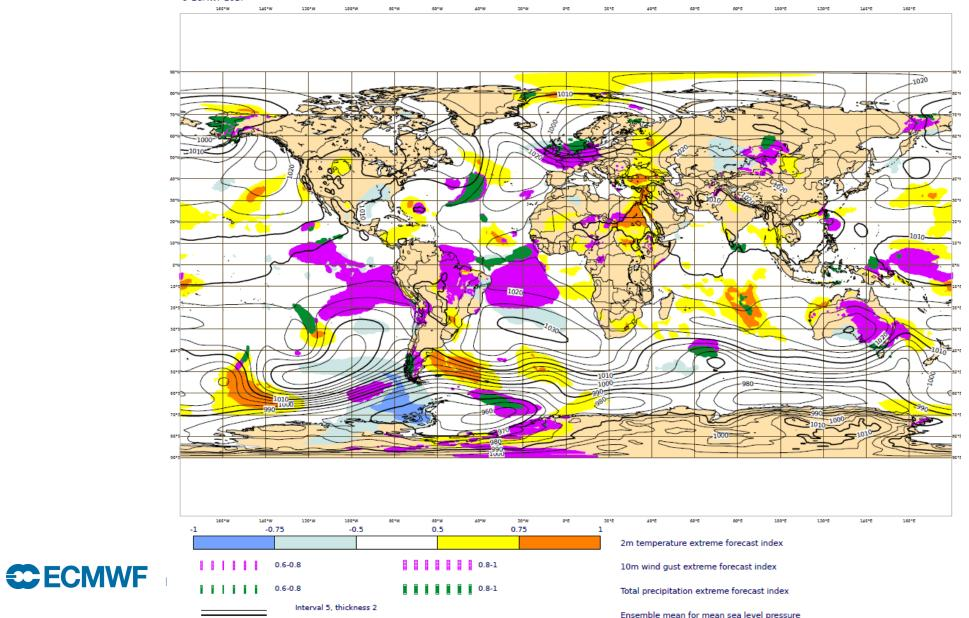


Outline

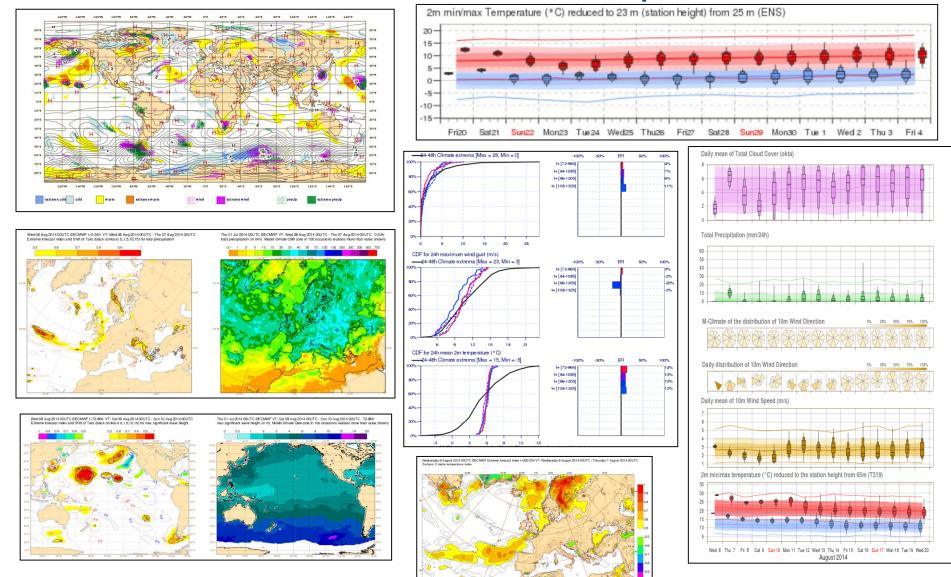
- What is available from ECMWF and Copernicus for MHEWS
- EFI, SOT, reforecast (model climate)
- Cyclone products (tracks, intensity)
- Large-scale flow, regime-based outputs
- Direct model output parameters
 - Precip type, Precip rate, lightning, ...
 - Ocean waves, sea ice
- Copernicus products: floods, fire, air quality; reanalysis

Global EFI map – highlights potential anomalous weather

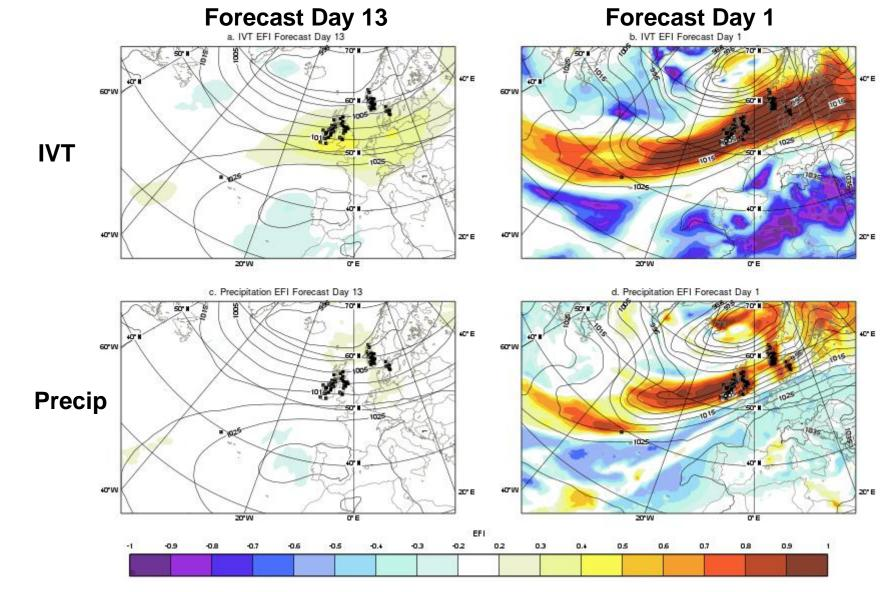
Multi-parameter EFI (24-h up to valid time) - Friday 8 Sep 2017, 00 UTC VT Thursday 14 Sep 2017, 00 UTC Step 144 © ECMWF 2017



Some EFI and model climate-related products

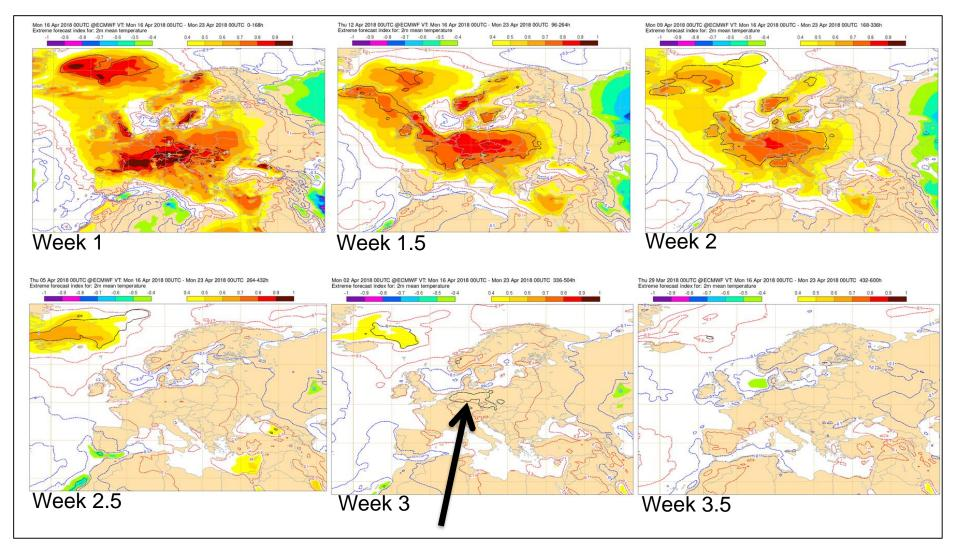


Atmospheric river EFI



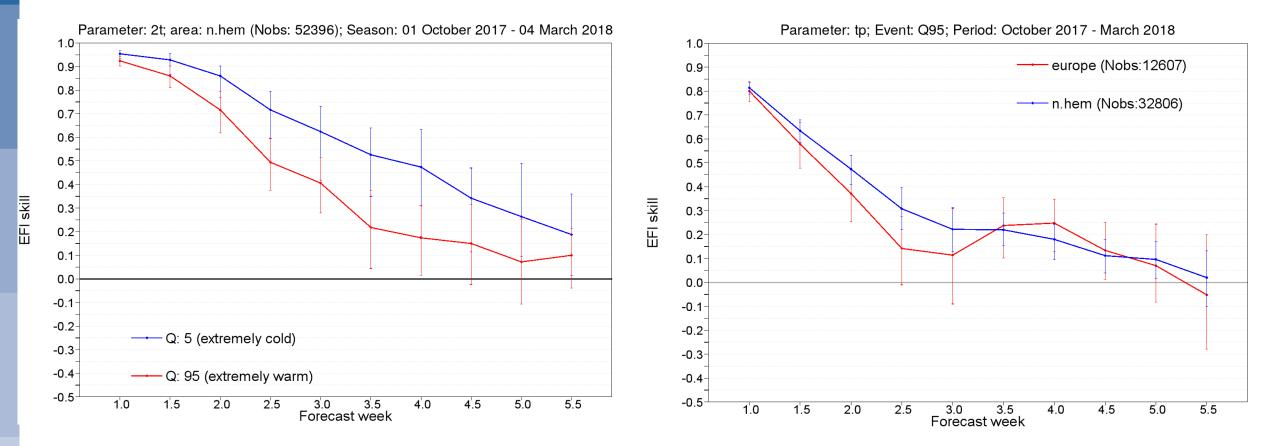
EUROPEAN CENTRE FOR MEDIUM-RANGE WEATHER FORECASTS

Extended-range EFI/SOT (under test)



2018 Spring Heatwave

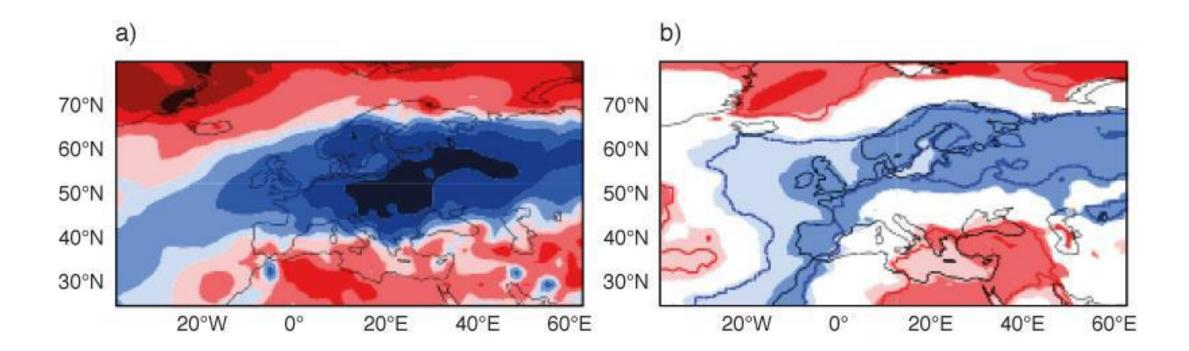
Extended-range EFI



Cold spell Europe Feb-Mar 2018

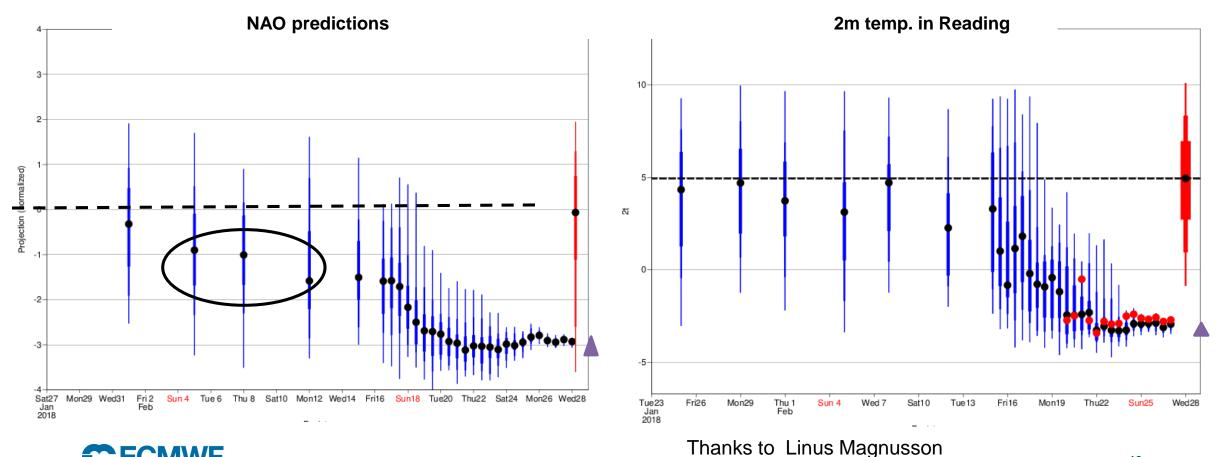
Weekly mean temperature anomalies for 26 February – 4 March showing the verifying analysis

 (a) and the corresponding ECMWF forecast for days 22-28 (b)



How far in advance could we predict this cold event?

Predictions initialized at different time and verifying the 3-days mean (27 Feb to 1 March)

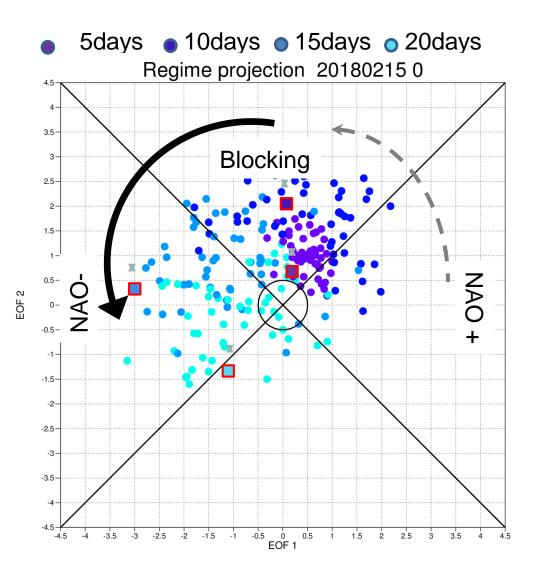


EUROPEAN CENTRE FOR MEDIUM-RANGE WEATHER FORECASTS

13

The ensemble evolution in the NAO-Blocking diagram

20170223 Forecast Regime projection ♦ +0 ● +24 ● +48 ● +72 ● +96 ● +120 ● +144 ● +168 ● +192 ● +216 ● +240 Blocking 3.5-2.5 -OAN NAO EOF 2 + -1.5 -2 -2.5--3--3.5--3.5 -2.5 -2 -1.5 -0.5 0.5 1.5 2.5 о EOF 2

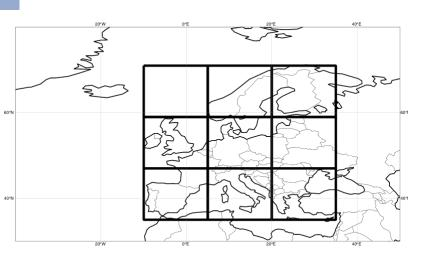


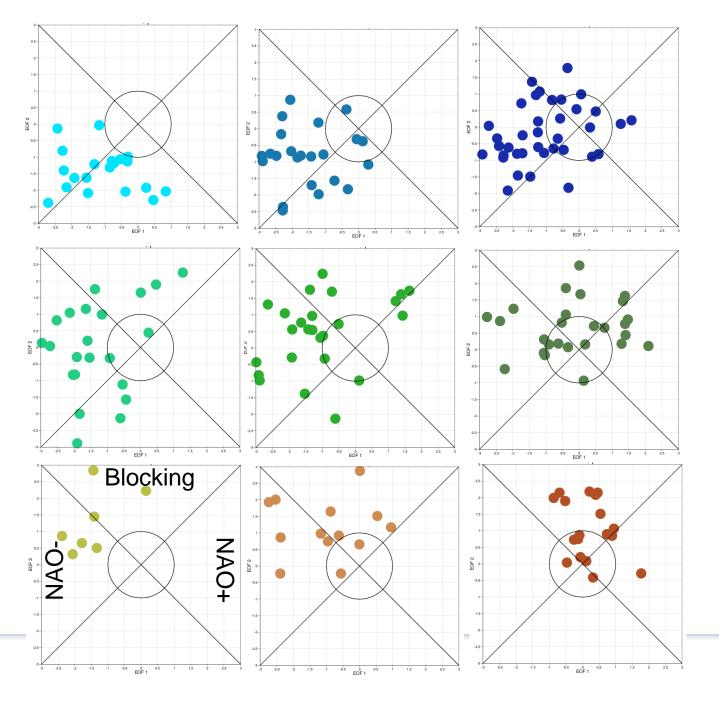


Distribution of severe winter (NDJF) events in era-interim (1980-2015)

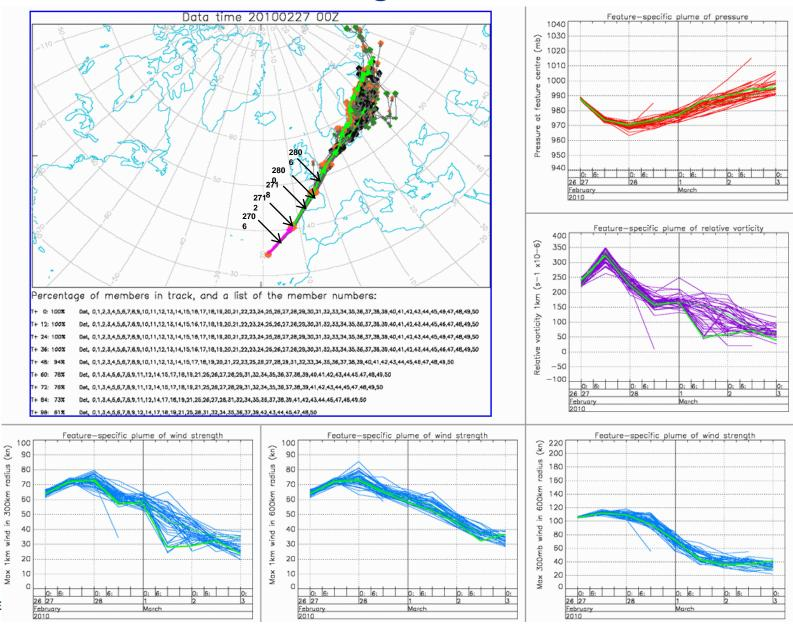
When for 60% grid points in each box the daily $2mt < 10^{th}$ quantile of daily climate

for at least 4 consecutive days





Extra-tropical cyclonic feature tracking

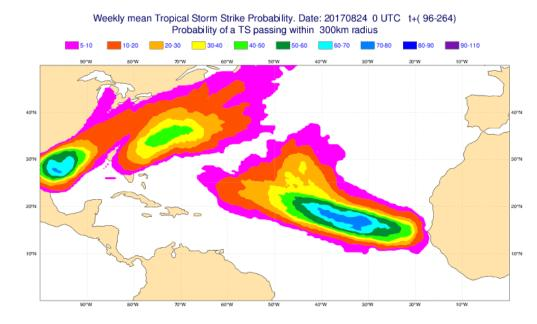




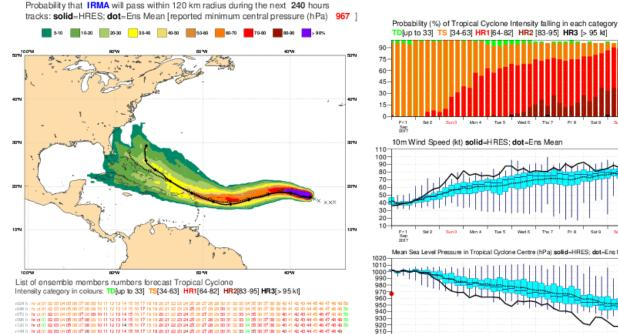
Tropical cyclones

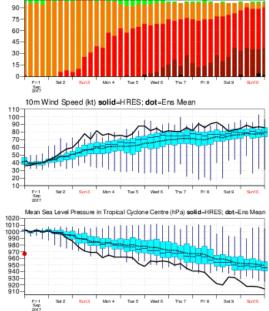
Tracks of TCs present at start of forecast (HRES, control, ENS)

Probability for TCs to form during the forecast (genesis)









Hurricane Irma

Date 20170901 00 UTC @ECMWF

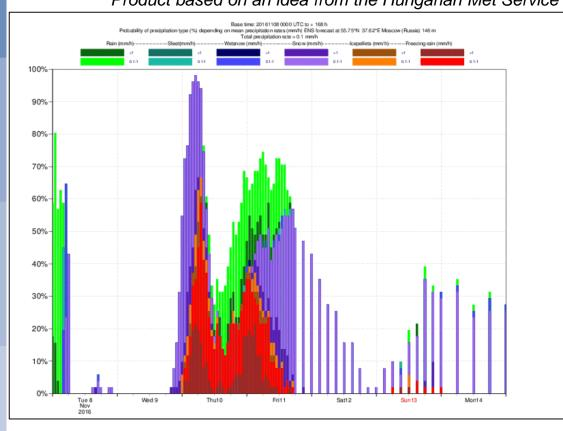
Formed 31 August 2017

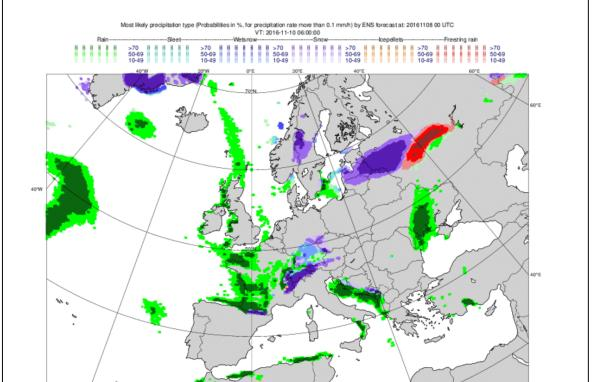
06 07 08 09 10 11 12 13 14 15 16 17 18 19 20 21 22 23 24 25 26 27 28 29 30 31

Precipitation type

What is the most probable precipitation type ?

- Precipitation diagnosed if: Instantaneous total rate > 0.1mm/hr
- On map show blank if Prob(dry) > 50%. Otherwise show most probable type.





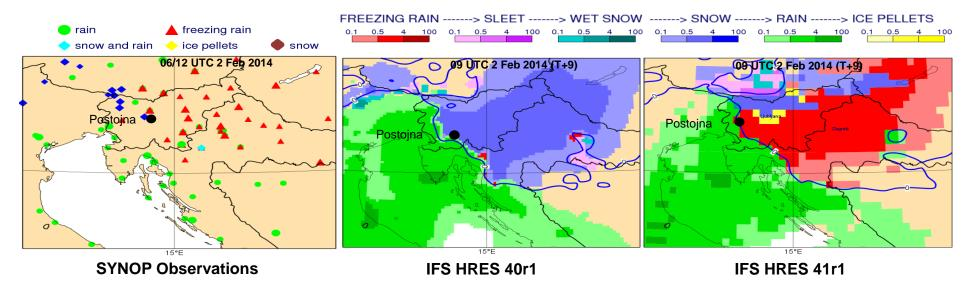
Product based on an idea from the Hungarian Met Service



Freezing Rain – Major Hazard - Not really forecast by ECMWF before 2015

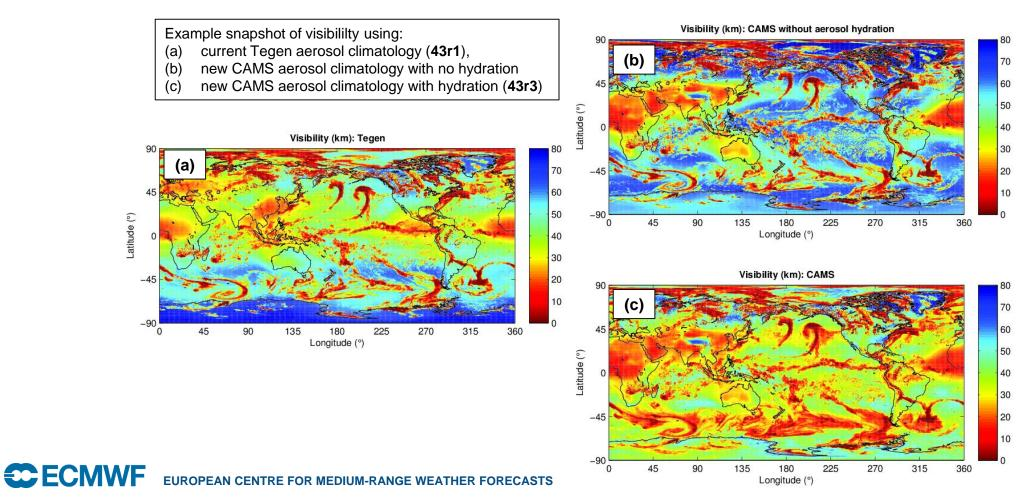
- Case Study: Slovenia/Croatia 02 Feb 2014
- Freezing rain caused severe disruption and damage, tranports/power/forests...
- IFS physics at the time (40r1) not able to predict
- New physics in 41r1 (operational from May 2015) enabled prediction of freezing rain
- Evaluation in HRES/ENS showed potential for useful forecasts
- Article in ECMWF Newsletter Autumn 2014





Visibility – revised July 2017 (43r3)

- New aerosol seasonally varying climatology based on CAMS aerosol re-analysis including dependence on relative humidity in 43r3
- Visibility clear sky calculation uses the new aerosol and will vary with relative humidity



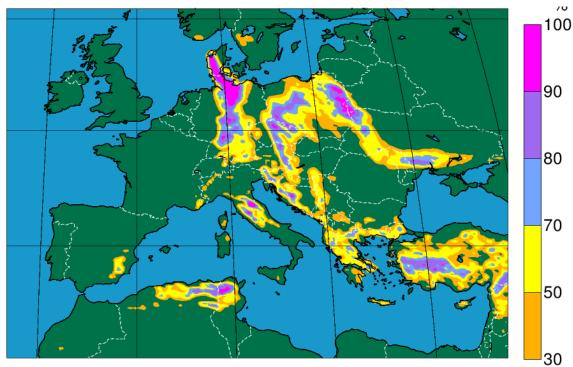
New lightning parameters (June 2018)

- Four lightning density parameters introduced with IFS cycle 45r1:
 - Instantaneous total lightning flash density (litoti)
 - Averaged total lightning flash density in the last hour (litota1)
 - Averaged total lightning flash density in the last 3 hours (litota3)
 - Averaged total lightning flash density in the last 6 hours (litota6)
- "Total" cloud-to-ground and intra-cloud flashes
- Parametrization in IFS convective hydrometeor amounts, (CAPE) and convective cloud base height
- Instantaneous flash density during one model time step of the model (so prone to larger errors)

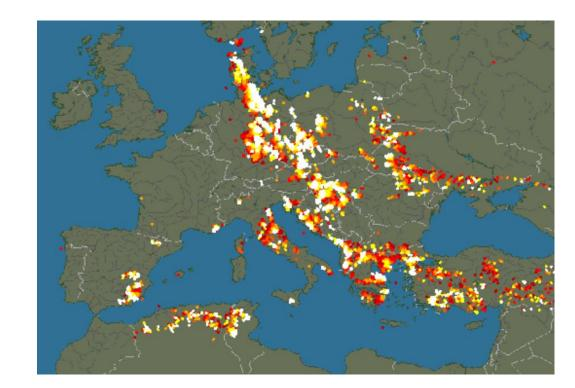
Number 155 – Spi	ring 2018		
Europäisches Zentrum für	um-Range Weather Forecasts mittelfristige Wettervorhersage prévisions météorologiques à moye		
Lightning predicti			
Improved use of in	situ data		
New radiation sche	ime Sta		
Coupled satellite-	era reanalysis		

New lightning parameters (June 2018)

Ensemble forecast from 45r1 esuite Prob(flash density) > 0.1 fl/100km2/h 10 May 2018 00 UTC, range: 12-15 hours

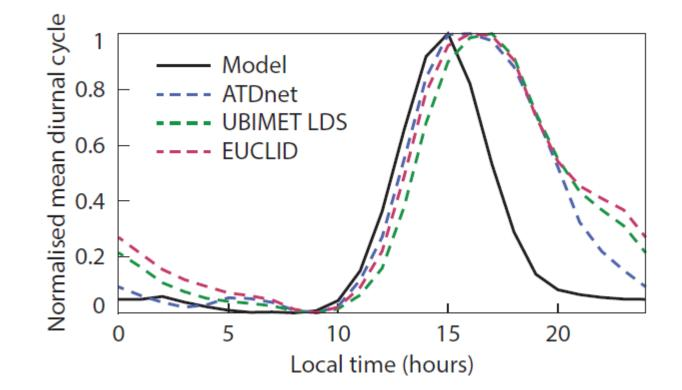


Observed lightning strikes (Blitzortung.org) 10 May 2018 12 to 15 UTC



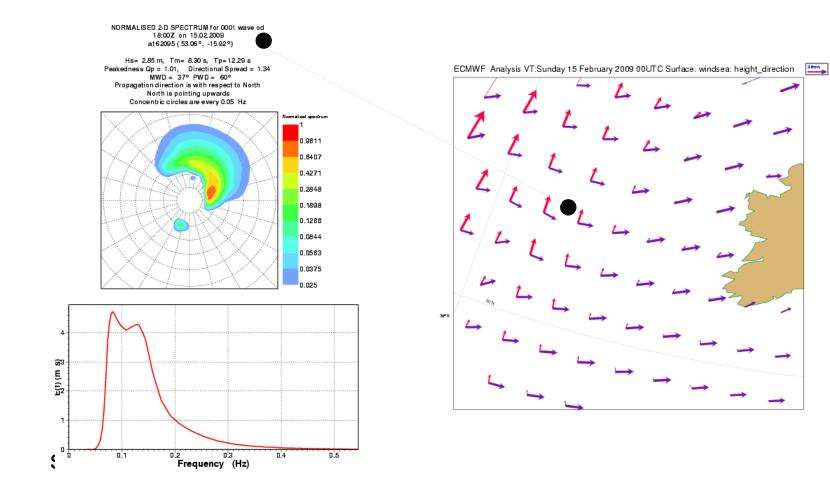
New lightning parameters (June 2018)

Mean diurnal cycle of lightning activity (normalised between 0 and 1) from IFS shortrange forecasts at 18 km resolution and from three European ground-based networks of lightning sensors (ATDnet, EUCLID and UBIMET LDS) over the summer of 2015.



Ocean Wave Products

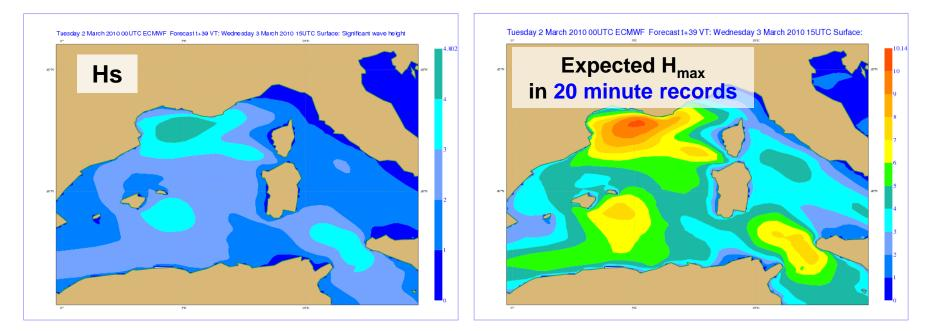
Windsea and swell: cross sea





Wave Model Products: Extreme Waves

We have a parameter to estimate the height of the highest individual wave (H_{max}) one can expect. Its value can be derived from the 2d wave spectrum:

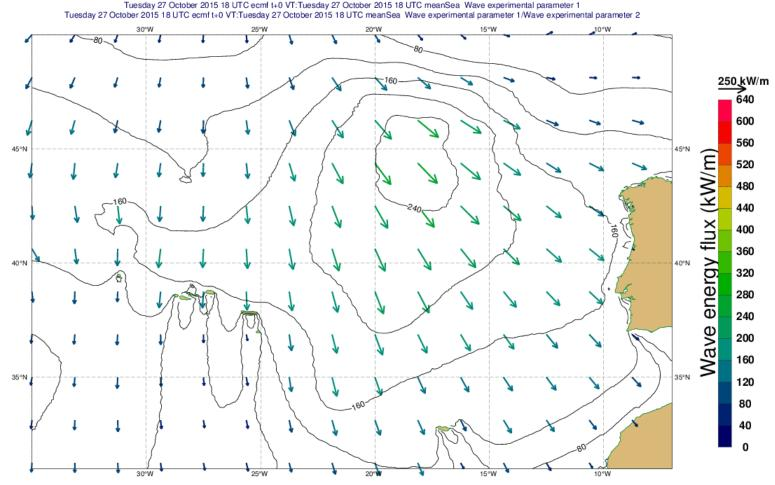


March 3, 2010, 15UTC Forecasts fields from Friday 2 March, 2010, 0 UTC

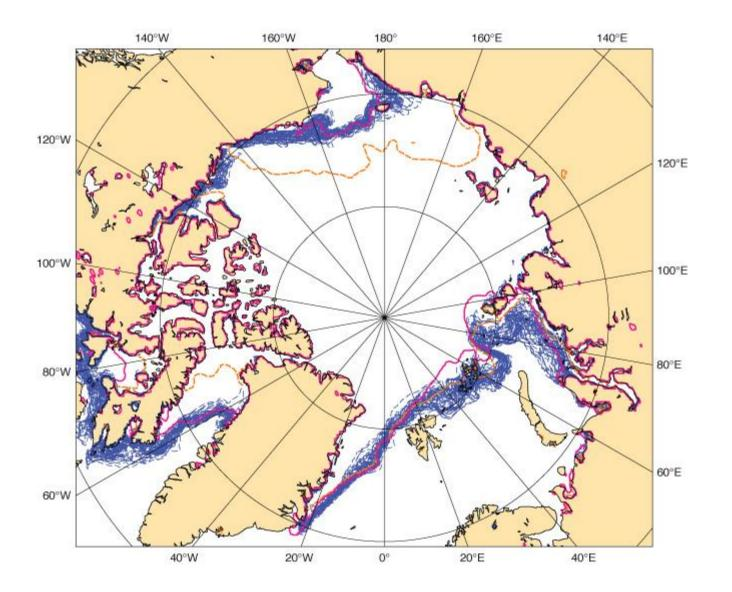


New ocean wave outputs (November 2016)

 The magnitude and direction of the wave energy flux that is responsible for the impact of the waves on coastlines and offshore structures



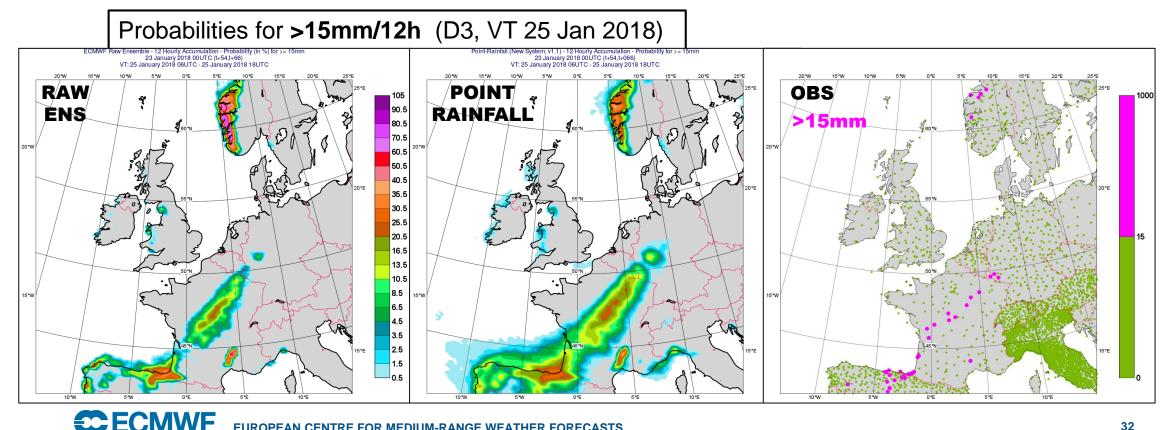
Sea ice





Point Rainfall ("ecPoint") – new Experimental Global Product

- Post-processed fields delivering probabilities for rainfall at points and not for "gridbox averages"
- Situation-dependent adjustment of probabilities



EUROPEAN CENTRE FOR MEDIUM-RANGE WEATHER FORECASTS

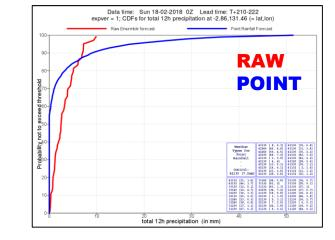
Point Rainfall - Benefits for Users

- Consistently better probabilistic forecasts of rainfall for individual sites
 - With larger spread than the raw ENS, which is under-dispersed (for sites)
- Bias correction of the PDF mean appropriate to the meteorological / geographical situation
 - Range of ~ x0.35 to x2.5
 - Could improve hydrological forecast inputs
- The probability distribution has a longer "wet tail" in most situations
 - Extremes predicted in convective situations can be much higher (very low probability) flash flood applications
 - Extremes verifiy much better than for the raw ENS (e.g. for 50mm/12h D5 as good as D1 in Raw)
- Much more reliable forecasts of zero rainfall again notably in convective situations

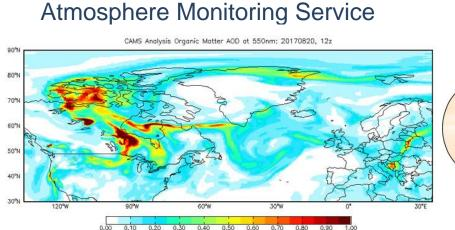
Point Rainfall - Status

• Will become an "Experimental product" in ecCharts during the summer – feedback welcome! Not yet in catalogue.

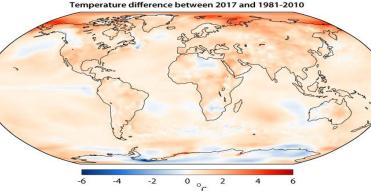
• Co-operation agreements reached with various NMHSs around the world to test this product out – (Ecuador, Canada, Hungary, Costa Rica,...). Regional point rainfall forecast grib files being provided via ftp in real time, in exchange for feedback reports (and also extra observations - precipitation totals, discharge - for non-European countries).



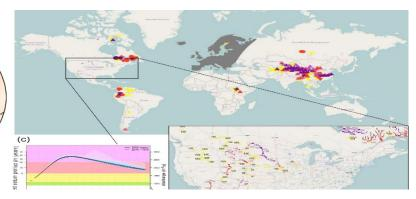
Working with the EU: Environmental information



Climate Change Service



Emergency management Service Flood and Fire forecasting



CAMS analysis organic matter AOD (fire emissions)

Reanalysis monitoring changes in global surface air temperature

Main GloFAS interface

Copernicus Emergency Management Service

• EC Copernicus Emergency Service set-up to "*Provides information for emergency response in relation to different types of disasters as well as prevention, preparedness, response and recovery activities.*"

- ECMWF computational centre for Flood and Fire hazard of Early Warning service components
- EFAS, European domain operational since in 2012, pre-operational since 2003
- GloFAS, Global domain operational from March 2018, pre-operational since 2011

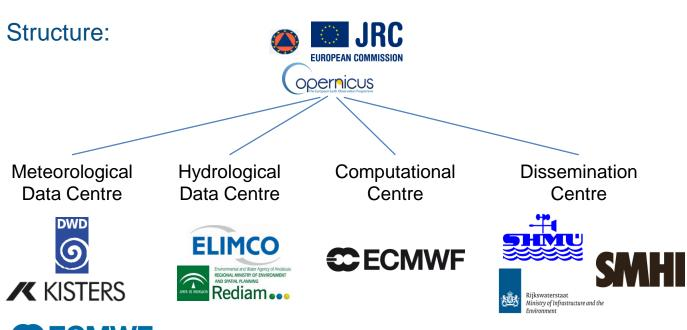
• EFFIS 2018

RISK AND RECOVERY MAPPING On demand Tailored to user needs RESILIENCE Weeks-months RAPID MAPPING On demand **REFERENCE MAPS** Standardised PRE-DISASTER SITUATION MAPS Hours-days **REFERENCE MAPS** POST-DISASTER SITUATION MAPS EMERGENCY RESPONSE REFERENCE MAPS DELINEATION MAPS VALIDATION **GRADING MAPS** PREPAREDNESS VALIDATION **EARLY WARNING** • Floods: EFAS Forest Fires: EFFIS CONTINOUS ALERTS



EFAS EFAS: European Flood Awareness System

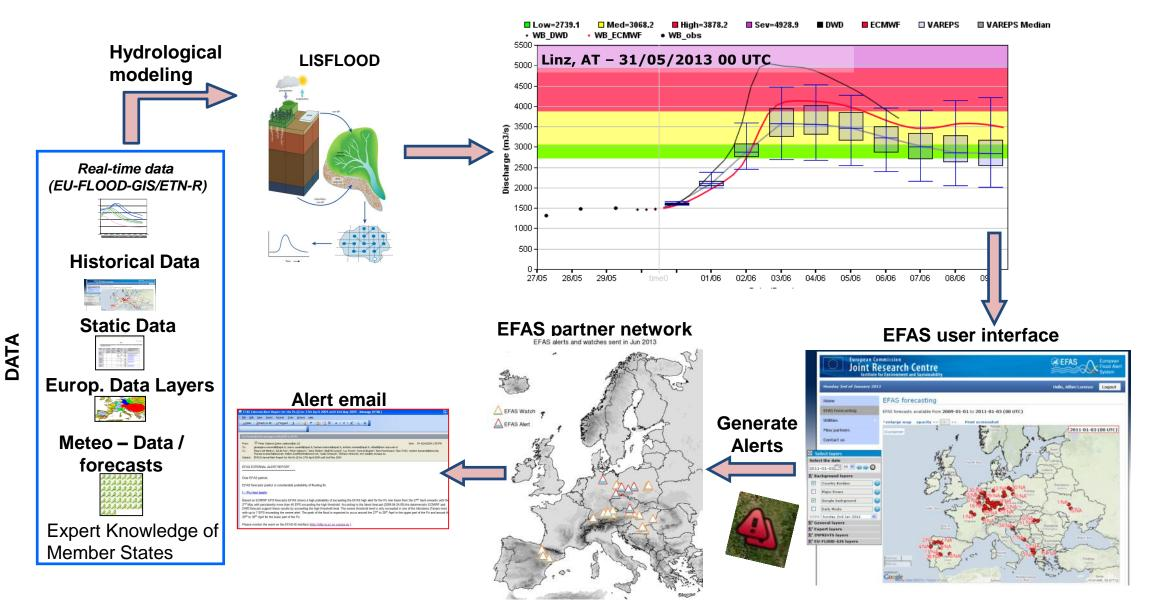
- Early probabilistic flood warnings across Europe
- Operational since October 2012, developed since 2003
- Transboundary
- 50 partners who provide:
 - **Observations** •
 - Feedback on warning performance •



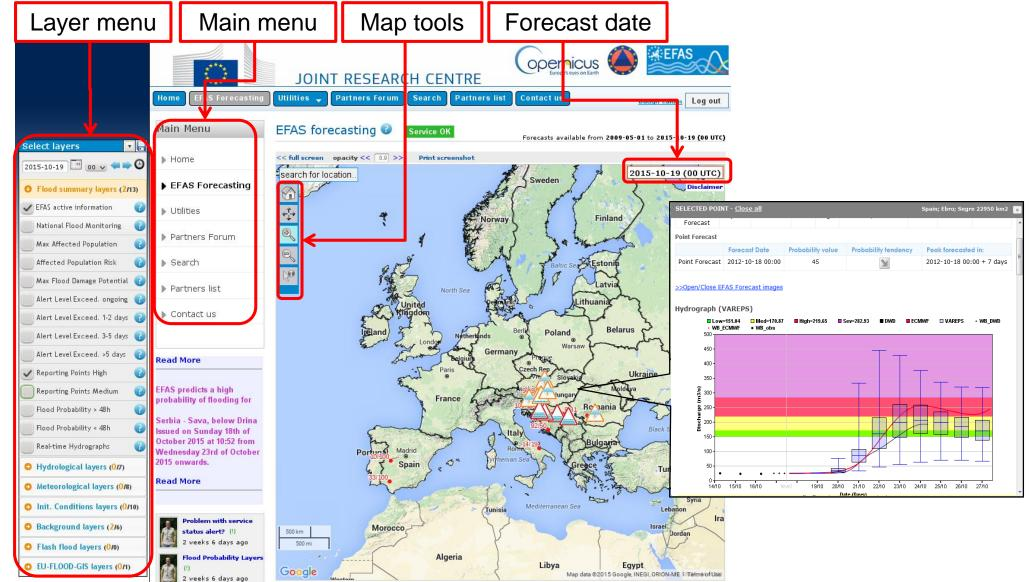
ernicus European Flood Awareness System **EFAS** European Flood Awareness System 30 36



Operational EFAS System



EFAS Web Interface





GIoFAS: Global Flood Awareness System

- Pre-operational since 2011
 - Producing medium range probabilistic flood forecasts
- Provides:
 - Global overviews of upcoming flood events in large river basins
 - Early warnings and info on upstream river conditions to downstream countries
- GloFAS has >1000 registered users from:
 - Public authorities
 - NGOs
 - Private sector
 - Academic/training/research institutions









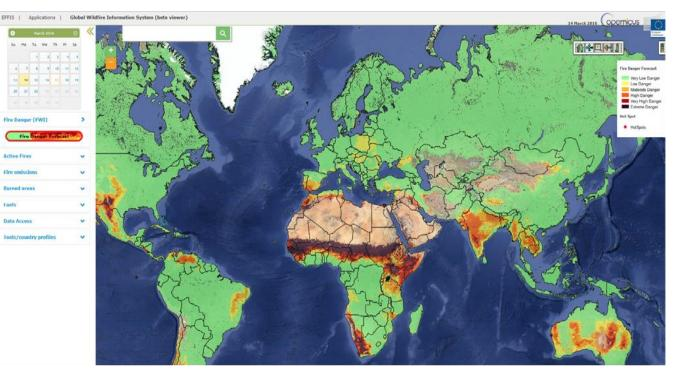




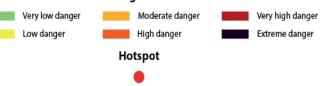
Fire forecast @ECMWF

The European Forest Fire Information System (EFFIS) is one of the products in support of natural disaster management provided by the Copernicus Emergency Management Service

The EFFIS platform is being expanded into the Global Wildfire Information System (GWIS) which aims at the creation of an integrated system that provides access to all fire related available information on a global scale.

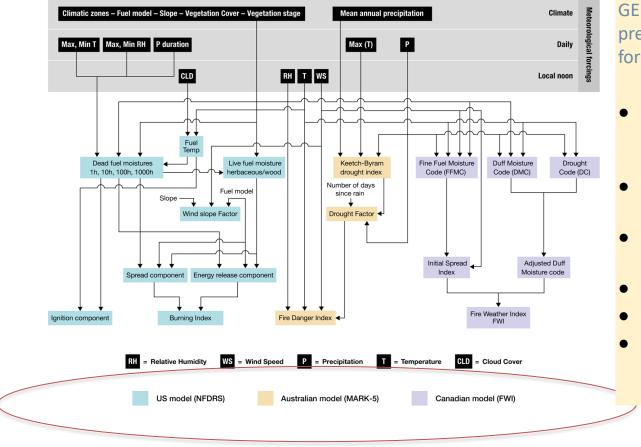


Fire danger forecast





The Global ECMWF Fire Forecast system



GEFF is a multi-model ensemble prediction system for fire danger forecast:

- 3 fire rating models: NFDRS (US),MARK-5 (Australia), FWI (Canada)
- 51 ensemble members at 18 km resolution
- 1 high resolution run at 9km resolution
- 10 days lead time
- Daily updates
- Uses the most recent ECMWF model cycle

GEFF – Reanalysis from ERA-Interim 1980-2017

GEFF – Extended rage [46 days]

Di Giuseppe, Francesca, et al. "The potential predictability of fire danger provided by numerical weather prediction." Journal of Applied Meteorology and Climatology 55.11 (2016): 2469-2491.

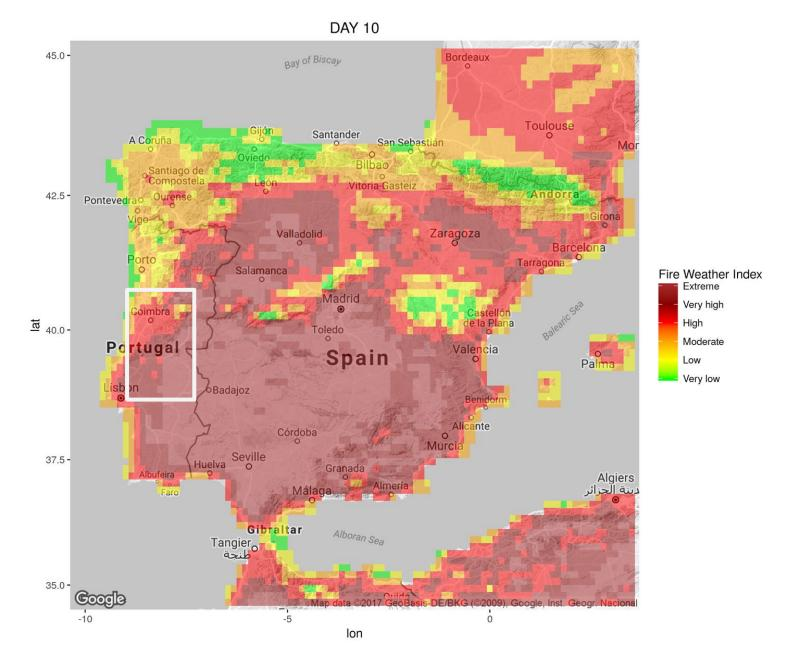


Fire Danger Forecast @ECMWF: Coimbra - Portugal (17-18 June 2017)

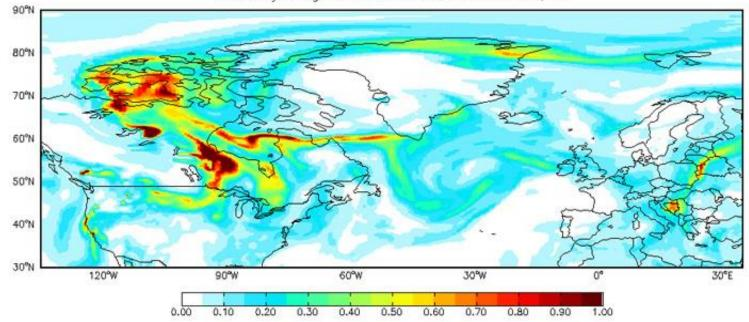
A catastrophic forest fire in Portugal has claimed at least 62 lives. Most casualties in the Pedrógão Grande area, 50 km (30 miles) south-east of Coimbra

The fire is believed to have started ignited by a dry thunderstorm and has spread very quickly due to the heatwave which had affected the region with temperatures of more than 40C (104F)

ECMWF forecast had a clear signal for extreme (less the 2% of occurrence) fire danger conditions already <u>10 days before the event</u>



ECMWF working with the EU to forecast fires Operating the Copernicus Atmosphere Monitoring Service



CAMS Analysis Organic Matter AOD at 550nm: 20170820, 12z



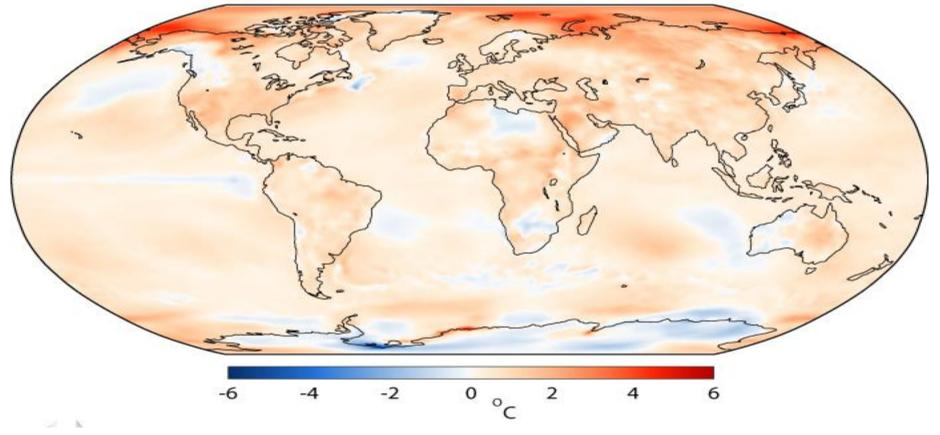






ECMWF working with the EU to monitor climate change Operating the Copernicus Climate Change Service

Temperature difference between 2017 and 1981-2010











What is new in ERA5?

	ERA-Interim	ERA5	
Period	1979 – present	Initially 1979 – present, later addition 1950-1978	
Streams	1979-1989, 1989-present	Parallel streams, one/two per decade	
Assimilation system	2006, 4D-Var	2016 ECMWF model cycle (41r2), 4D-Var	
<i>Model input</i> (radiation and surface)	As in operations, (inconsistent sea surface temperature)	<i>Appropriate for climate</i> , e.g., evolution greenhouse gases, volcanic eruptions, sea surface temperature and sea ice	
Spatial resolution	79 km globally 60 levels to 10 Pa	31 km globally 137 levels to 1 Pa	
Uncertainty estimate		Based on a 10-member 4D-Var ensemble at 62 km	
Land Component	79km	ERA5L, 9km (separate, forced by ERA5)	
Output frequency	6-hourly Analysis fields	Hourly (three-hourly for the ensemble), Extended list of parameters ~ 9 Peta Byte (1950 - timely updates)	
Extra Observations	Mostly ERA-40, GTS	Various reprocessed CDRs, latest instruments	
Variational Bias correction	Satellite radiances, radiosondes predetermined	Also ozone, aircraft, surface pressure, newly predetermined for radiosondes.	







European Commission

Summary

- Overview of ECMWF and Copernicus outputs relevant for MHEWS
- EFI, SOT, reforecast (model climate)
- Cyclone products (tracks, intensity)
- Large-scale flow, regime-based outputs
- Increasing range of model output parameters in response to use requests
 - Lightning
 - Precip type, Precip rate
 - Waves, sea ice,
- Copernicus products: floods, fire, air quality; reanalysis

