

# Products, weather and sea state forecasts provided by the CPTEC / INPE for 2016 Olympics

# José Antonio Aravéquia CPTEC/INPE

Waldênio Almeida, Silvio Nilo, Valdir Innocentini, Mariana Pallotta, Eder Vendrasco, Jonas Carvalho, André Marquez

15<sup>th</sup> Workshop on Meteorological Operational Systems ECMWF, Reading-UK



### **Topics**

- Web site "http://esportes.cptec.inpe.br"
- Data Assimilation (on going development)
- Numerical Weather Forecast
- Sea State Forecast
- Forecast Service
- Concluding Remarks



### **Sports Web Site**

<u>http://esportes.cptec.inpe.br</u> (prototype)

**CPTEC/INPE** 

Dados observados

Figuras dos modelos -

Boias FURG -

Meteogramas

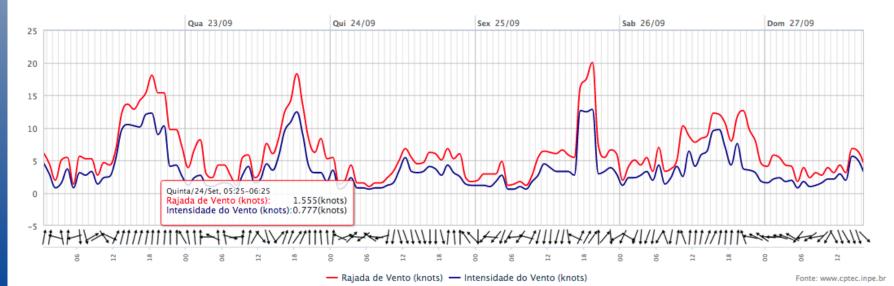
### Boia SiMCosta RJ 1 - instalada na entrada da Baía da Guanabara

#### Aviso importante

Informamos, que a bóia RJ01 parou de enviar dados desde 04/09, pois ela sofreu um choque e teve seus sensores danificados, não ha previsão de quando ela estará novamente em operação.

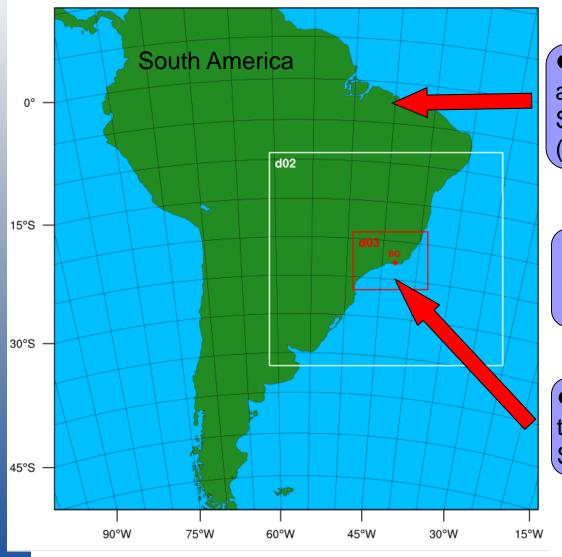
Pressão Atmosférica (mb) | Temperatura do Ar (C) | URL do Ar média (%) | Intensidade da Corrente (m/s) | Direção da Corrente (graus) | Temperatura da Àgua (C) |
Rajada de Vento (knots), Intensidade do Vento (knots) e Direção do vento (graus) | Altura da Onda (m) | Altura Máxima da Onda (m) | Período de Pico(s) | Direção Média da Onda (graus) | Espalhamento Médio (graus)

#### Rajada de Vento (knots), Intensidade do Vento (knots) e Direção do vento (graus)





### Data Assimilation and Weather Forecast



●Conventional and satelite data assimilation using the Gridpoint Statistical Interpolation System (GSI) on domain d01 (9km).

- ●Domain d01 provides Initial and Boundary conditions to d02 (3km) and d03 (1km).
- Radar Data Assimilation using the WRF Data Assimilation System (WRFDA).

BG = Baía de Guanabara Guanabara Bay



### Radar Data Assimilation and Weather Forecast



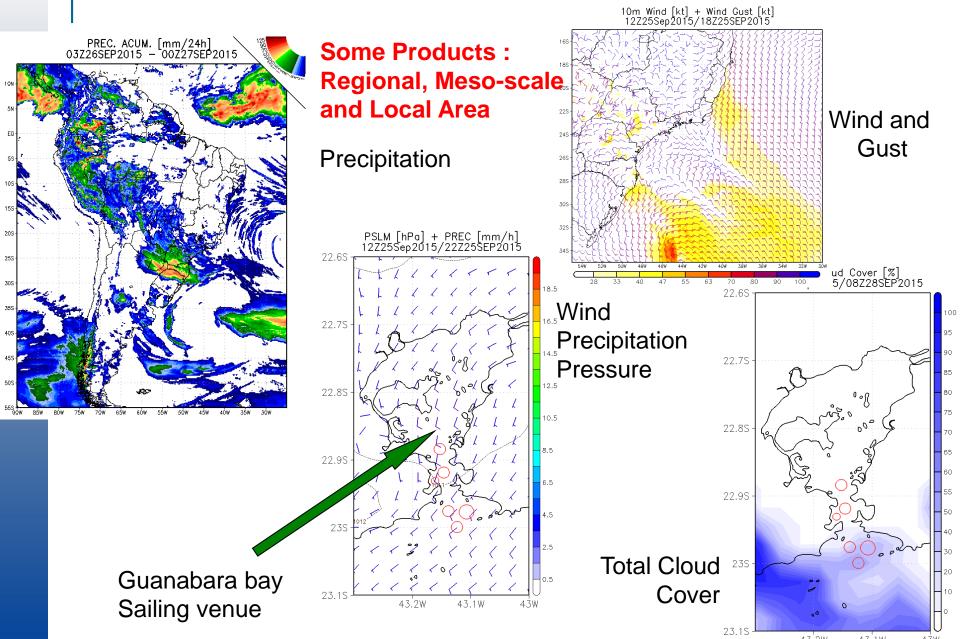
- S-band Doppler Radar
- Observations:
  - Refletictivity
  - Radial Velocity
- Cycle:
- •Radar data assimilation will cycle hourly and restart each 6 hour using initial condition from domain d02 (from regional cycle)

Pico do Couto Radar (Rio de Janeiro)

São Roque Radar (São Paulo)



### Radar Data Assimilation and Weather Forecast





### Sea State Forecast

### Hydrodynamics Delft3D numerical model

Delft3D is a development of Deltares, a fully integrated modeling framework for a multi-disciplinary approach and 3D computations for coastal, river, lake and estuarine areas.

It can carry out numerical modeling of flows, sediment transport, waves, water quality, morphological developments and ecology.

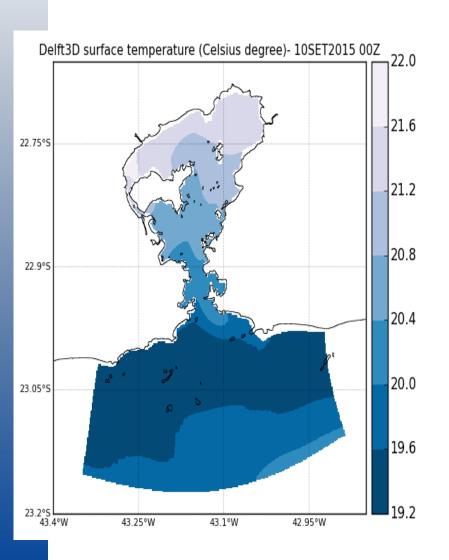
The Delft3D framework is composed of several modules, grouped around a mutual interface, while being capable to interact each one with another.

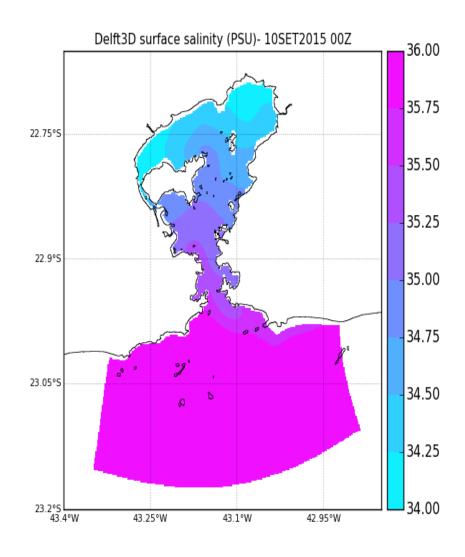
(Font: Delft3d: Functional Specification, 2014)

At CPTEC/INPE, SWAN, Delft3D-FLOW and Delft3d-WAVE modules are being implemented for Guanabara Bay.



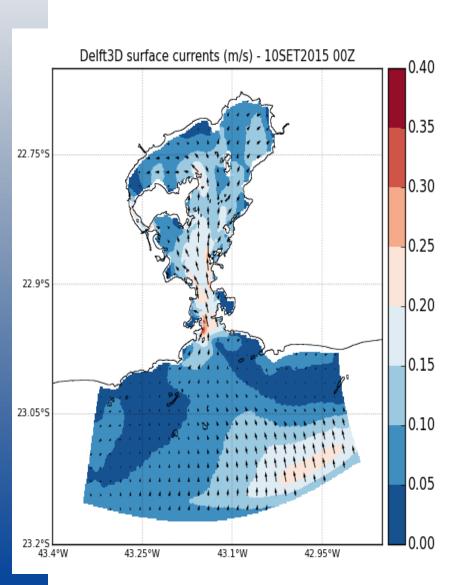
# Surface temperature and Salinity Delft3D - Guanabara Bay

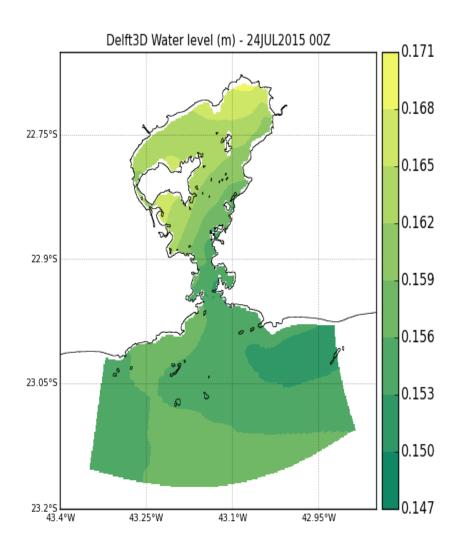




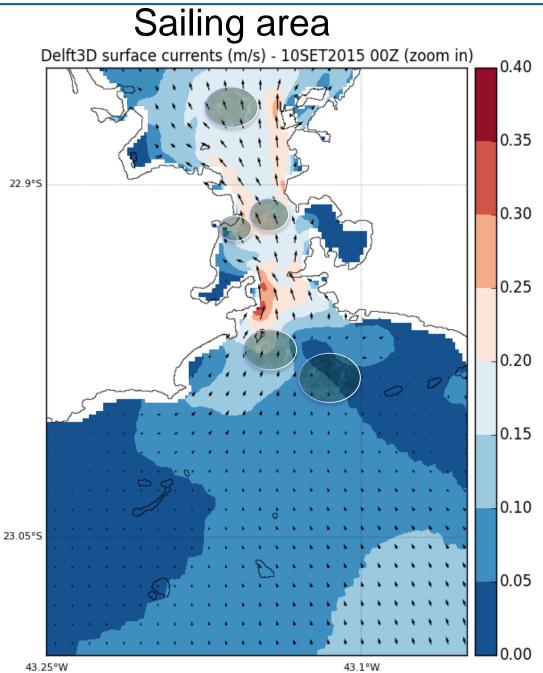


# Surface currents and Water level Delft3D - Guanabara Bay



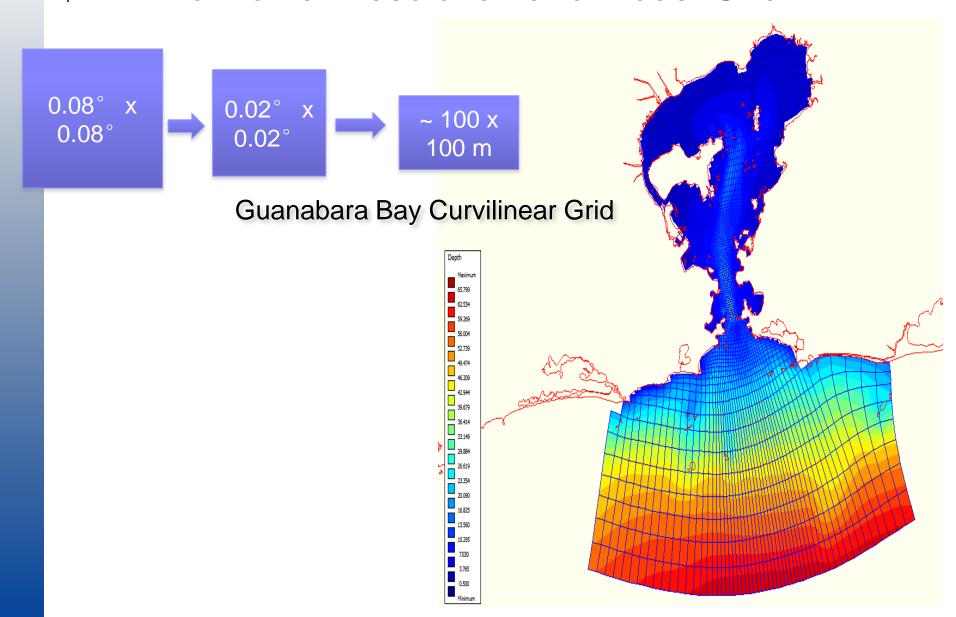






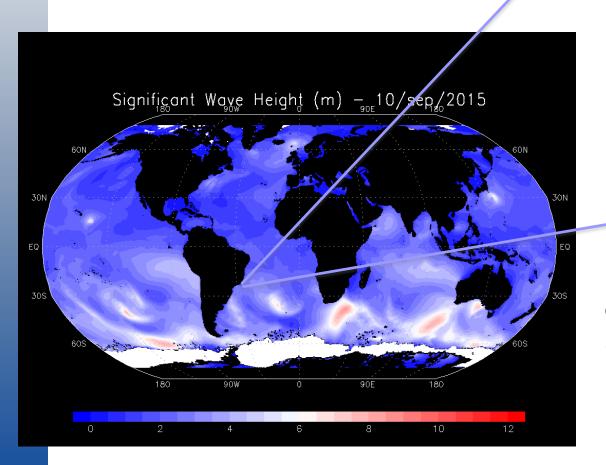


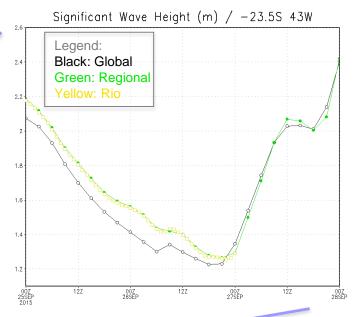
### Horizontal Resolution and Model Grid





### Wave Watch 3 v4.18 model





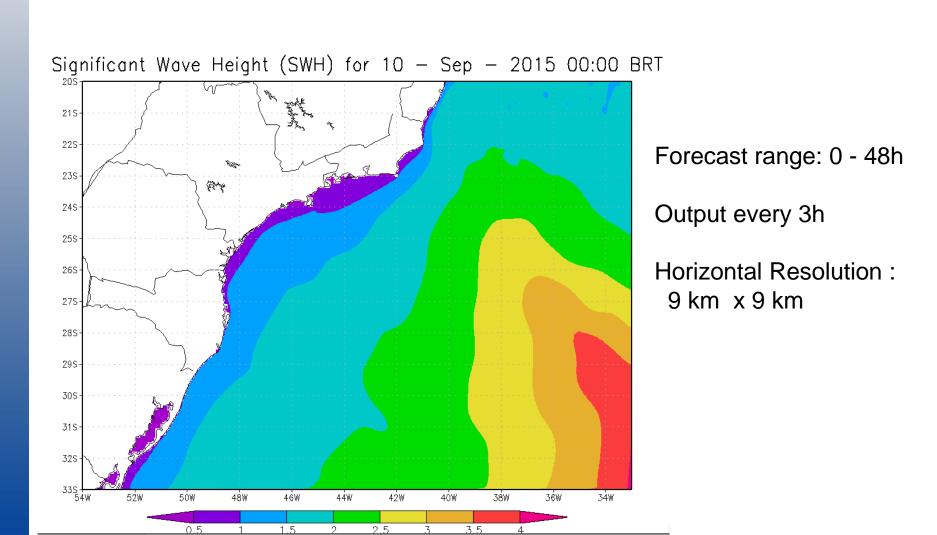
Forecast up to 72h

Output each 3h

Space resolution: 0.5° x 0.5°

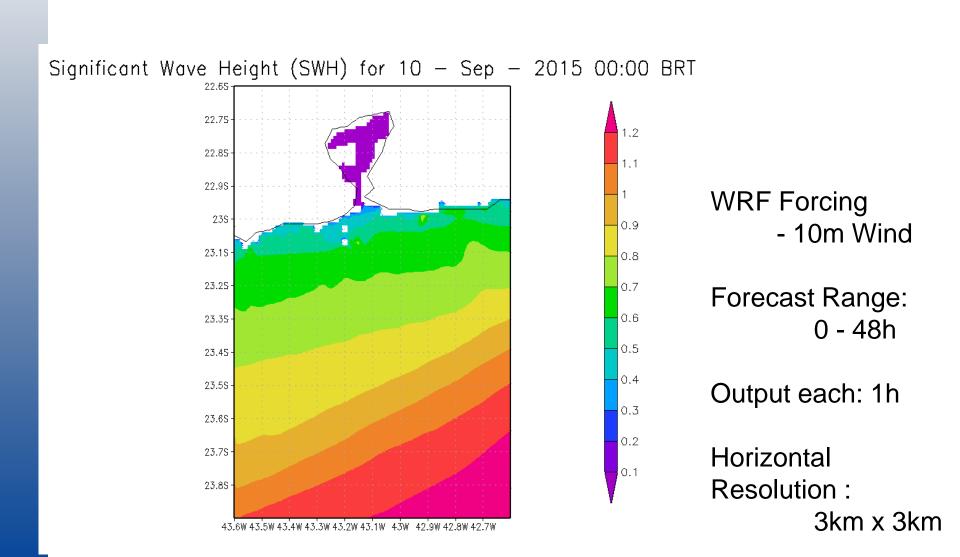


### Wave Watch 3 v4.18 Regional Domain – Brasil S-SE



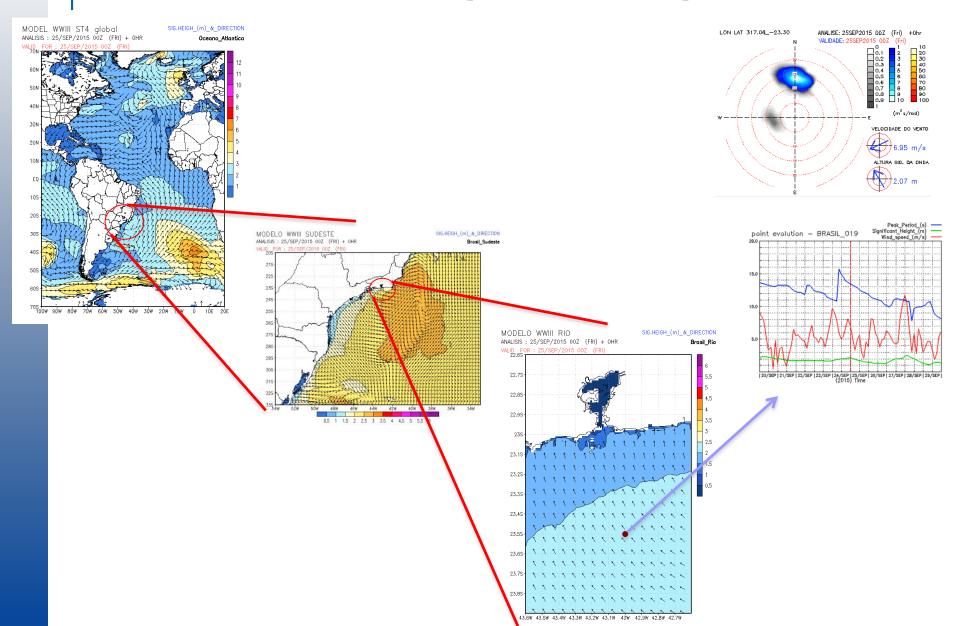


### Wave Watch 3 v4.18 Local Domain – Rio de Janeiro City Coast





## Wave forecast operational products





### **The Forecast Service**

- CPTEC's forecasters team is participating of "On Site" office for Weather and Sea Forecasts with focus on the management of the games
- 3 briefings per day will be delivered:
  - □ Two for the Organizing Commission: 9AM local time with today and next day forecast; and 6PM local time with next two days forecast;
  - One open section forecast (technical coaches and sailors):
     10AM local time;
- Disclosure of forecast products on the Bulletin Board of the competition for public consultation;



### **Bulletin Board**

### Weather Forecast for Guanabara Bay Friday, August 21, 2015

Aquece Rio

All times are local (L)

7 (ii tillies die loodi (E)									
	0800 - 1100L	1100 – 1400L	1400 – 1800L						
WEATHER	Partly Cloudy occasionally Cloudy	Partly Cloudy becoming Clear later	Partly Cloudy						
VISIBILITY	08/10 km	08/10 km	08/10 km						
AIR TEMP.	24°C – 25°C	26°C – 28°C	26°C - 22°C						
SURFACE	300°/270° becoming 250°/210° at 11h00 <b>03/06 kts</b> inside	230°/180° <b>05/10 kts</b> inside	230°/180° becoming 180°/160° <b>05/10 kts</b> inside						
WIND	260°/240° <b>03/08 kts</b> outside	230°/180° <b>03/07 kts</b> outside	230°/180° 03/07 kts becoming 170°/135° 05/10 kts at 16h00 outside						
WAVES	225°/180° 0.4/0.9 m inside; 2.0/2.5 m outside.	225°/180° <b>0.7/1.2 m</b> inside; <b>2.2/2.8 m</b> outside.	200°/170° 0.7/1.2 m inside; 2.5/3.0 m outside						

WARNINGS/REMARKS: High surf along the day.



### **Bulletin Board – Hourly Condition Table**

#### Hourly Weather Forecast for Sailing - Niterói

Valid for Friday 18 September 2015

Issued on Friday 18 September 2015 at 8:39 (local time)

Time	0600	0700	0800	0900	1000	1100	1200	1300	1400	1500	1600	1700	1800	1900	2000	2100
Weather	0	0	0	0	0	0	0	0	0	0	0	0	0			
Mean wind direction 16 point Compass	NE	NE	NE	ESE	ESE	ESE	SE	SE	SE	SSE	SSE	SSE	SSW	SE	w	NNE
Mean wind direction Degrees True	34	35	41	106	98	108	123	131	134	138	143	143	181	121	252	18
Mean wind speed (m/s)	3	2	2	2	8	4	8	4	3	3	2	2	2	1	1	1
Mean wind speed (knot)	5,82	3,88	3,88	3,88	5,82	7,76	5,82	7,76	5,82	5,82	3,88	3,88	3,88	1,94	1,94	1,94
Maximum wind gust (m/s)	3	2	2	2	3	4	3	4	3	3	2	2	2	1	1	1
Maximum wind gust (knot)	5,82	3,88	3,88	3,88	5,82	7,76	5,82	7,76	5,82	5,82	3,88	3,88	3,88	1,94	1,94	1,94
Current Direction (degrees)	111	115	123	128	126	124	112	80	23	13	162	159	156	162	160	NO-DATA
Current Speed (knot)	0,24	0,24	0,25	0,29	0,27	0,2	0,13	0,05	0,03	0,01	0,03	0,05	0,07	0,09	0,11	NO-DATA
Sea Surface Temperature (°C)	19,7	19,7	19,7	19,8	19,8	19,8	19,8	19,8	19,7	19,7	19,7	19,6	19,6	19,6	19,6	NO-DATA
Wave Height (m)	0,65	0,65	0,65	0,65	0,65	0,65	0,65	0,65	0,66	0,66	0,67	0,69	0,7	0,73	0,75	NO-DATA
TPEAK (s)	12,41	12,49	12,64	12,95	13,12	13,14	13,13	13,08	12,99	12,82	12,56	12,4	12,28	12,2	12,13	NO-DATA
Wave Direction (degrees)	105,41	104,8	104,24	103,77	103,38	103,01	102,63	102,2	101,68	101,05	100,41	99,73	99,05	98,48	97,89	NO-DATA
Temperature (°C)	25	25	25	25	25	25	24	25	25	25	25	25	24	25	25	25
Humidity (%)	68	69	69	76	75	75	77	76	77	78	79	80	81	79	78	74



### **Concluding Remarks**

- The Olympic test events that happened in Rio de Janeiro August 2015 was an excellent opportunity to test the system
- However more work still need to be done
- ECMWF-MARS will be used to manage all the data on this system
- CPTEC plays an important role by providing customized meteorological products for major events in Brazil