

## Background (drivers & objectives)

## **Drivers:**

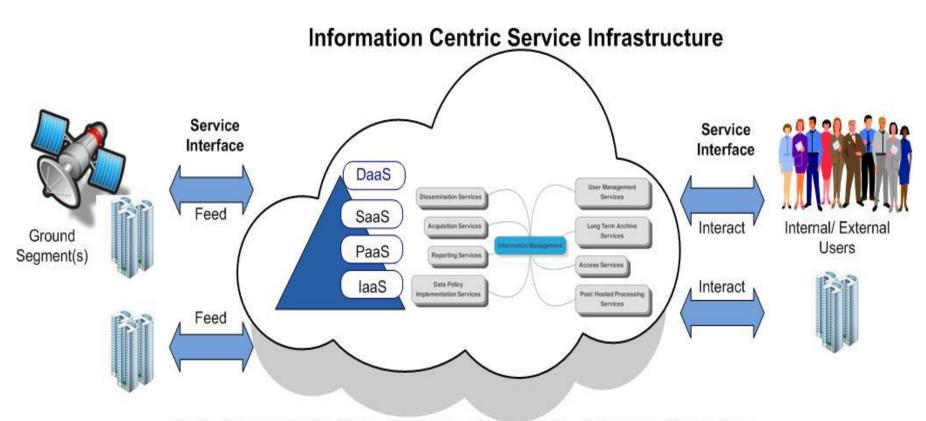
- Evolution of user needs and expectations
- Increase of data volumes
- Availability of "big data" technologies
- Flexibility to address changes
- Future-proof solutions

# Objectives:

- Establish a new Data Services Portfolio
- Service-oriented interfaces to users
- Using an interoperable, and generic IT infrastructure
- Based on well established standards
- Support "data to the users" as well as "users to the data" services



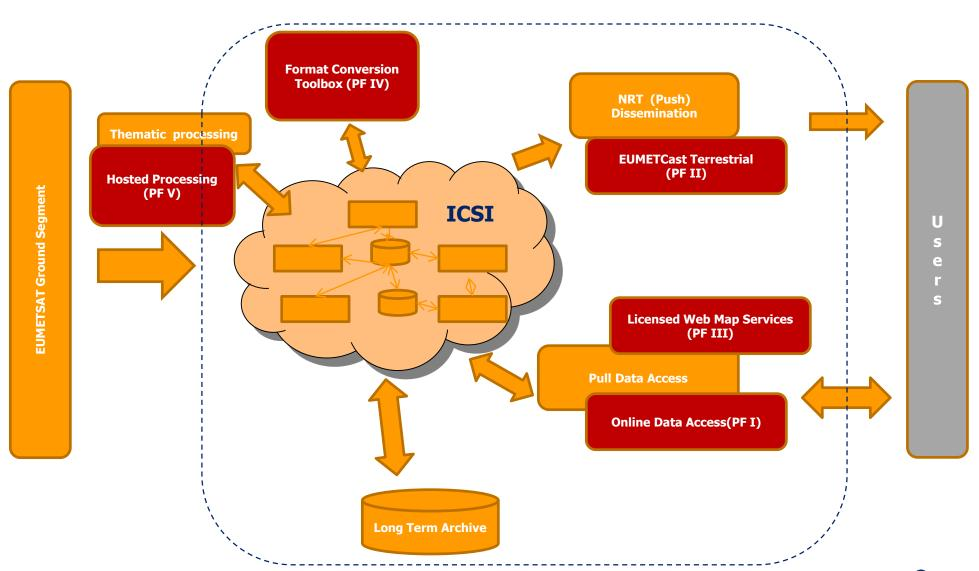
### Vision



DaaS – Data as a Service, SaaS – Software as a Service, Paas – Platform as a Service, laaS – Infrastructure as a Service



## How to get there ...



## **Pathfinder/ Projects**

PF-I: Online data access (OLDA)

PF-II: High volume data delivery via EUMETCast Terrestrial

PF-III: Licensed Web Map Services

PF-IV: Format conversion toolbox

PF-V: Hosted processing

PF-VI: SAF Data Access (study)

VII: EUMETSAT & Partner DIAS



## PF-I: Online Data Access (OLDA)

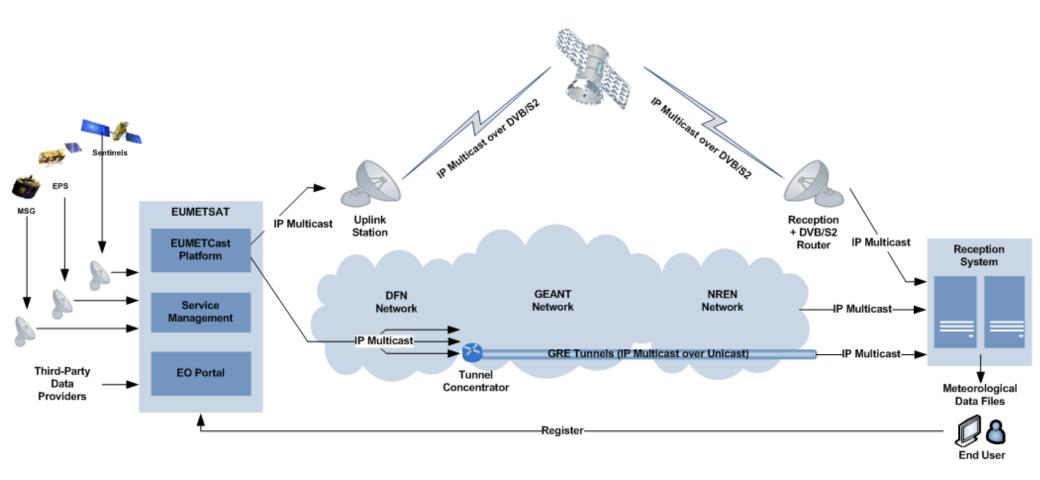
# High level specification & requirements:

- Provide immediate direct download of real time data and products "as is"
- Provide direct download access to Climate Data Records
- Simple User Interface
- Simple registration & Single-Sign-On (SSO)
- Exploring aspects of spatial subset & regional data access
- Demonstrating monitoring & reporting capabilities
- Assess how various Service Level Agreements, with different user communities could be managed
- Ensuring access to the data through a service layer, i.e. transparent from actual internal implementation
- Providing access on demand to end users via interfaces for manual (human) or automated (computer based API) interactions, using the pull principle



### PF-II: High Volume Data Delivery via EUM Terrestrial

EUMETCast is a **near real-time data** dissemination service which is based on an IP multicast "push" concept and implemented using the TelliCast server and client applications



## PF-II: High Volume Data Delivery via EUM Terrestrial

#### High level specification & requirements

Assess/confirm the relevance of the <u>EUMETCast-Terrestrial</u> concept for:

- The delivery of high volume of data to international partners (best effort basis)
- The cost efficient delivery of large Data sets needed by limited number of users
- The **delivery of temporary, trial or project-related** time / non-time critical datasets to NMSs or expert user groups (e.g. MTG study data, Climate data sets for evaluation, etc.)
- Demonstrate the capability of the system to serve as a backup to EUMETCast-Satellite (compare this capability with OLDA)
- Provide a single and harmonized user interface for EUMETCast-Terrestrial and EUMETCast-Satellite
- Explore **contractual arrangements** where GEANT acts as a single point of contact for users as regards matters related to connection to GEANT and national research networks
- Definition of the preferred usage of the current GEANT-based system, including successful demonstration of its use as a back-up for time-critical data sets



## PF-III: Web Map Services via EUMETView

#### High level specification & requirements:

- Provide on line access to Full disc (0 degree & IODC) and Rapid Scan MSG Level 1.5 imagery in full spatial and temporal resolution (5 minutes at its most frequent), holding images online for at least 6 months and allowing users to go back in time and access/download those images (licensed data)
- Develop a new user interface incorporating a Single Sign On registration service
- Demonstrate access to numerical data and products through new types of web services such as Web Coverage Services & Web Feature Services
- Define a validation approach for web imagery
- Assess of technical and legal aspects of cascading services (Up and Down cascading)
- Assess the scalability of the services and the possibility to manage different Service Level Agreements per user community, in relation to tailored licensing arrangements
- This will include provision of tailoring capabilities, allowing users to customize and personalize the EUMETSAT visualisations to their own purpose



#### **PF-IV: Format Conversion Toolbox**

#### High level specification & requirements:

- Conversion of EUMETSAT proprietary formats MSG Native, MTP Native, Metop Native and some BUFR, GRIB products to other community-desired formats (NetCDF, geoTiff) and vice versa, including the conversion into well known projections (WGS84)
- Implementation of the NetCDF format following the Climate and Forecast conventions for metadata
- Inclusion of specific geographic sub-setting functions in synergy with Pathfinder-V on hosted processing
- Verification of converted formats with a selected set of GIS tools
- Provision of a web service supporting user access to the toolbox in synergy with Pathfinder-I/-V
- The library and its functions should be usable by non-expert user



## VII: DIAS – Background Information

#### EC Rationale:

- Copernicus Data & Information attract a large number of users
- Maximise usage of Copernicus Data & Information
- Create level playing field throughout Europe
- Stimulate innovation and new buisness models

#### Process:

- Creation of the IGS Task Force (March 2015)
- Drafting of IGS roadmap and annexes
- Drafting of the Operational Implementation Plan (OIP)
- Approval by Copernicus Committee of the roadmap, annexes and OIP (July 2016)
- Drafting of Functional Requirements to
  - 1. Improve traditional data and information distribution services
  - Copernicus Data and Information Access services to all member states on equal basis using BigData paradigm

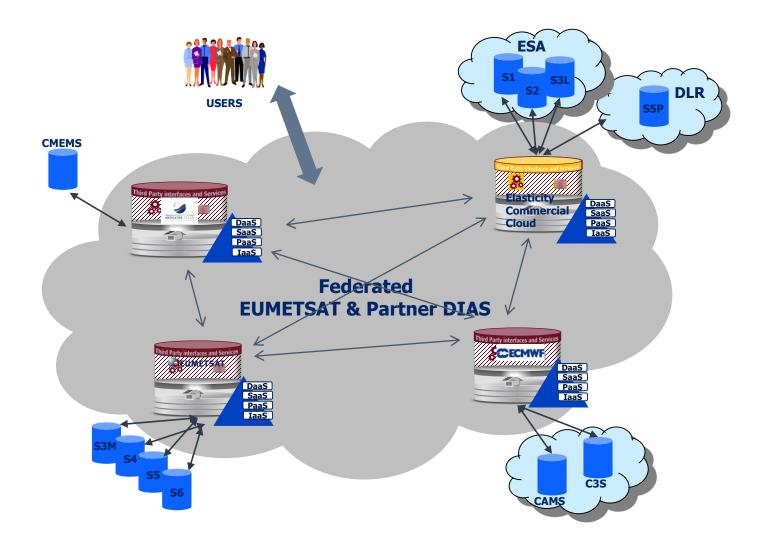


## VII: DIAS - Implementation

- EC envisaged to procure at least 3 DIAS platforms for:
  - Risk management
  - Competition
  - Different concepts
  - First operational version by Q1/2 2018
- ESA will procure two DIAS
  - Outsource entire industrial DIAS services
  - Award independent contract with two DIAS consortia
- EUMETSAT: one DIAS
  - Joint initiative by EUMETSAT, ECMWF and Mercator Ocean
  - Several procurements
  - Decentralised architecture with outsourced cloud for 3rd party users



### VII: DIAS based on Federation





## Data Services Roadmap - Scope & Approach

#### Scope:

→To have everything in place that allows demonstration of the services & concepts to selected EUMETSAT users by Q1 2018

#### Approach:

- To work with industry partners to define an architecture, engineer and implement a solution including its physical integration;
- Procurements will be grouped in blocks (ITTs)
- For each block it is the intention to place service contracts of an initial duration of two (2) years potentially with one or two yearly options
- Applying a work package-based mechanism for the overall activity within those contracts to allow gradual progress



## Roadmap Schedule

- Roadmap definition and approval phase Q2 2015 Q3 2016
- Pathfinder phase start Q4 2016
- Industry support tenders Q1 2017
- Pathfinder phase project execution start Q1 2017
  - Architecture Checkpoint (May)
  - Design Review (June)
  - Platform readiness Review (October)
  - User Validation Readiness Review (December)
- User Validation Phase Q1 Q2 2018
- Final Service Specification and System level requirements for approval by Member States Q4 2018
- Q1 2019 Start of Operational Implementation Project with ramp up allowing hosting of operational scale services
- Q1 2020 Operational Readiness





