The International Surface Temperature Initiative

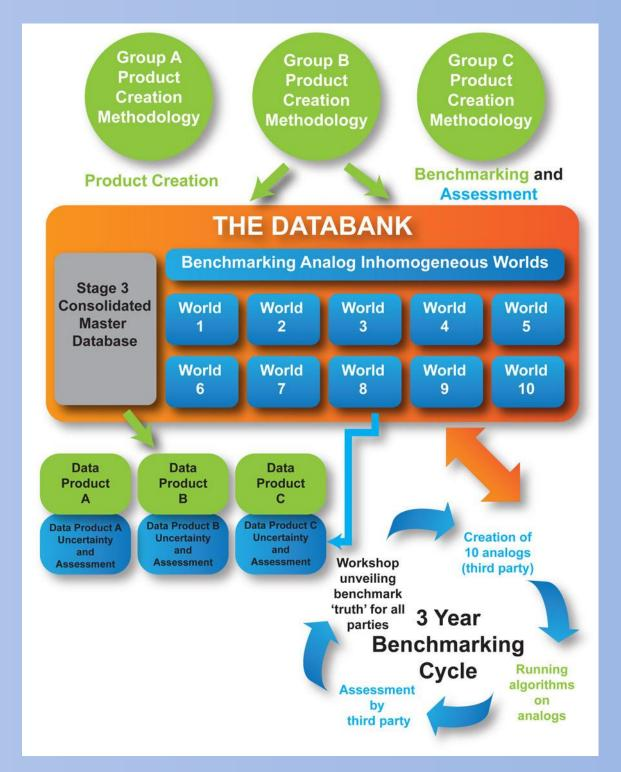
Peter Thorne, Kate Willett and the ISTI Steering Committee

OVERVIEW

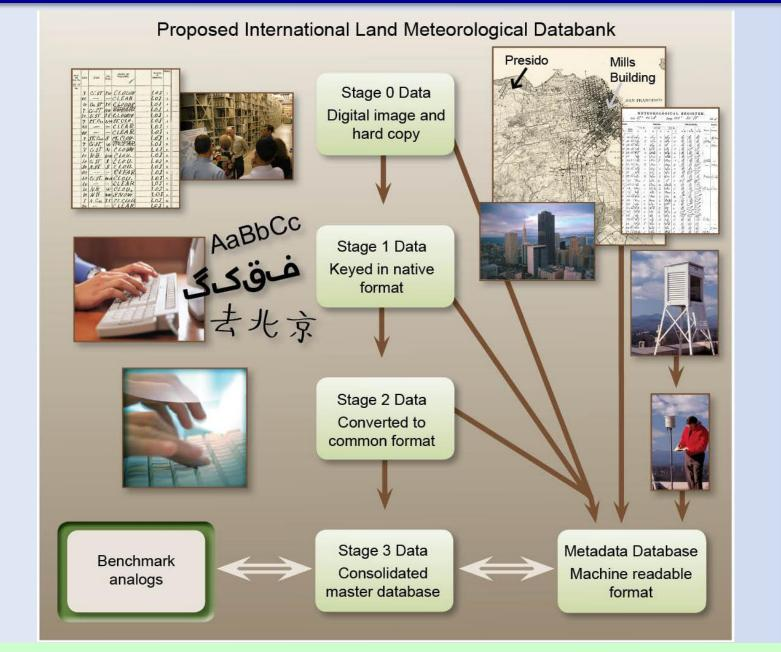
The International Surface Temperature Initiative was instigated in 2010. It provides an end-to-end process for accessibility of all land surface temperature data to the creation of a suite of open, transparent and verified surface temperature products to meet 21st Century requirements. The major identified work areas are a comprehensive land meteorological databank, benchmarking of homogenisation algorithms and

2. Creating multiple independent datasets

- Raw data undoubtedly contain artifacts from instrumental and system changes, and random error
- There is no definitive right way to go about adjusting for such effects, or averaging, or gridding, or interpolating etc.
- Only through undertaking multiple methodologically distinct and independent efforts can we gain a realistic estimate of these uncertainties



provision of a data portal with user tools.



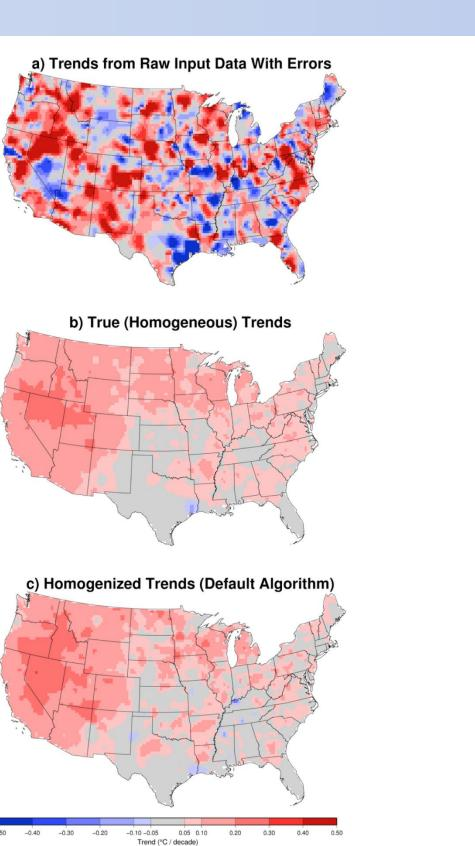
1. International land surface databank

The version 1 databank was released in June 2014 providing just over 32000 stations, a significant improvements in station availability (Rennie et al., 2014)

- Provenance is key all source information and the full processing chain is available.
 - Stage 0 hardcopy or image
 - Stage 1 keyed in native format

Duplication of effort is scientifically valuable – cannot leave to just one group no matter how expert they are.

Benchmarking cycle schematic diagram



Example of results from a pre-existing benchmarking exercise for the USA (Williams et al., 2012)

3. Benchmarking homogenisation performance

- With real world data we do not have the luxury of knowing the truth – we cannot measure performance of a specific method or closeness to real world truth of any one data-product.
- Consistent synthetic test cases, simulating real world noise, variability and spatial correlations potentially enable us to do this
- Combine geo-spatial statistical tools, climate model data and real station climate characteristics to create clean synthetic station data (analog-clean-worlds)
- Add in a range of systematic errors to approximate the real world error structures which may exist (analog-error-worlds)
- Test blind and assess skill at detecting changepoints and returning the synthetic error-worlds to their clean-world state
- A 3-year benchmarking cycle will allow up to date benchmarks, time to test the latest algorithms, assessment and review.
- This builds on previous work of Venema et al. (2012) and Williams et al. (2012) and is described in Willett et al. (2014)

- Stage 2 converted to common format
- Stage 3 merged to unique stations only
- Version control will be maintained allowing users to retrieve any prior version.
- Metadata is incorporated as far as possible lacksquare
- Dedicated Databank, Data rescue and parallel station data working groups/task teams
- Version 1 of the databank is available at ftp://ftp.ncdc.noaa.gov/pub/data/globaldatabank/
- Data rescue requires strong partnering with existing ulletefforts e.g., ACRE, IEDRO, MEDARE etc.

Parallel Observations Science Team (POST)

- The POST is tasked with producing an open database of parallel observations for studying the characteristic inhomogeneity.
- Tasks involve discovery and collation of such datasets which are often outside of existing

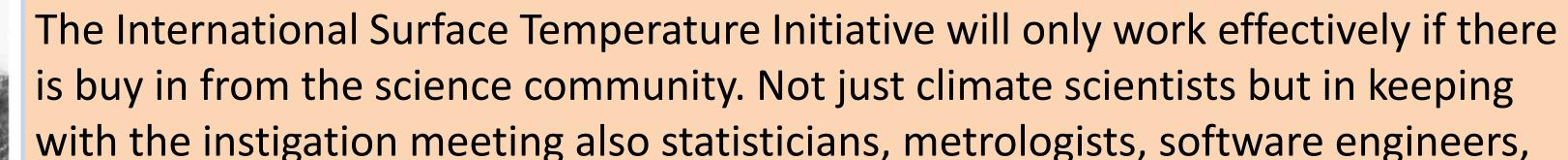
4. Serving data products to end-users

- There are many and varied demands on the data for very many end users
- Need to provide easy use and user support based upon scientific findings
- Once precursor steps are sufficiently advanced we will start to serve products, tools and advice based upon Initiative outputs through a one-stop site

ata Produc C and D eats x or

Schematic of envisaged user support and data and product provision tools

5. The Initiative and you



national collections, and analysis of the effects of changes to the observing system including shelter changes, station moves, in changes etc.,

For more information: http://tinyurl.com/ISTI-Parallel Victor.Venema@uni-bonn.de



Examples of different instrument shelters.

International

Temperature

Surface

Initiative

and citizen scientists etc.. You can help in any of data rescue, databank management, creating new data products, benchmarking the efforts, or data product provision.

References

Chandler, R. E. Et al., 2012: Building trust in climate science: data products for the 21st century. Environmetrics. 23 (5), 373\u2013381,DOI: 10.1002/env.2141

Thorne, P. W. et al., 2011: Guiding the Creation of a Comprehensive Surface Temperature Resource for 21st Century Climate Science. BAMS, 92, ES40– ES47. doi: http://dx.doi.org/10.1175/2011BAMS3124.1

Rennie, J. J. et al., 2014: The international surface temperature initiative global land surface databank: monthly temperature data release description and methods. Geoscience Data Journal, 1: 75–102. doi: 10.1002/gdj3.8

Venema, V. K. C. et al., 2012: Benchmarking monthly homogenization algorithms for monthly data, Climate of the Past, 8, pp. 89-115. Willett, K. M. et al., 2014: A framework for benchmarking of homogenisation algorithm performance on the global scale, GIMDS, 3, 187-200, doi:10.5194/gi-3-187-2014.

Williams, C. W. et al., 2012: Benchmarking the performance of pairwise homogenization of surface temperatures in the United States, J. Geophys. Res., 117, D05116 doi:10.1029/2011JD016761

> www.surfacetemperatures.org general.enquiries@surfacetemperatures.org data.submission@surfacetemperatures.org