



Experimentations with the COSMO-based ensemble systems in the framework of C-SRNWP collaboration

Chiara Marsigli, Andrea Montani, <u>Tiziana</u> <u>Paccagnella</u>

BCs for LAMEPS

Under the coordination of the Expert Team on Predictability and EPS of the C-SRNWP Programme, a cooperation is ongoing between ECMWF and several European Weather Services.

ECMWF provided the LAMEPS community data from different ensemble configurations to foster research with convection-permitting ensembles. Initial and boundary conditions from ECMWF ENS were provided from two experimental ENS datasets:

- Experiment R (operational resolution): TL639 (32 km)
- Experiment H (higher resolution): T_L1279 (16 km)

20+1 forecasts twice daily at 00 and 12 UTC, 7-day forecast range Model physics and perturbation methodologies as in 38r1 ope ENS

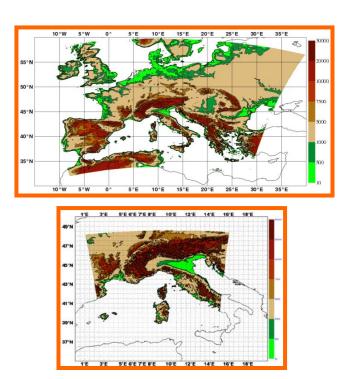
vizio IdroMeteoClima




ARPA-SIMC contribution

ARPA is participating with two LAM EPS both based on the COSMO model :

- COSMO-LEPS the COSMO Consortium LAM EPS 7 km H.R.
- COSMO-H2-EPS ARPA 2.8 km ensemble Prototype for HYMEX Project









COSMO-H2-EPS

ARPA SIMC 2.8 km ensemble – Prototype for the HYMEX Project

- run for the period: 23 Oct 7 Nov 2011 (floods over Italy and France)
- Verification against Synop observations > 36 hours
- Nearest point
- 12 hours accumulated precipitation : 6-18 h;18-30 h
- 2 meter temperature
- 2 meter dew-point temperature
- Verification against Northern Italy high density network
- average over boxes 0.2 x 0.2 degrees
- 6 hours accumulated precipitation

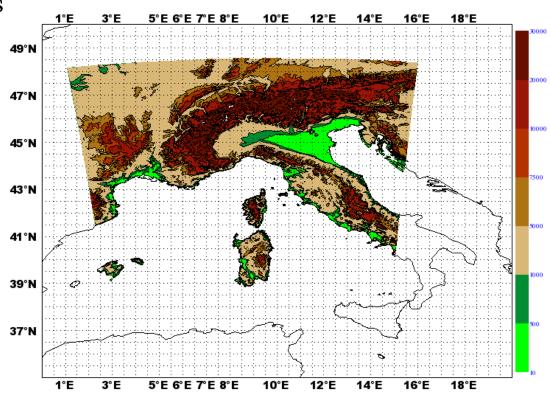




COSMO-H2-EPS

- ensemble set-up:
 - IC and BCs from ECMWF ENS, R (T639) or H (T1279)
 - hourly BCs
 - no parameter perturbations
 - no data assimilation
 - 2.8 km, 50 levels
 - 20+1 members
 - starting at 12 UTC
 - 36h forecast range
 - Autumn period:
 23/10 7/11 2011

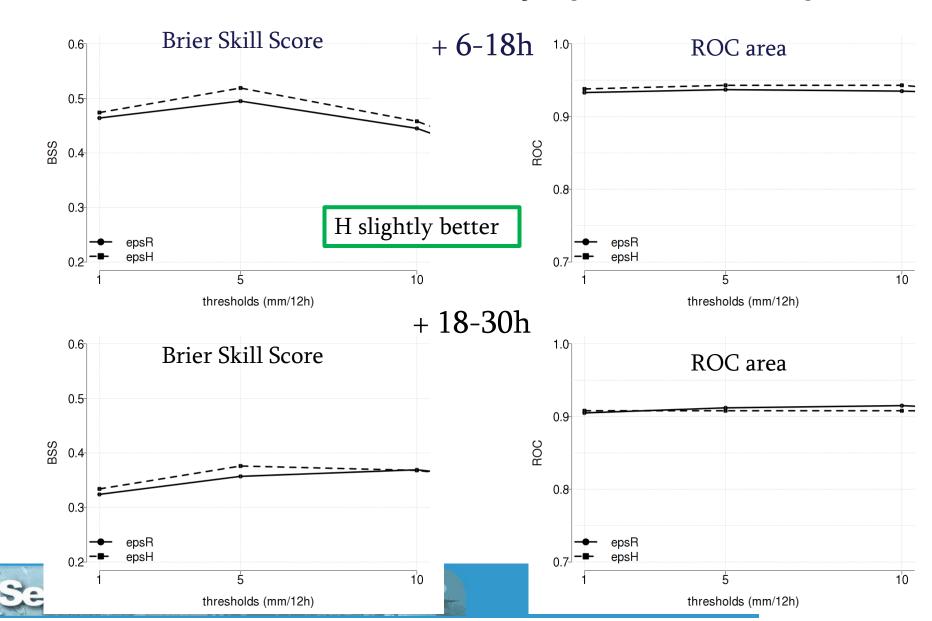
ervizio IdroMeteoClima







whole domain – synop data – nearest point

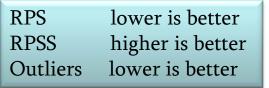


BSS

ROC area

higher is better

higher is better



ervizio IdroMeteoClima

total precipitation over 12h whole domain – synop data – nearest point

+ 6-18h	RPS	RPSS	Outliers
epsR	0.157	0.449	14%
epsH	0.153	0.463	13%

H slightly better

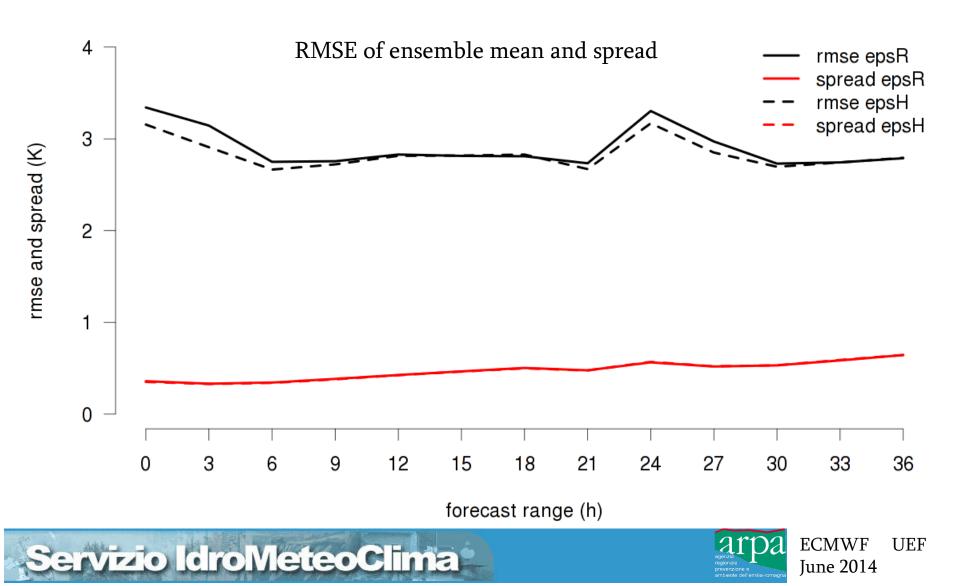
+ 18-30h	RPS	RPSS	Outliers
epsR	0.183	0.339	10%
epsH	0.181	0.348	10%





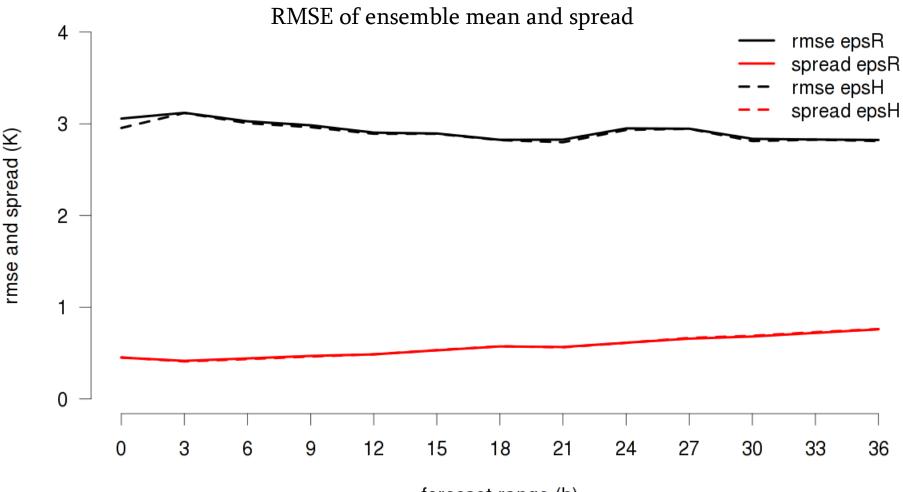
2m temperature

whole domain - synop data - nearest point



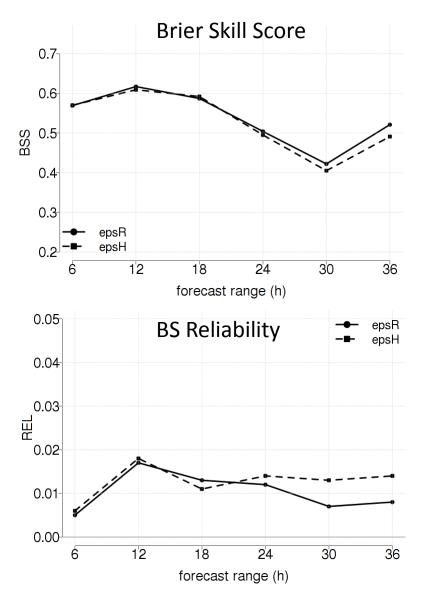
H slightly better

2m dew-point temperature whole domain – synop data – nearest point



forecast range (h)

Northern Italy high-res – average over 0.2x0.2 deg boxes > 1mm

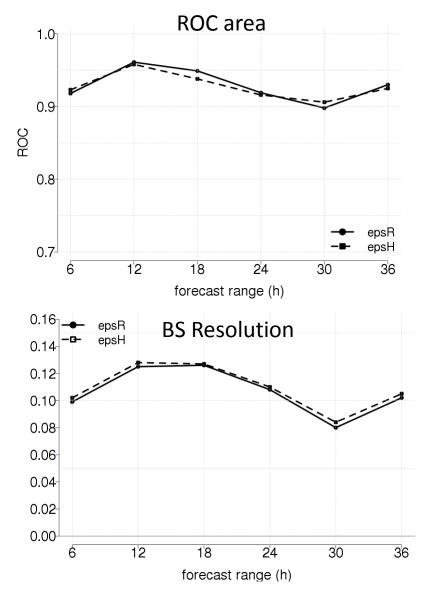


lower is better

higher is better

BS reliability

BS resolution

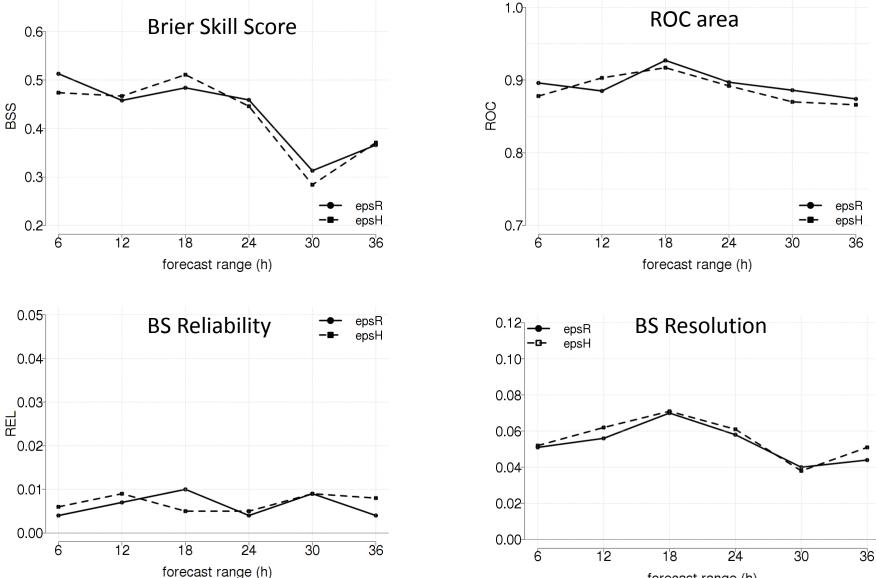


Northern Italy high-res – average over 0.2x0.2 deg boxes > 5mm

BS reliability

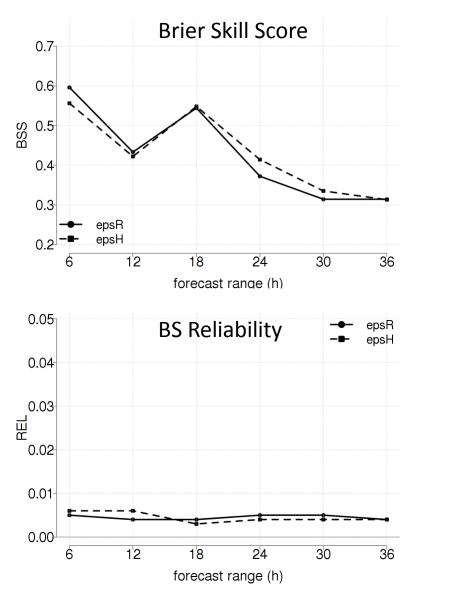
BS resolution

lower is better higher is better



forecast range (h)

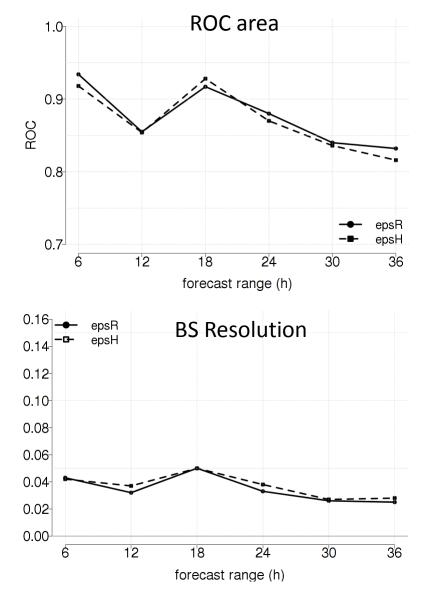
Northern Italy high-res – average over 0.2x0.2 deg boxes > 10mm



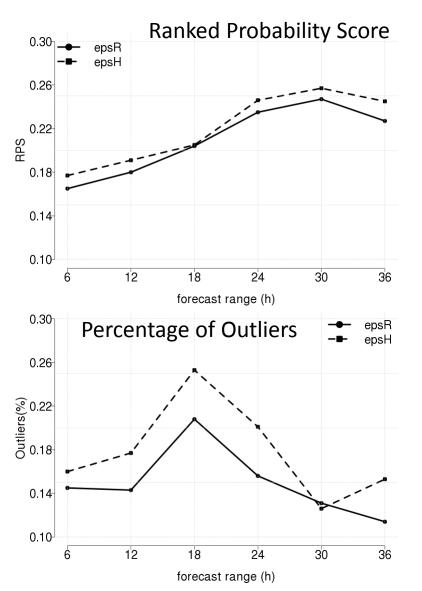
lower is better higher is better

BS reliability

BS resolution



Northern Italy high-res – average over 0.2x0.2 deg boxes



lower is better

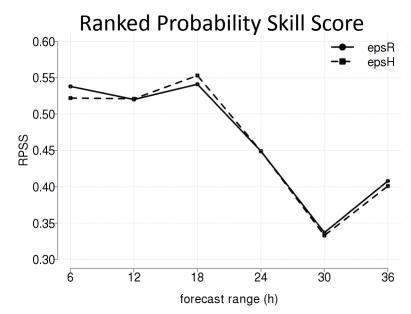
higher is better

lower is better

RPS

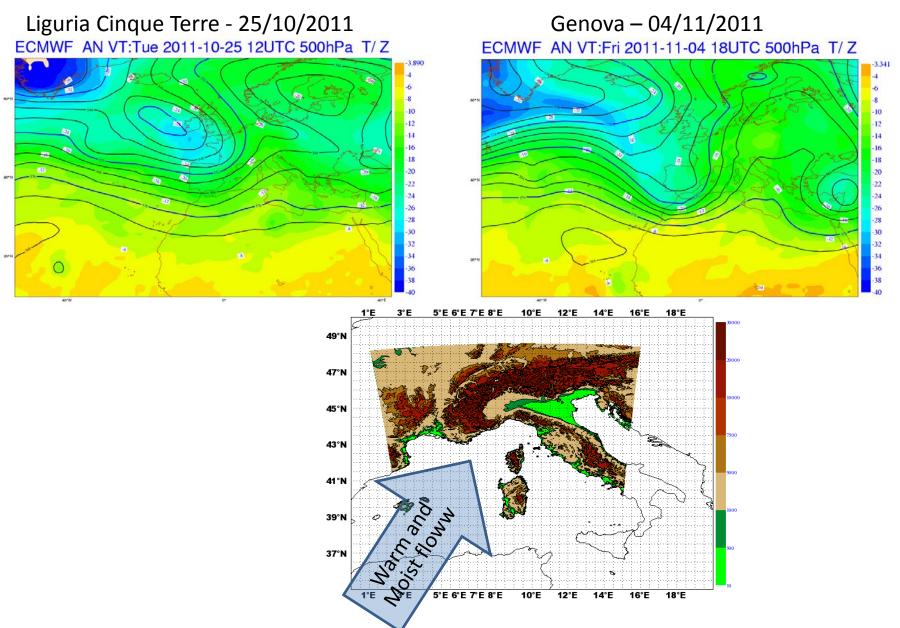
RPSS

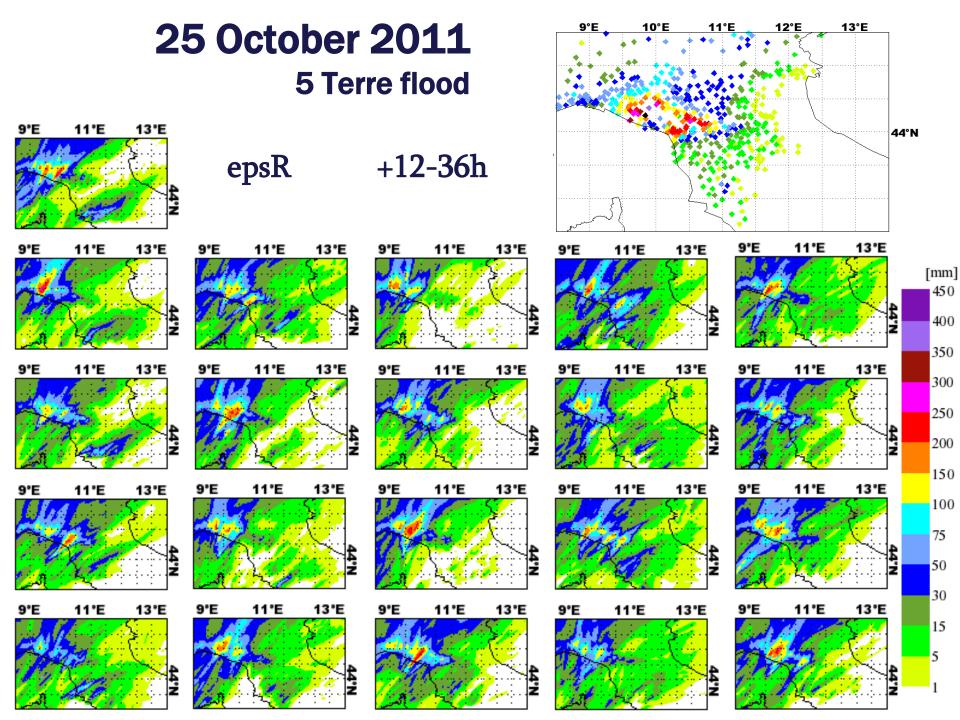
Outliers

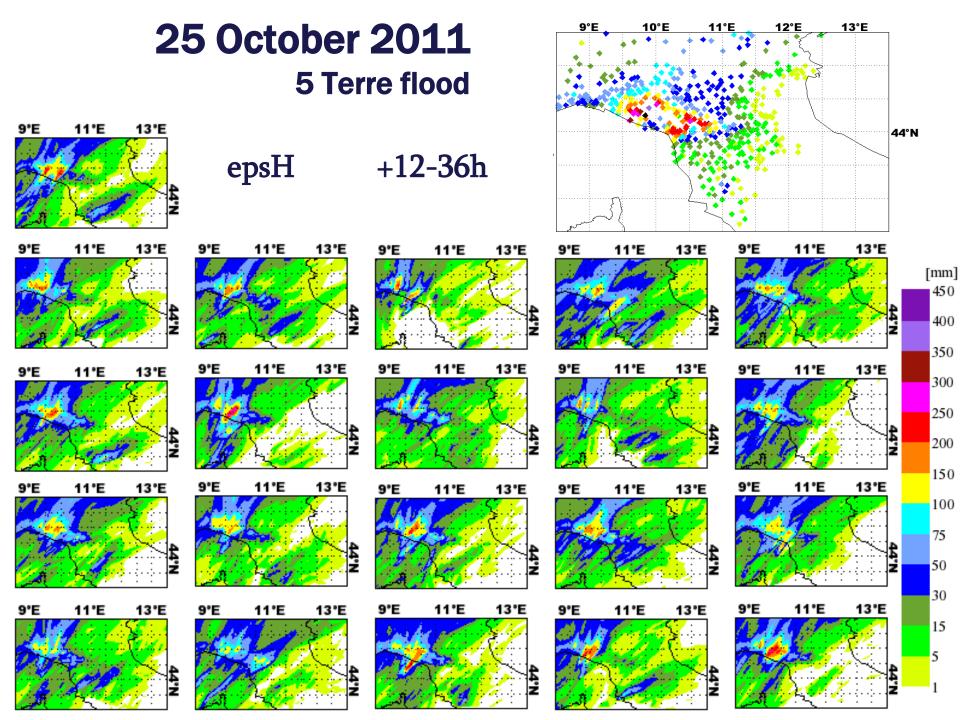


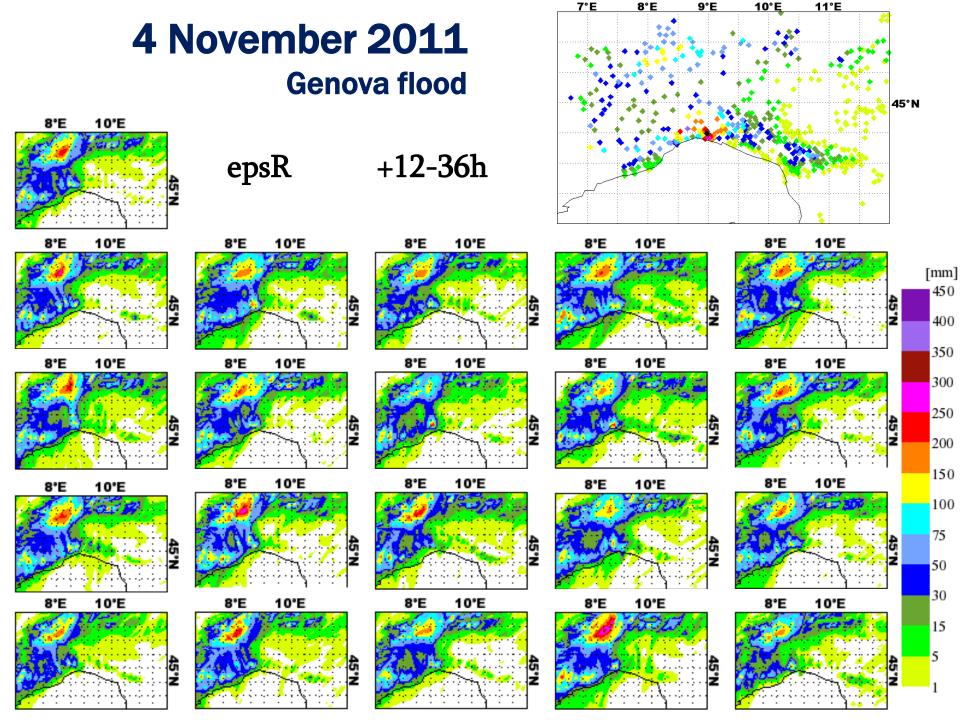
R slightly better

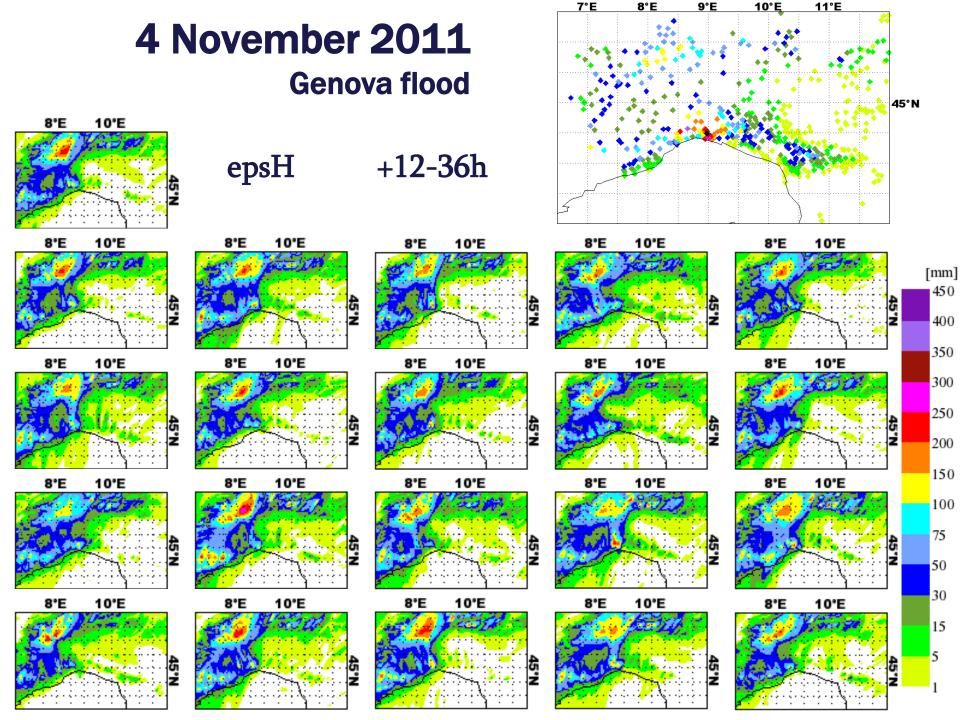
Two flood events









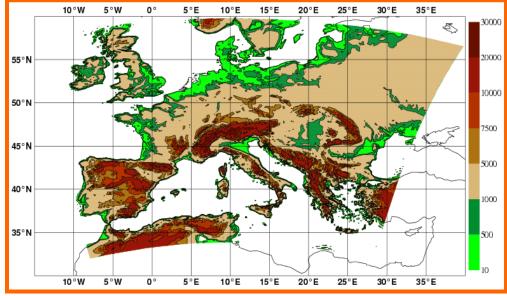


COSMO-LEPS

- COSMO Consortium ensemble, 7 km, 40 levels
- ICs and BCs from 16 members out of two (51+51) ECMWF ENSs
- The 16 member selection is made by:
 - Cluster Analysis (16 clusters) of the 102 EPS members
 - Selection of 16 members as representative of their own cluster
- Perturbations of the model physics parameters are applied to the 16 COSMO runs
- Run daily at 00 and 12 UTC

ervizio IdroMeteoClima

132 h forecast range





COSMO-LEPS

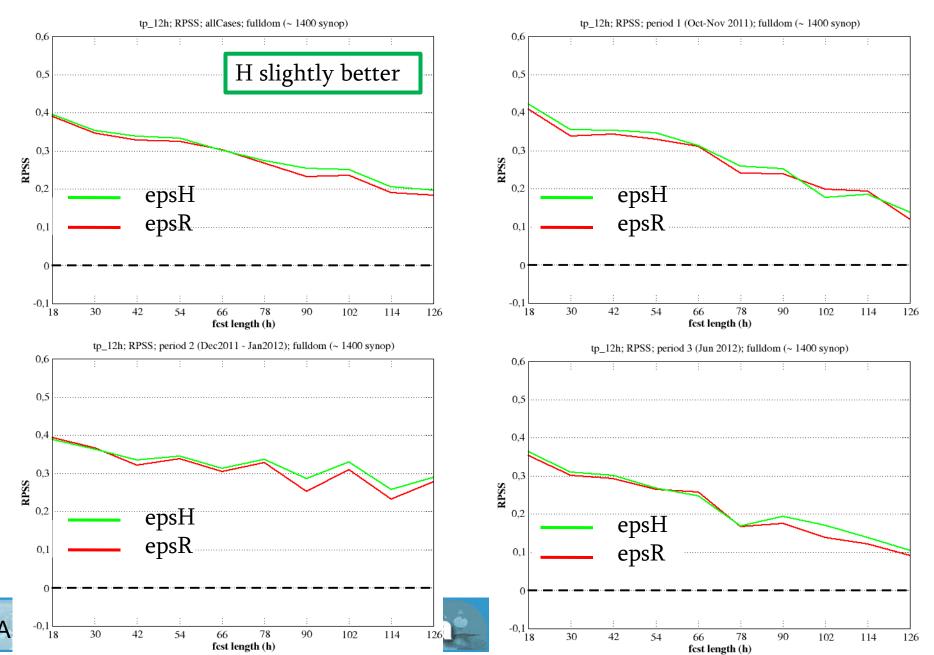
- All periods:
 - Period 1: 24/10/2011 -> 7/11/2011
 15 cases
 - Period 2: 27/12/2011 -> 8/1/2012
 - Period 3: 11/6/2012 -> 28/6/2012
 - allCases

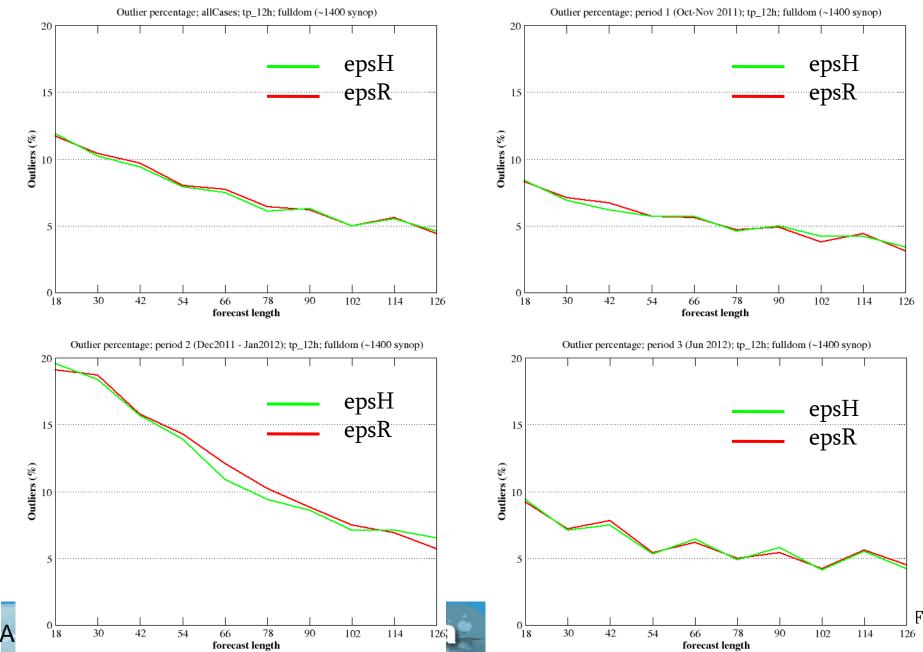
13 cases
 18 cases
 46 cases

- Verification against Synop observations (only 12UTC runs are shown)
- variables: 12h cumulated precip (18-06, 06-18 UTC), 2-metre temperature
- region:
 - 43-50N, 2-18E (**mapdom**)
 - 35-58N, 10W-30E (**fulldom**)
- method: nearest grid point; no-weighted fcst
- fcst ranges: 6-18h, 18-30h, ..., 102-114h, 114-126h
- thresholds: 1, 5, 10, 15, 25, 50 mm/12h





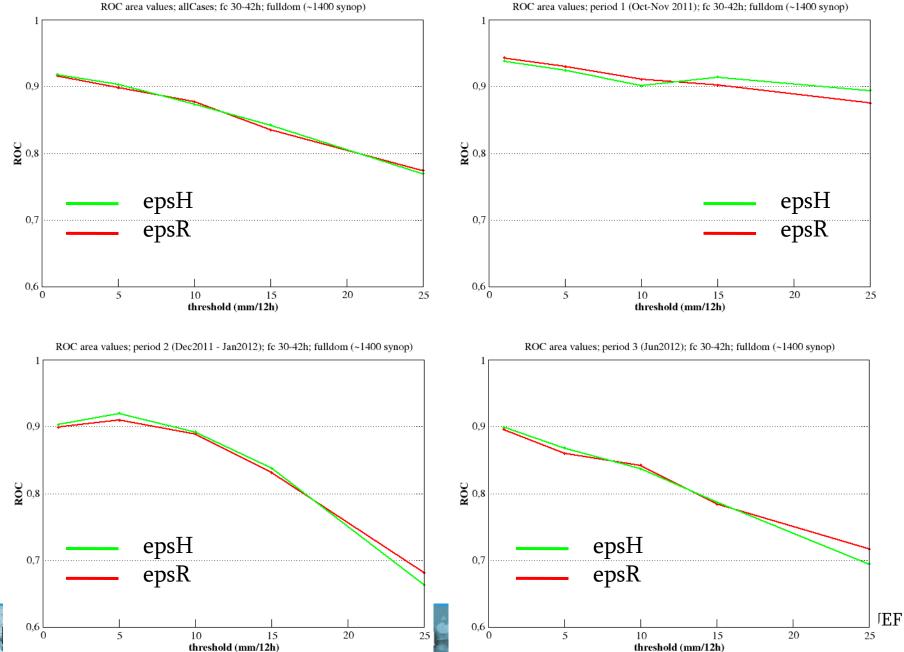




ROC area higher is better

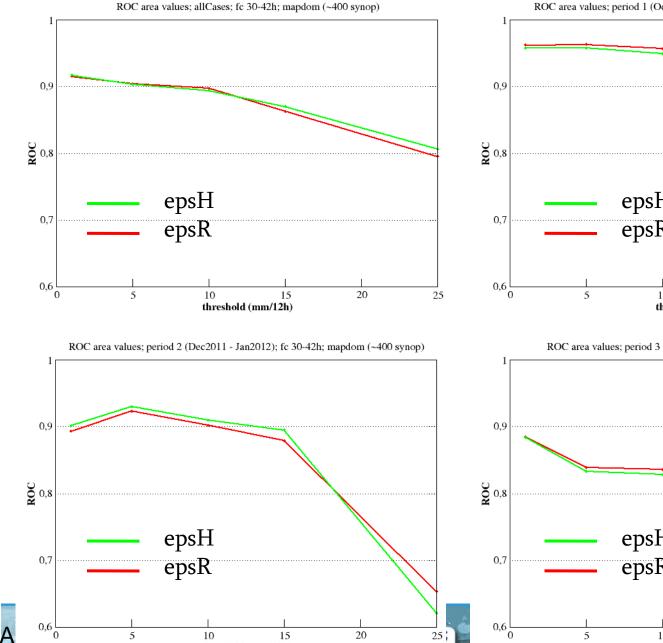
A.

total precipitation over 12h (fulldom)

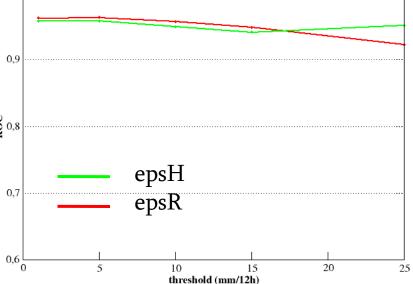


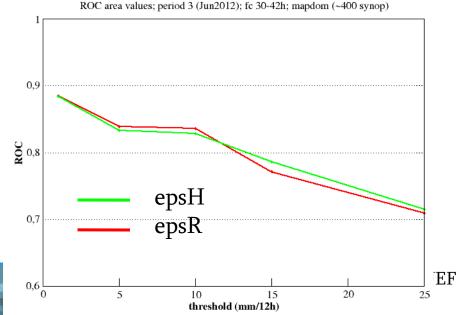
ROC area higher is better

total precipitation over 12h (mapdom)



threshold (mm/12h)





ROC area values; period 1 (Oct-Nov 2011); fc 30-42h; mapdom (~400 synop)

Concluding remarks

- Under the C-SRNWP coordination, an action to evaluate the impact of using higher resolution BCs from ECMWF EPS has been carried out
- Martin Leutbecher from ECMWF (thank you!) run two experimental ENS sets, providing initial and boundary conditions for convectionpermitting ensembles:
 - Experiment R: TL639 (32 km)

vizio IdroMeteoClima

- Experiment H: TL1279 (16 km)
- ARPA-SIMC contributed to this project by running two LAM EPS systems based on the COSMO model:
 - COSMO 2.8km, Italian domain, autumn period only
 - Verification has been carried on by using synop data and also high res. precipitation data over northern Italy
 - COSMO-LEPS, 7km, European domain, three periods
 - Verification has been carried on by using synop data



Concluding remarks

Outcome:

- a small but detectable improvement has been found, confirmed by different scores and for different periods
- there seems to be little dependence on this increase of IC/BC resolution
- significance tests were not performed considering the very small differences
- some confidence on theses conclusions comes from the similar results obtained by the other groups (5 other European LAM EPS groups)
- results have been presented and discussed during the a meeting of the C-SRNWP LAM EPS groups hosted by ECMWF in December 2013. It was found that this increase of horizontal resolution of the ENS is only slightly beneficial in most of the implementations

This cooperation is still ongoing with experiments to test the impact of more frequent BCs





Thanks for your attention !



