



# Using satellite-derived snow information in NWP: assessing products for assimilation into the Met Office UK forecasting model

Samantha Pullen

3<sup>rd</sup> H-SAF Workshop, Reading, 3-6<sup>th</sup> November 2014



- Use of satellite-derived snow information in NWP
  - Remote sensing of snow
  - Requirements for NWP
  - Products in use now and future
- Assessing products for a UK snow assimilation system
  - UK snow assimilation plans
  - Assessment of H-SAF snow cover over UK
  - SAR wet snow mapping
  - SYNOP reporting issues



- Use of satellite-derived snow information in NWP
  - Remote sensing of snow
  - Requirements for NWP
  - Products in use now and future
- Assessing products for a UK snow assimilation system
  - UK snow assimilation plans
  - Assessment of H-SAF snow cover over UK
  - SAR wet snow mapping
  - SYNOP reporting issues



#### **Met Office**

**Snow extent –** binary or fractional cover from optical sensors. Using spectral difference techniques, based on differing reflective properties of snow in visible and near-infrared relative to snow-free surface.

Pros - lots of imagers, global coverage, high resolution

**Cons** - can't see through cloud, no info on amount of snow, limited in low light levels of high lats E.g.s - NOAA IMS, MODIS/VIIRS, H-SAF, GlobSnow, CRYOLAND, upcoming Sentinel-3 under Copernicus framework?

Snow Water Equivalent – from passive microwave radiometer, using BT differences between low and high frequency channels, based on different microwave scattering properties of snowpack. Emission model inversion, dependent on physical properties of snowpack (grainsize, density)
 Pros - global coverage, no cloud effects, snow amount info
 Cons - can't detect wet snow, thin layers, low resolution, uncertainties high – improved by dynamic grain size/denisty parameterisation
 E.g.s - GlobSnow, H-SAF, AMSR-2 (JAXA)

**Wet snow extent/melting area** – from synthetic aperture radar (SAR). Using reduced backscatter from wet snow relative to dry snow or snow-free surface.

**Pros** - very high resolution, not cloud-affected

**Cons** - low temporal resolution, no dry snow detection

E.g.s - no wide-coverage operational products – NORUT runs Scandinavian service, upcoming Sentinel-1 over Europe?



# **Requirements for NWP**

Met Office

**Continuity** - operational robustness, long-term security to justify development work, succession of satellite sources...

**Temporal resolution** - daily sufficient for snow change timescales. Complementary data sources can have lower frequency

**Level of derivation** – preferably not assimilation products themselves, e.g. contain some model information (not consistent), contain ground-based obs (not suitable if model already assimilates)

**Coverage** - depends on model domain, global/NH common

**Cloud cover** - how extensively does it affect product? High temporal sampling can mitigate to some extent. Multi-sensor approach can allow gapfilling. Is it the only data source?

**Errors** - well-defined and documented, quality flags disseminated with product. SC 15-20%, SWE 10mm. Has to improve forecast/analysis to be used.

Availability in near-real-time - daily product within half a day, 6hourly within 3 hours

**Spatial resolution** - guided by model resolution, doesn't have to match. Higher resolution allows fractional cover calculation on model grid. Too low, representativity issues.

# Snow products used in operational NWP

Satellite-derived snow products are not widely used in operational NWP systems.

•Currently only snow cover

•More commonly, snow depth from ground-station obs



<u>ECMWF</u> – NOAA NESDIS IMS snow cover used to update model first guess before assimilation of SYNOP snow depths and IMS snow-free (as zero depth) points.



<u>Met Office</u> – IMS snow cover used in simple update scheme to adjust global model snow amount in daily analysis



<u>JMA</u> – Uses SSM/I snow detection to determine points on which to carry out SYNOP snow depth assimilation

Although snow cover can be valuable for helping constrain model snow extent, it is hard to retain assimilated information based on snow cover observations alone – no information on <u>amount</u> of snow

# Met Office

# Research and development

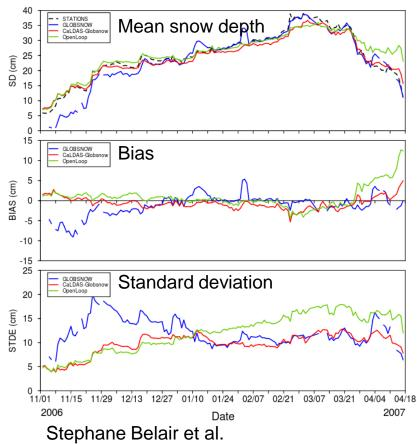
Snow Water Equivalent is what we really want •Development of SWE retrieval products watched with interest by NWP community – uncertainty large.

•Environment Canada have experimented with assimilating GlobSnow SWE into CALDAS, with some success.

•Now pursuing direct assimilation of microwave brightness temperatures, using the HUT snow microwave emission model (Pulliainen et al., 1999)

•GlobSnow SWE includes ground data, not suitable for UK snow retrieval

•AMSR-2 product – independent of ground data V2 in development – Kelly et al (2003) Dynamic estimation of grain size and density



Hard for any single (remote-sensed) snow dataset to fulfil requirements for NWP assimilation – best approach may be to exploit the best features of a number of products to use in a complementary way.



- Use of satellite-derived snow information in NWP
  - Remote sensing of snow
  - Requirements for NWP
  - Products in use now and future
- Assessing products for a UK snow assimilation system
  - UK snow assimilation plans
  - Assessment of H-SAF snow cover over UK
  - SAR wet snow mapping
  - SYNOP reporting issues

# Met Office

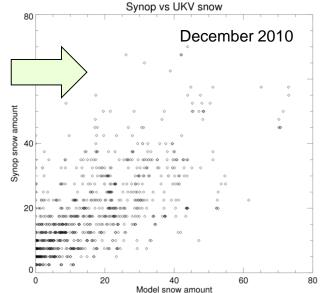
# <figure>

- The UK does not experience regular widespread snowfall except in the Highlands of Scotland
- Tends to be transient, often wet, shallow, multiple snowfall/melt cycles in one season.
- Low frequency, but high impact event accurate analyses and forecasts of snowfall and lying snow extremely important
- Currently no snow observations assimilated in UK model (UKV)



Comparison of model vs observed (SYNOP) snow depth shows considerable scatter assimilating these snow depth obs could improve modelled snow amounts

UK snow forecasting



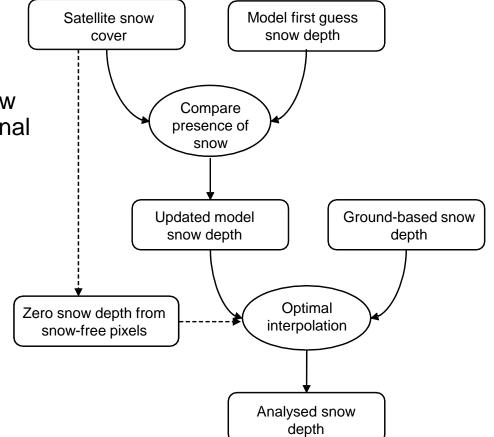


# Plans for UK snow assimilation

- **Satellite snow cover** initial analysis step to adjust model background snow extent - comparison of presence of snow in satellite product and model with nominal snow addition where mismatch (as in global snow analysis)
- <u>SYNOP snow depth</u> Optimal interpolation, with updated model snow field providing first guess, to produce analysed snow depth field.
- Snow-free pixels of satellite snow cover can also be used in the OI as proxy for observations of zero snow depth
- Plan to use **H-SAF snow cover product**

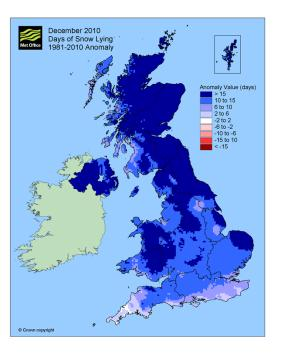
Based on method employed at ECMWF:

de Rosnay, P., G. Balsamo, C. Albergel, J. Munoz-Sabater, and L. Isaksen, 2012: Initialisation of Land Surface Variables for Numerical Weather Prediction, Surv. Geophys., © Crown copyright Met Office DOI:10.1007/s10712-012-9207-x





# Assessment of H-SAF snow cover over UK



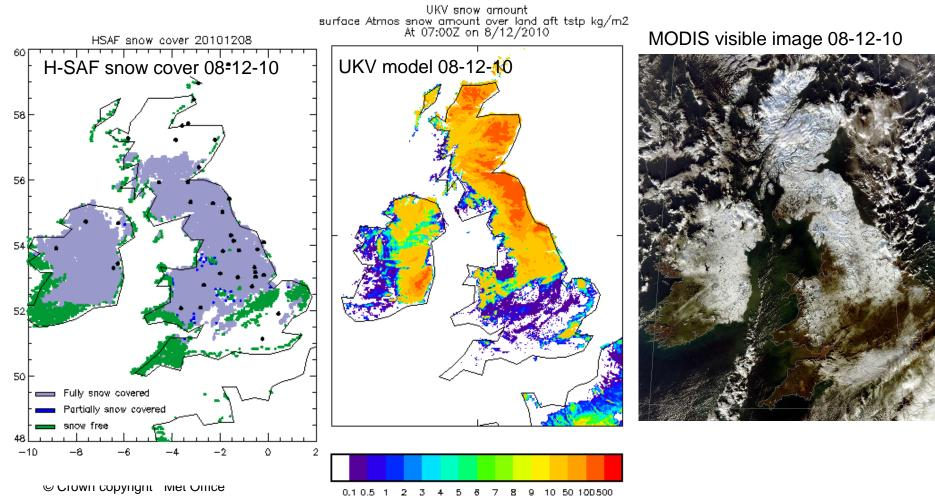
- Comparison with UKV snow fields and SYNOP observations of snow during prolonged snowy conditions of December 2010.
- Widespread snow across most of UK for much of the month, multiple snowfall/snow melt cycles in some areas, good test of observational and modelled snow datasets.

Overall comparisons between model and H-SAF snow cover are good, where cloud cover allows. Positions of SYNOP obs of snow coincide almost entirely with areas where H-SAF not classified explicitly as snowfree (i.e. Snow-covered or unclassified)



## Qualitative assessment

Large proportion of UK classified (cloud-free)
Good comparison with model snow-covered area in general
No SYNOP snow observed where H-SAF snow-free

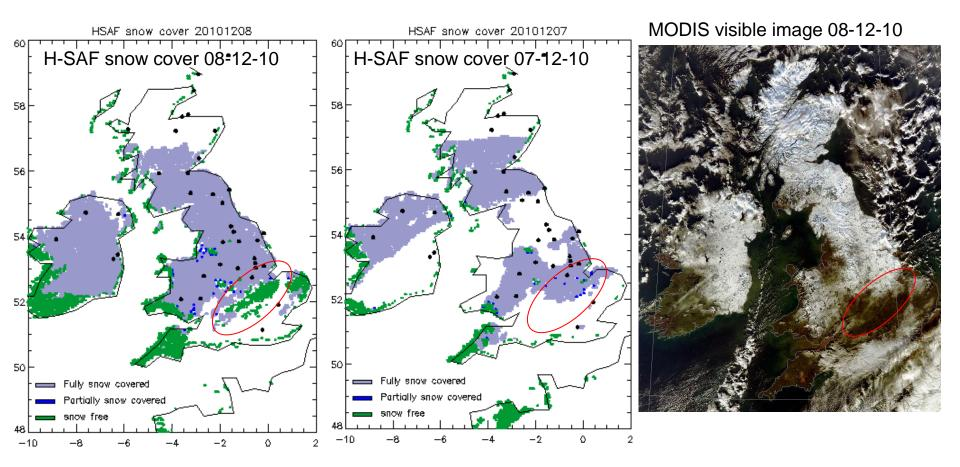




## Qualitative assessment

Met Office

Large proportion of UK classified (cloud-free) Good comparison with model snow-covered area in general No SYNOP snow observed where H-SAF snow-free



### Qualitative assessment

surface Atmos snow amount over land aft tstp kg/m2 At 07:00Z on 6/12/2010 HSAF snow cover 20101206 06-12-10 58 ully snow covered -2 UKV snow amount surface Atmos snow amount over land aft tstp kg/m2 At 07:00Z on 17/12/2010 HSAF snow cover 20101217 17-12-10 58 Fully snow covered Δ. ⊌ Crown copyright ivier OmC€

0.1 0.5

50.100500

Good match between H-SAF snow-covered areas and SYNOP snow obs
More snow-free area in H-SAF than UKV in western coastal areas, especially southern Ireland

 Large proportion of UK un-classified (cloudcovered)

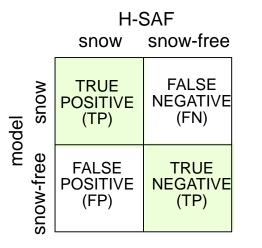
 H-SAF has more snow cover than model in South/Central UK, but this is supported by SYNOP snow obs

Assimilation of H-SAF snow cover could improve model snow extent in these cases



## Quantitative assessment

#### Met Office



A correct snow-free classification is as important as a correct snow-affected classification for snow cover assimilation, so the rates calculated are:

#### **Correct classification rate**

100 × (TP + TN) / Number classified obs

#### **Overestimation rate**

100 × FP / Number classified obs

#### Underestimation rate

100 × FN / Number classified obs

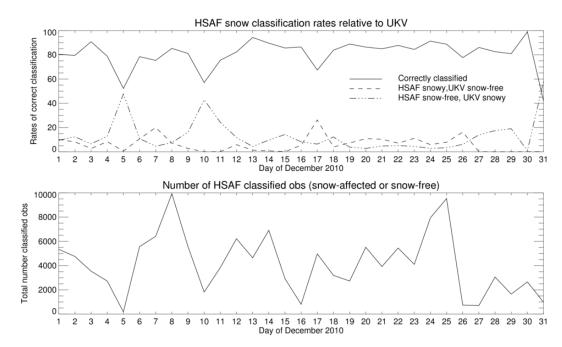


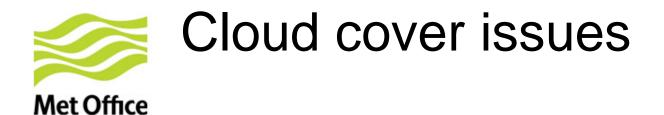
Correctly classified: 80.8%

Overestimated: 6.2%

Underestimated: 13.1%

Rates strongly affected by instances of low numbers of classified pixel - QC to be explored to make optimal use of data



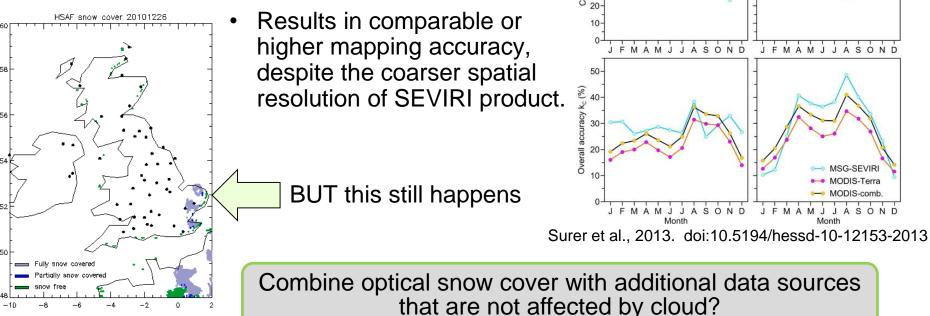


• UK - high instance of cloud cover associated with snowy conditions. Limited value from optical sensors, transient snow may never be seen.

Mountains

Flatland

High temporal sampling of H-SAF product results in large reductions of cloud-affected pixels in composite product relative to products from sun-synchronous sensors.





# SAR wet snow mapping

With thanks to Heidi Hindberg and Erik Malnes, NORUT

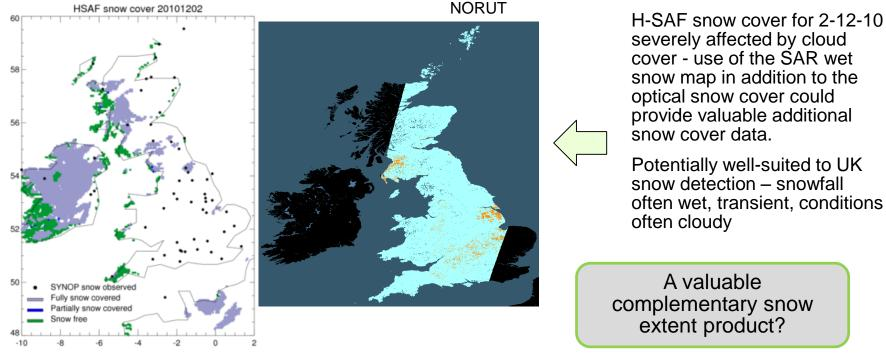
#### Met Office

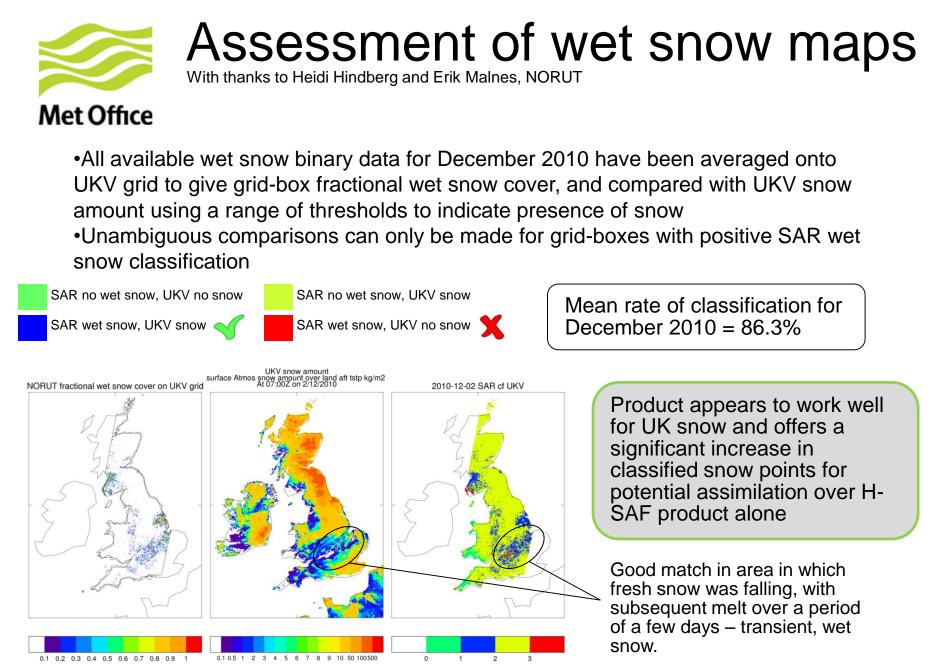
•C-band SAR wet snow detection – ENVISAT ASAR, Radarsat, soon from Sentinel-1 (NORUT, Norway)

•High resolution, unaffected by cloud, BUT no distinction between dry snow and snow-free surface, temporal resolution 2-3 days at best.

•Developed for mapping snow melt in Scandinavia and areas with significant seasonal snow.

• Potential for use in UK - snow often wet, often affected by extensive cloud cover.

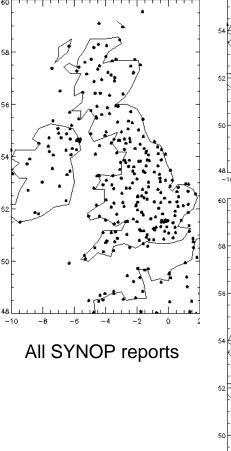




# SYNOP reporting issues

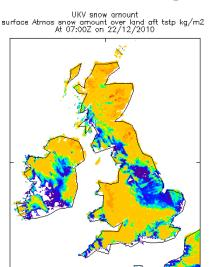
Met Office

0600Z 22-12-2010

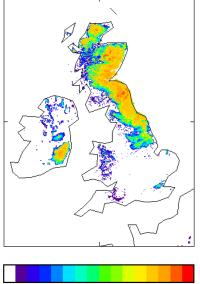


© Crown copyright Met O





UKV snow amount surface Atmos snow amount over land aft tstp kg/m2 At 07:00Z on 14/12/2010



0.1 0.5 1 2 3 4 5 6 7 8 9 10 50 100 500

- Sparse even when snow is extensive – representativity problems
- No snow reports in regions of highest topographical variation
- No zero snow depth reports loss of valuable data on snow-free surface to inform model snow extent
- Need to encourage snow reporting at every station possible regardless of presence of snow
- Satellite-derived SWE to provide supplementary data? AMSR-2 product from JAXA to investigate



# **Concluding remarks**

#### Met Office

- Use of satellite-derived snow products by NWP requires sustainable, operational services.
  - Many good products developed, but few pulled through into operational capability.
  - Need long-term funding, continuity, ensure fulfil potential of Sentinel missions
- Not much satellite derived snow information used in NWP currently only snow extent, yet snow depth information offers the most value.
  - New generation of SWE products with dynamic grain-size parameterisation? to be watched with interest
- Many challenges delivering snow products that meet requirements for NWP. Best approach may be to use complementary data from different sources – exploit best features of each.

- e.g. Optical snow cover + SAR wet snow, ground-based snow-depth + microwave SWE

- Ground station reporting still the most important source of snow depth observations for NWP – need to take action on improving reporting practice.
  - Increased density of reporting stations
  - Reporting of zero snow depth



#### Thank you for your attention

3<sup>rd</sup> H-SAF Workshop, Reading, 3-6<sup>th</sup> November 2014