

H-SAF 3rd Open Workshop

Reading, 3-6 November 2014

H-SAF introduction to HEPEX

Flavio Gattari H-SAF Project Management





H-SAF Objectives

- ➤ To generate, disseminate, archive and guarantee operational provision of high quality precipitation, soil moisture and snow products for operational hydrological applications derived from Earth observation satellites in geostationary and polar orbits operated both by EUMETSAT other satellite organizations.
- To perform a continuous and independent quality monitoring and assessment of the products for hydrological applications.



The Consortium and Partners

ITALY

USAM-CNMCA PROTEZIONE CIVILE CNR -ISAC **UNIFE TELESPAZIO**











AUSTRIA

ZENTRAL ANSTALT FUR **METEOROLOGIE UN GEODYNAMIC TU WIEN**





BELGIUM

ROYAL METEOROLOGICAL

INSTITUTE

ECMWF

EUROPEAN CENTRE FOF MEDIUM-RANGE WEATHER FORECASTS



BULGARIA

FRANCE

HYDROLOGY

METEO-FRANCE

NATIONAL INSTITUTE

OF METEOROLOGY AND

FINLAND

FINNISH METEOROLOGICAL INSTITUTE



GERMANY

BUNDESANSTALT FUR **GEWASSERKUNDE**

bfg

INSTITUTE OF METEOROLOGY POLAND AND WATER MANAGEMENT



HUNGARY

SLOVAKIA

HUNGARIAN METEO

SERVICE



TURKISH STATE METEOROLOGICAL SERVICE TURKEY MIDDLE EAST TECH. UNIV. ISTANBUL TECH. UNIV.

ANADOLU UNIVERSITY ONDOKUZ MAYIS UNIV.







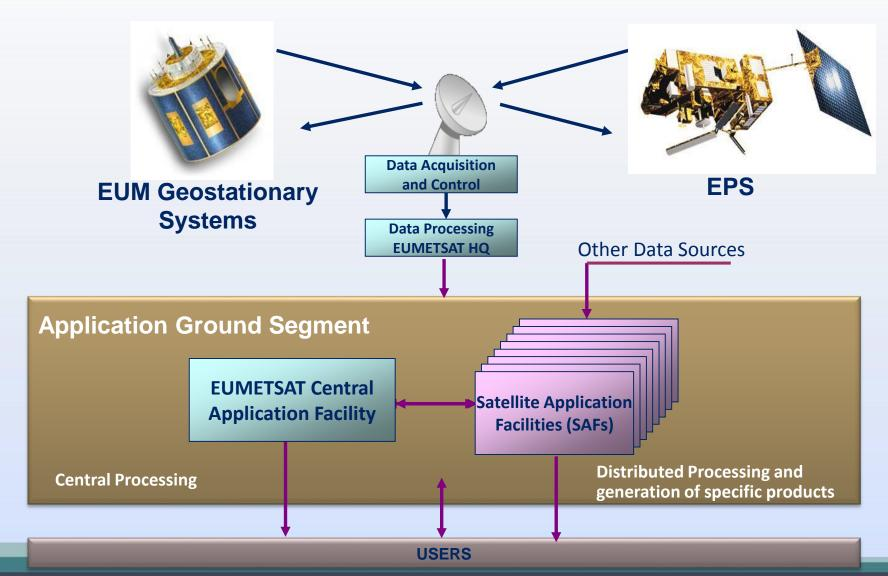


HYDRO-METEOROLOGICAL INSTITUTE



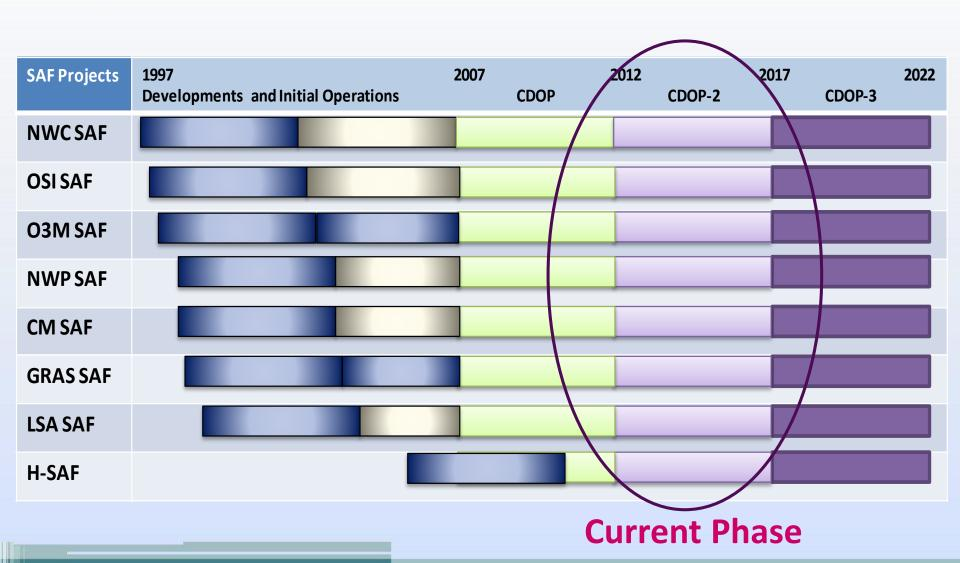


The Context: The SAF Concept





The Context: The SAF Schedule





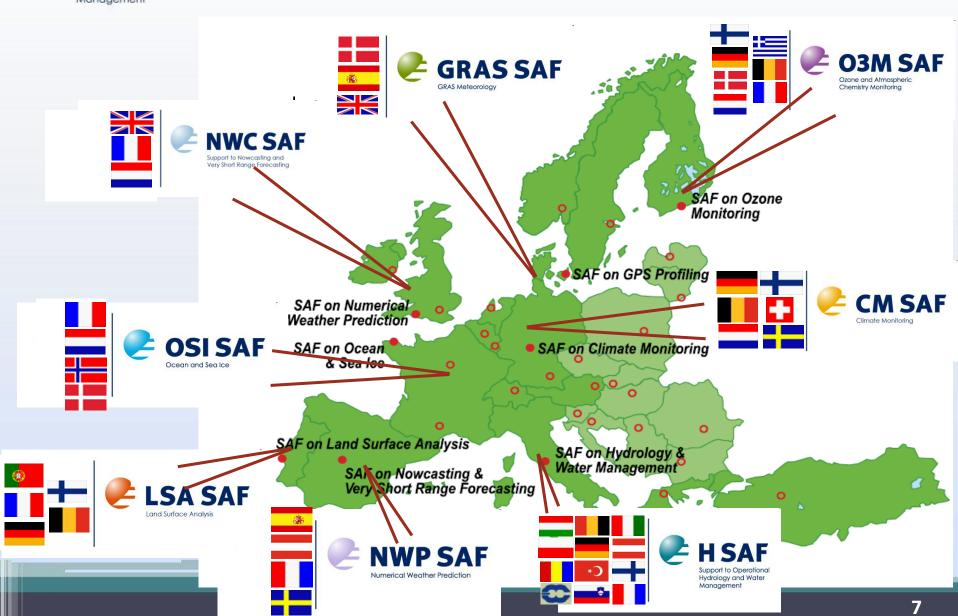
The Context: The SAF Network







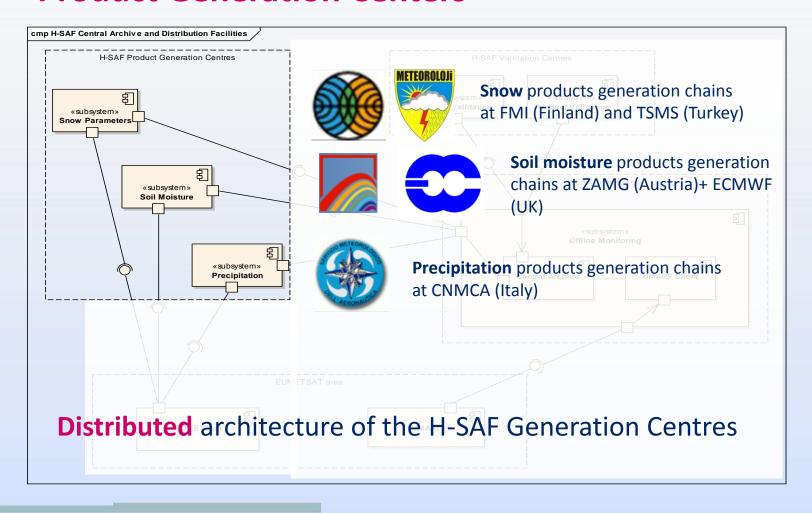
The Context: The SAF Network





H-SAF Architecture

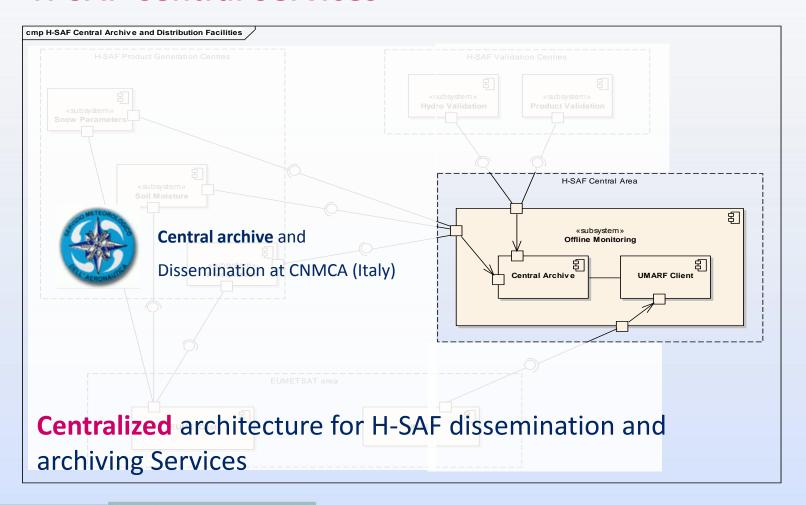
Product Generation Centers





H-SAF Architecture

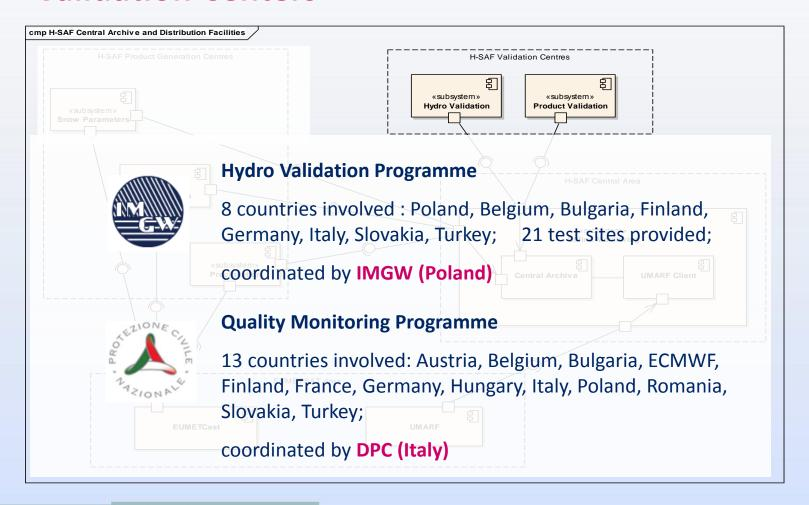
H-SAF Central Services





H-SAF Architecture

Validation Centers





H-SAF Operational Products

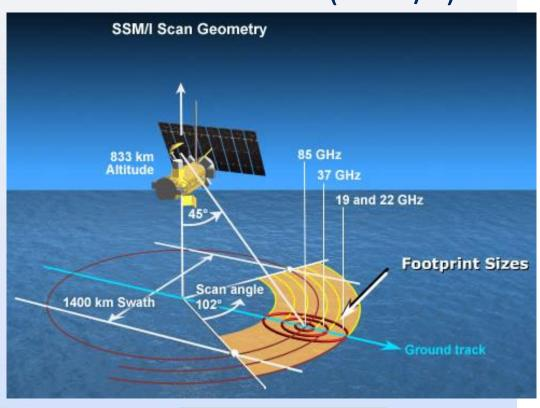
Precipitation Products

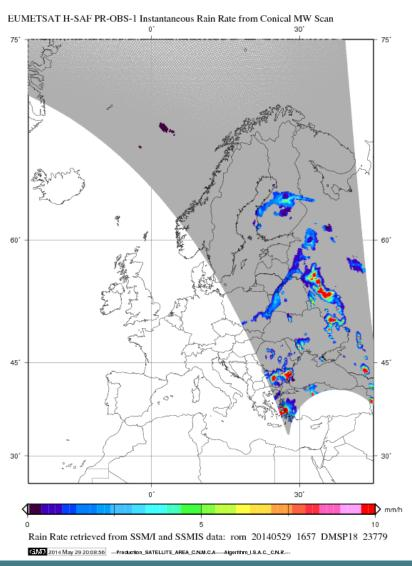
H01 PR-OBS-1	Precipitation rate at ground by MW conical scanners	Operational
H02A PR-OBS-2A	Precipitation rate at ground by MW cross-track scanners	Operational
H03A PR-OBS-3A	Precipitation rate at ground by GEO/IR supported by LEO/MW	Pre- operational
H04A PR-OBS-4A	Precipitation rate at ground by LEO/MW supported by GEO/IR Precipitation rate at ground by LEO/MW supported by operation oper	
H05A PR-OBS-5A	Accumulated precipitation at ground by blended MW and IR	Pre- operational



PR-OBS1 / H01

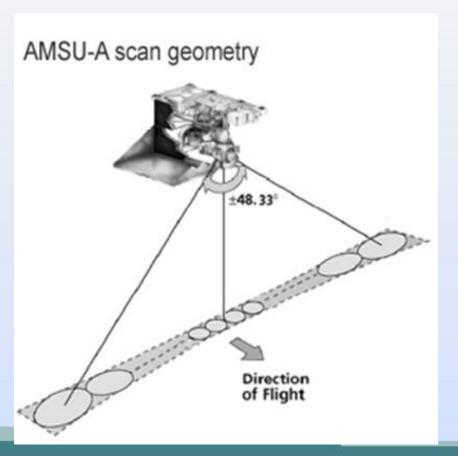
Precipitation from Microwave Conical scan satellite (SSMI/S)

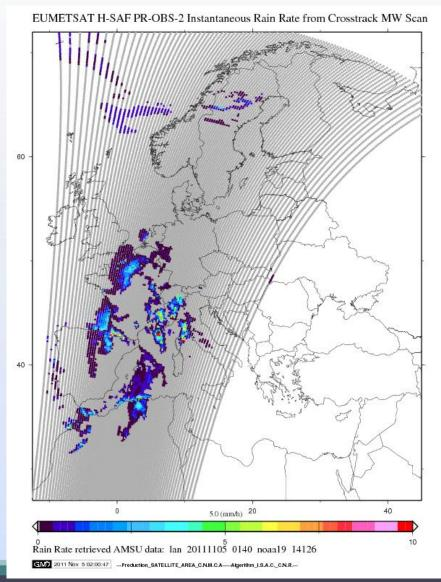






PR-OBS2 / H02
Precipitation from Microwave
Cross scan satellite (AMSU/MHS)

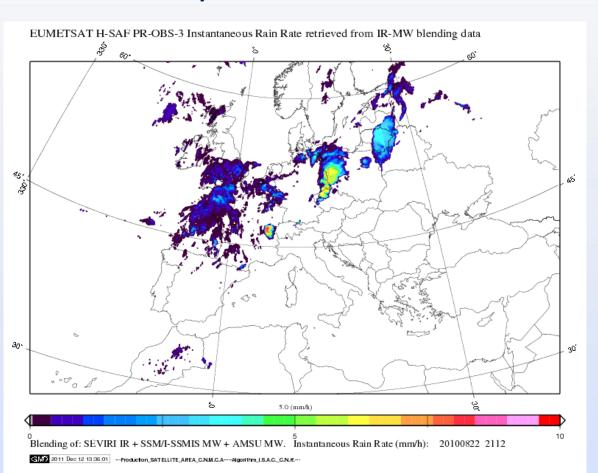






PR-OBS3 / H03

Multi-platform algorithm: **BLENDING**



Technique


The "Rapid Update" tecnique allows to compute instantaneous rain intensities at the ground at the geostationary time-space scale (Turk et al. 2000, Torricella et al. 2007).

It is based on a blended MW-IR technique that correlates, by means of the statistical probability matching, brightness temperatures measured by the IR geostationary sensors and PMW-estimated precipitation rates at the ground.

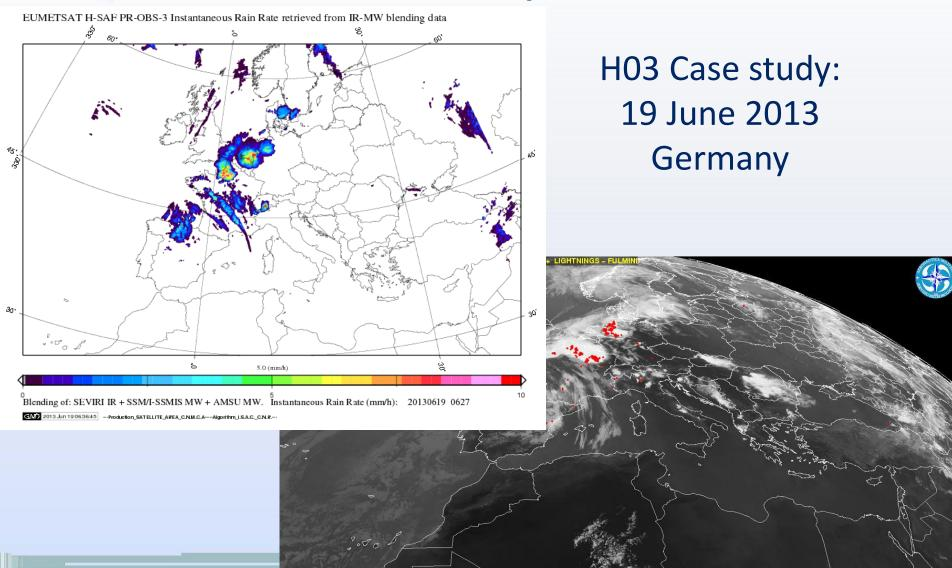


H-SAF Operational Products:

H03 Case study: 11-12 /11/ 2012 Grosseto (Italy)

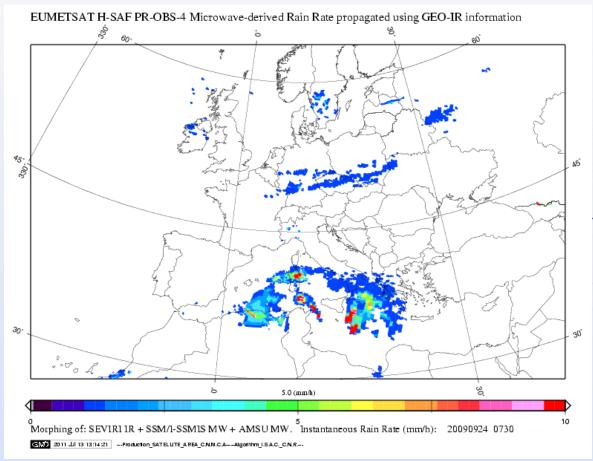








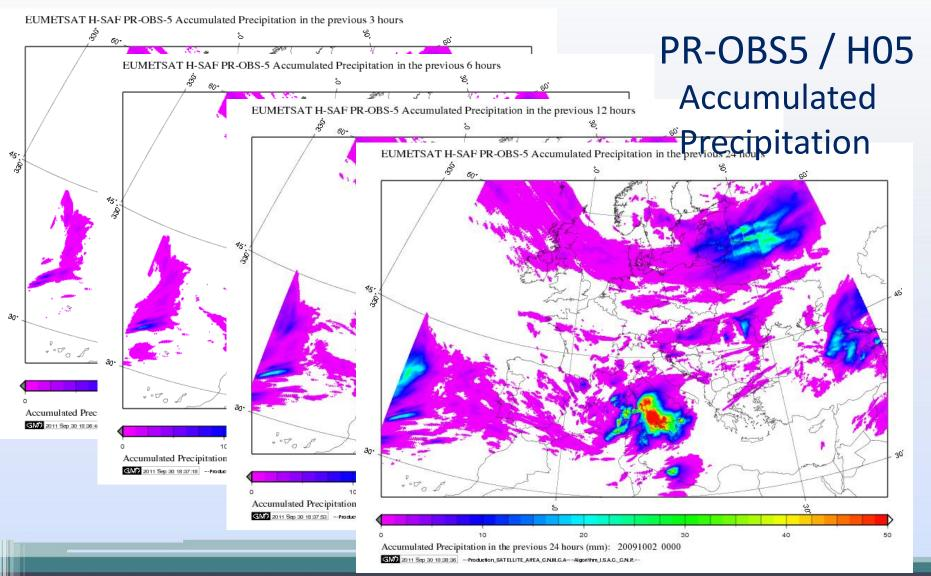
PR-OBS4 / H04 Multi-platform algorithm: MORPHING



Technique

Propagation vector matrices are produced by computing spatial lag correlations over successive images of GEO/IR and then used to propagate the MW-derived precipitation estimates in time and space when updated MW data are unavailable (OFFLINE PRODUCT)







H-SAF Operational Products

Soil Moisture Products

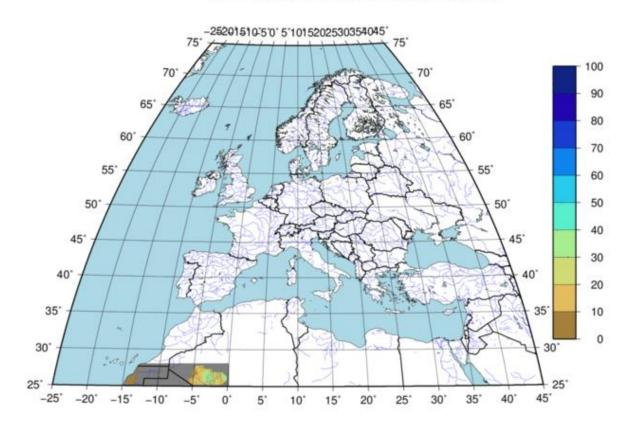
H08 SM-DIS-1	Small-scale surface soil moisture by radar scatterometer [1 km, ASCAT/SAR]	Pre- Operational
H14 PR-OBS-2	Soil Moisture Profile Index in the roots region retrieved by surface wetness scatterometer assimilation method	Operational



SM-DIS-1 / H08

Small-scale surface soil moisture by radar scatterometer [1 km, ASCAT/SAR]

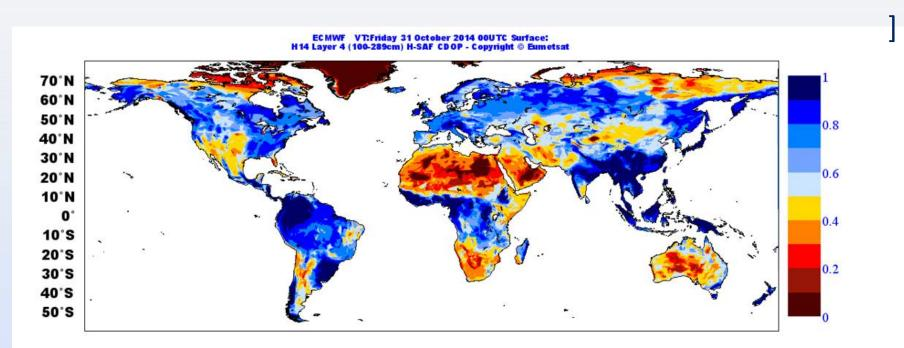






SM-DAS-2 / H14

Soil Moisture Profile Index in the roots region retrieved by surface wetness scatterometer assimilation method






H-SAF Operational Products

Snow Products

H10 PR-OBS-1	Snow detection (snow mask) by VIS/IR radiometry	Operational
H11 PR-OBS-2	Snow status (dry/wet) by MW radiometry	Pre- Operational
H12 PR-OBS-3	Fffective snow cover by VIS/IR radiometry	
H13 PR-OBS-4	Snow water equivalent by MW radiometry	Pre- Operational

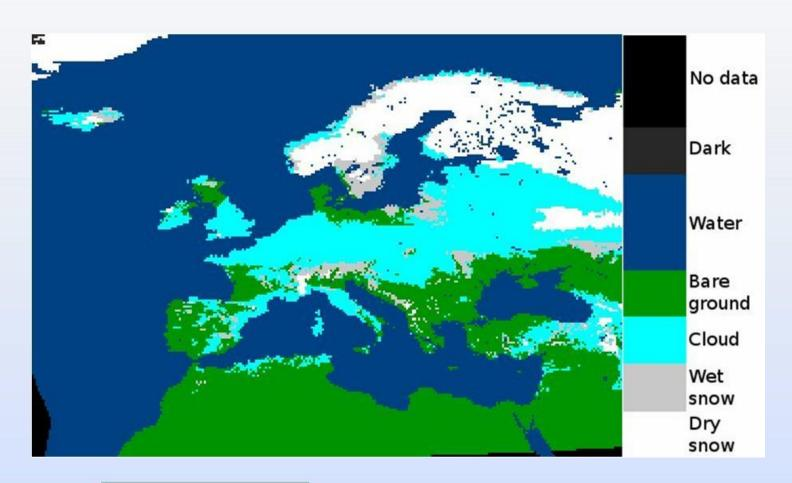


SN-OBS-1 / H10 Snow detection (snow mask) by VIS/IR



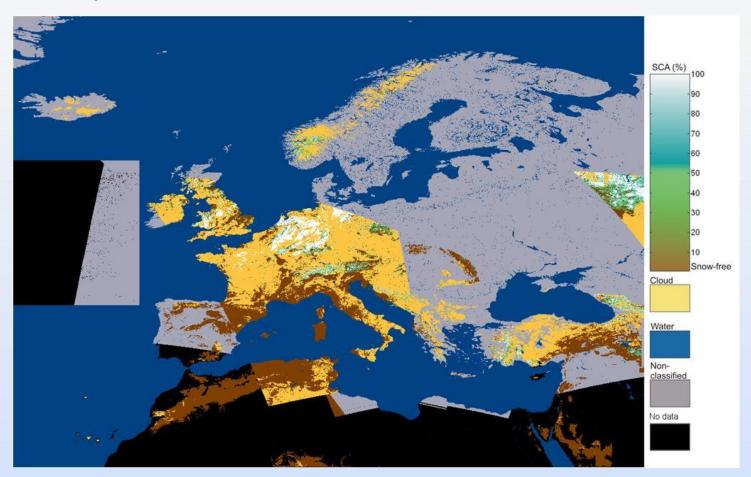


SN-OBS-2 / H11 Snow status (dry/wet) by MW






SN-OBS-3 / H12 Effective snow cover by VIS/IR





SN-OBS-4 / H13 Snow water equivalent by MW





Enlargement to Full Disc

H02B PR-OBS-2B	Precipitation rate at ground by MW cross-track scanners	Algorithms to
H03B PR-OBS-3B	Precipitation rate at ground by GEO/IR supported by LEO/MW	be assessed by end 2014
H04B PR-OBS-4B	Precipitation rate at ground by LEO/MW supported by GEO/IR	Expected Operations in
H05B PR-OBS-5B	Accumulated precipitation at ground by blended MW and IR	2016



New Precipitation Products

H15	Blended SEVIRI Convection area / LEO MW Convective Precipitation	
H17	Precipitation rate at ground by MW conical scanners (GCOM-W1 AMSR2)	Algorithms
H18	Precipitation rate at ground by MW cross-track scanners (Suomi NPP ATMS)	assessment expected in 2015
H19	Rainfall intensity from GMI (GPM- Microwave Imager)	
H20	Rainfall intensity from GMI (GPM - Microwave Imager) [Neural Network] algorithm]	Expected Operations in 2016
H21	High frequency MW delineation of cloud areas with new development of hydrometeors (MHS)	111 2010
H22	Snowfall intensity (MHS)	



MTG-based Products

H40 PR-OBS-3 -FCI	Precipitation rate at ground by GEO/IR supported by LEO/MW and MTG FCI	Algorithms
H41 PR-OBS-4-FCI	Precipitation rate at ground by LEO/MW supported by GEO/IR (with flag for phase) and MTG FCI	assessment expected in 2016
H42 PR-OBS-5-FCI	Accumulated precipitation at ground by blended MW and IR and MTG FCI	Expected
H50 PR-OBS-11	Rainfall intensity from MTG LI	Operations in CDOP3
H43 SN-OBS-0G-FCI	Snow detection (snow mask) by VIS/NIR of MTG FCI	(next phase)



Soil Moisture: Large Scale improvement and Time Series

H16 SM-OBS-3	Large-scale surface soil moisture by radar scatterometer (25 km, ASCAT)	Expected operations in 2015
H02 PR-OBS-2	ASCAT Large-scale surface soil moisture (25 Km) - Time Series	Released as Demonstrational
H03 PR-OBS-3	Soil Wetness Index in the roots region by scatterometer assimilation in a NWP model - Time Series	Expected release in 2016



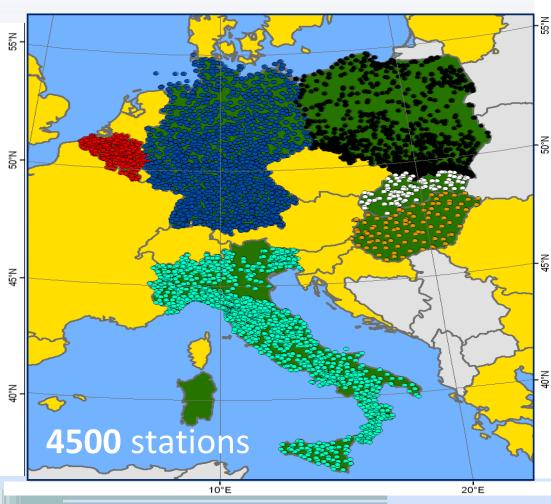
Quality Monitoring and Hydrovalidation Programmes

- ➤ Quality Monitoring Programme provides a continuous assessment of the products quality and performances by evaluating statistical scores and case study analysis on the base of comparison between satellite products and ground data;
- Hydrovalidation Programme provides the impact with hydrological applications by interfacing with hydrological models, performed both through near real time and off-line impact studies



Quality Monitoring Programme

The Raingauge Network

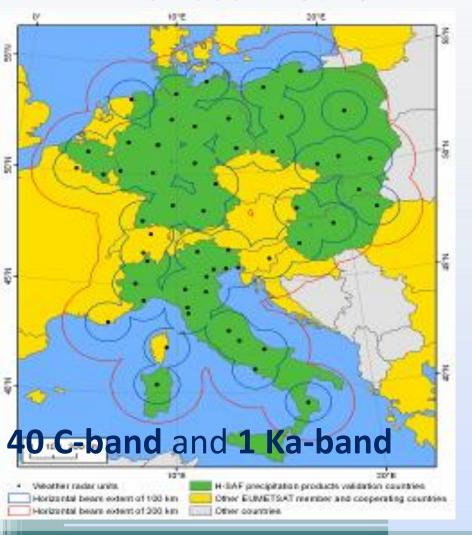


	Data Sources	Raingauges
2	Instrument characteristics	Telemetric and mechanic
	Time domain (near real time/ case studies)	Near real time, case studies
200	Time resolution (15 min, 30 min)	10 – 30 min (telemetric), 3 – 24 h (mechanic)
2	Spatial distribution (whole national territory/ limited area)	Whole national territory
	Number of station	~390 mechanic (RMI) + 12 telemetric (RMI) + 4160 telemetric (SETHY)
2 24	Operational/ for research only	Operational (RMI) + research (other networks)
	Data quality check	Telemetric: automatically checked / mechanic: autom. + manually checked



Quality Monitoring Programme

The Radar Network



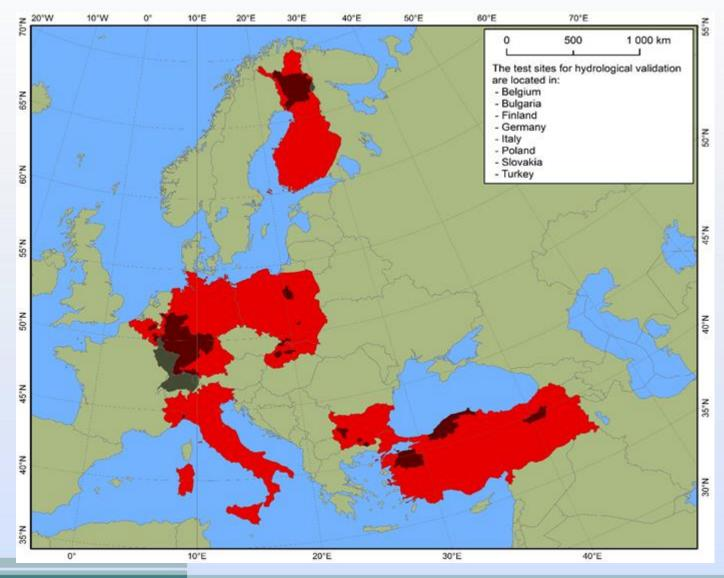
Data Sources	Radars
Instrument characteristics	Beam width ~1°, max range ~150 Km, 250m, C-band, single polarization, Doppler polarimetric
Time domain	Near real time/ case studies
Time resolution	5 min, 15 min, 30 min, 1h, 24h
Spatial distribution	Whole national territory
Number of station	40 C-band +1 Ka-band





Hydrovalidation Programme

The Test Sites





Central Services - Archiving

H-SAF Products are **centrally collected** by NRT ingestion from peripherals to Central Site at CNMCA.

NRT availability requirement guaranteed to end users.

Products are maintained in two different storage areas:

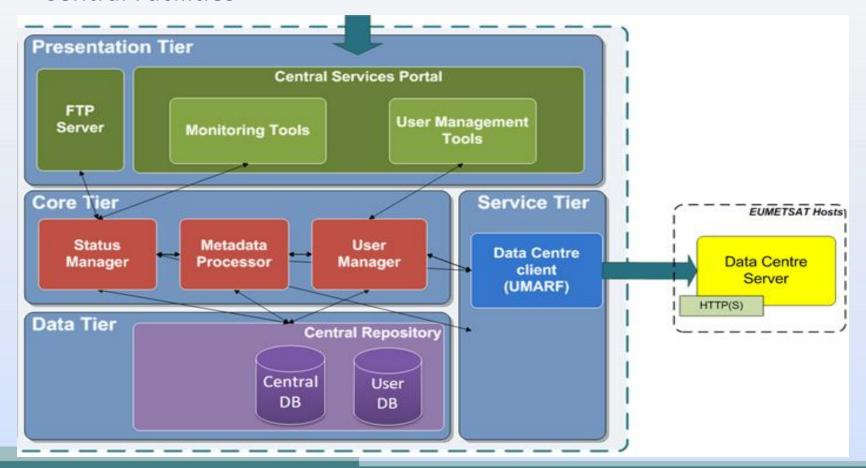
- ➤ On-line archive: Latest 60 days of production constantly available (24 / 7). Immediate access to selected items, for registered users.
- ➤ Off-line archive: Entire production since the beginning of H-SAF operations. Items available through Order Management system, made available on demand in a FTP area for a limited temporal window



Central Services - Dissemination

Dissemination of products foresees use of both **EUMETSAT Data Delivery Service (EUMETCast)** and **ftp dedicated server** by H-SAF

Central Facilities





Central Services – Operations Monitoring Tools

Automatic tools at Central Site continuously monitors: **production**, **ingestion** and **dissemination**

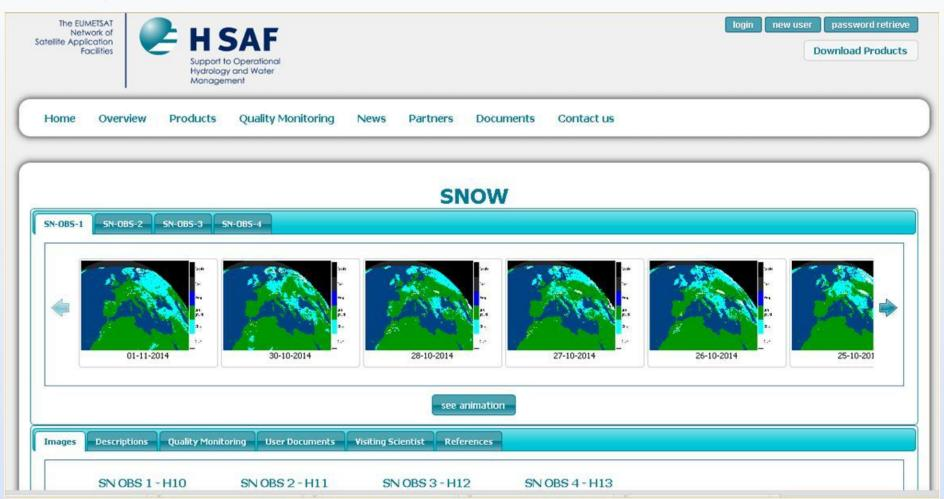
Main functionalities of monitoring:

- Central Ingestion of products coming from distributed production centers
- Product chains status
- > EUMETCast broadcasting status
- User registration
- Product performances

Alerting messages in case of anomalies.



User Services – Website

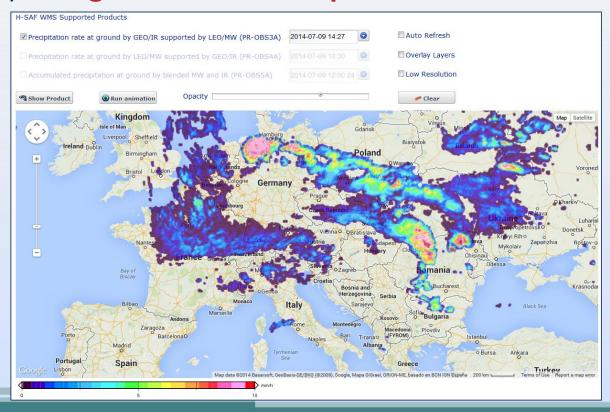


hsaf.meteoam.it



User Services – Map Tool

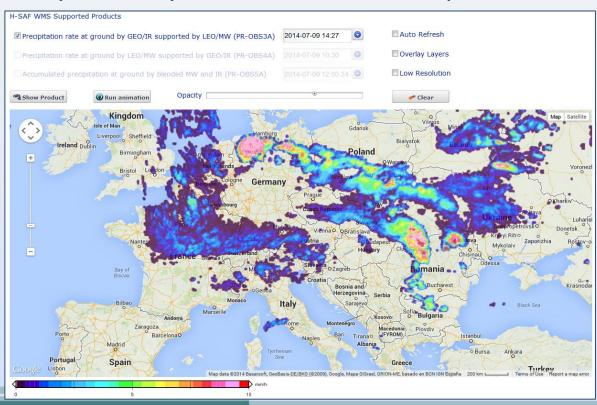
The **Map Tool** is a web application that provides an easy to use tool - you only need a web browser and a good internet connection - to display a set of precipitation products (H03, H04 and H05) on a **georeferenced map**.





User Services – Map Tool

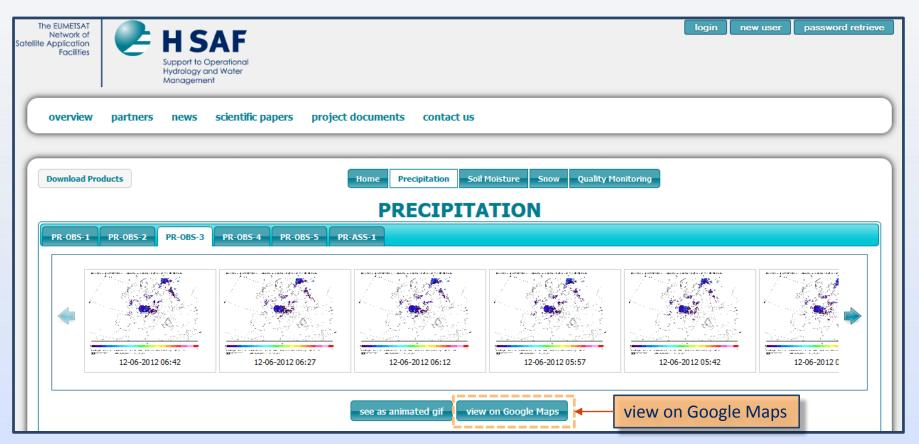
The **MAP Tool** is also an operational tool that allows users to monitor the current status of rainfall on the ground (H03, H04) or the status of the accumulated precipitation (H05), updating automatically the map with the last H-SAF product available.

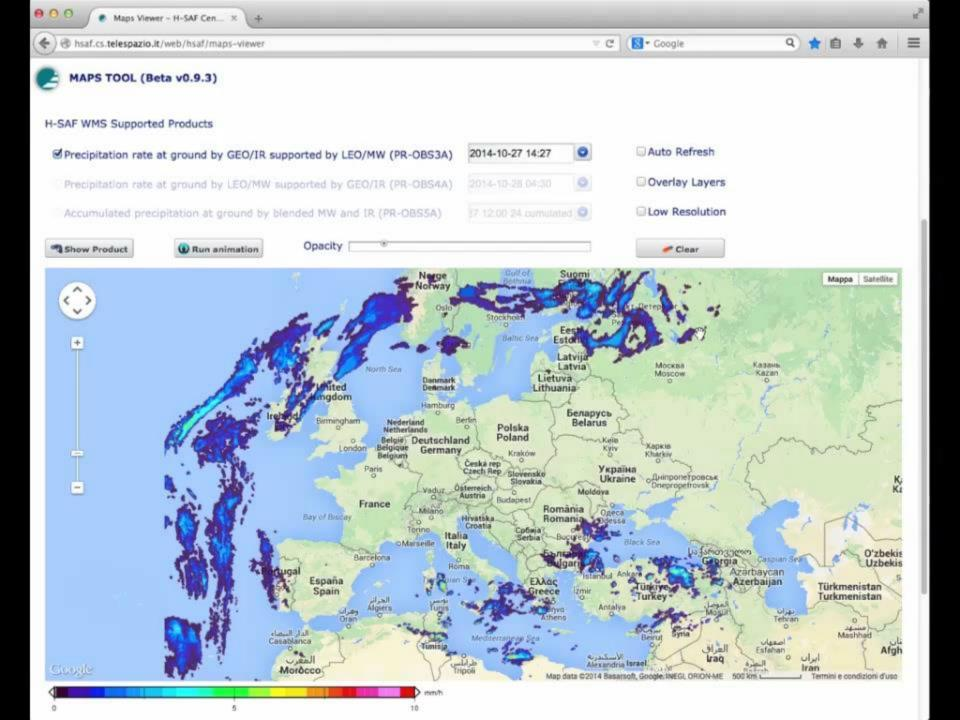




User Services – Map Tool

The **MAP Tool** can be reached from the official website of HSAF hsaf.meteoam.it after registration.







Thank you for your attention