# MEMORANDUI

On the contribution of lakes in predicting near-surface temperature in a global weather forecasting model

G. Balsamo, R. Salgado<sup>(2)</sup>, E. Dutra<sup>(1,3)</sup>, S. Boussetta<sup>(1)</sup>, T. Stockdale<sup>(1)</sup> and M. Potes<sup>(2)</sup>

Research Department

September 2011

(1) ECMWF

(2) Centro de Geofísica de Évora, University of Évora, Évora, Portugal
(3) Centro de Geofísica da Universidade de Lisboa, Portugal

Also submitted to Tellus, Series A, Lake Special Issue

This paper has not been published and should be regarded as an Internal Report from ECMWF.

Permission to quote from it should be obtained from the ECMWF.



European Centre for Medium-Range Weather Forecasts Europäisches Zentrum für mittelfristige Wettervorhersage Centre européen pour les prévisions météorologiques à moyen Series: ECMWF Technical Memoranda

A full list of ECMWF Publications can be found on our web site under:

http://www.ecmwf.int/publications/

Contact: library@ecmwf.int

© Copyright 2011

European Centre for Medium Range Weather Forecasts Shinfield Park, Reading, Berkshire RG2 9AX, England

Literary and scientific copyrights belong to ECMWF and are reserved in all countries. This publication is not to be reprinted or translated in whole or in part without the written permission of the Director General. Appropriate non-commercial use will normally be granted under the condition that reference is made to ECMWF.

The information within this publication is given in good faith and considered to be true, but ECMWF accepts no liability for error, omission and for loss or damage arising from its use.



### **Abstract**

The impact of lakes in numerical weather prediction is investigated in a set of global simulations performed with the ECMWF Integrated Forecasting System (IFS). A Fresh shallow-water Lake model (FLake) is introduced allowing the coupling of both resolved and sub-grid lakes (those that occupy less than 50% of a grid-box) to the IFS atmospheric model. Global fields for the lake ancillary conditions (namely lake cover and lake depth), as well as initial conditions for the lake physical state, have been derived in order to initialize the forecast experiments. The procedure for initialising the lake variables is described and verified with particular emphasis on the importance of surface water temperature and freezing conditions. The response of short-range near surface temperature to the representation of lakes is examined in a set of forecast experiments covering one full year. It is shown that the impact of sub-grid lakes is beneficial, reducing forecast error over Northern territories of Canada and over Scandinavia particularly in spring and summer seasons. This is mainly attributed to the lake thermal effect, which delays the temperature response to seasonal radiation forcing.

# 1 Introduction

Lakes are an important component of the land surface, influencing local to regional weather. Their characteristics differ substantially from the surrounding land primarily due to the different albedo, roughness, and heat capacity. However, until recently they have been neglected in most numerical weather prediction (NWP) models. Dutra et al. (2010a) showed that the representation of lakes in a land surface model leads to changes in the variation of surface energy storage, and changes in the partitioning of surface energy fluxes in high latitude and equatorial regions, respectively. On a regional scale, Samuelsson et al. (2010) found that the presence of lakes induces a warming on the European climate for all seasons. The greatest impact was found during autumn and winter over southern Finland and western Russia where the warming exceeds 1 °C locally. An observational study by Rouse et al. (2005) also found that high-latitude lakes strongly enhance evapotranspiration when added to a landscape, especially during autumn when the vertical temperature and humidity gradients are larger.

In this study, the Fresh-water Lake model FLake (Mironov et al. 2010) is investigated for a future implementation in the Integrated Forecasting System (ECMWF, 2011) at the European Centre for Medium-range Weather Forecasts. FLake predicts the vertical temperature structure and mixing conditions in lakes of various depths (up to about 60 m) on time scales from a few hours to a few years. FLake was adopted in the operational regional weather forecast of the German weather service and in research at several meteorological services across Europe including Météo-France (Salgado and Le Moigne et al. 2010), UK Met Office (Rooney et al 2010), and Swedish Meteorological and Hydrological Institute (Samuelson, 2010). The performance of FLake was evaluated on several lakes and compared with other more sophisticated schemes during the Lake Model Intercomparison Project (Lake-MIP, Stepanenko et al. 2010). In the outcome of the intercomparison, FLake proved to consistently simulate lake water surface temperatures, with good agreement with observations and comparable skill to the other schemes.



The impact of lake representation in the IFS is assessed by a set of deterministic weather forecasts with the lake scheme FLake activated. Special attention is given to the role of the lake-induced thermal inertia in controlling near surface temperature. The methods used to initialize the lake model and verify the quality of the main initial conditions are reported in the next section. Section three presents a brief overview of the simulations setup followed by a discussion of the forecast sensitivity experiments. The last section gives the main conclusions of the study along with an outlook of future work needed for the fully operational implementation of FLake within the IFS.

# 2 Methods and datasets

### 2.1 Lakes in IFS

FLake is suitable for NWP and climate modelling due to its low computational cost. It is based on a two-layer parametric representation of the time evolving temperature profile and on the integral budgets of heat and kinetic energy. The structure of the stratified layer between the upper mixed-layer and the lake bottom, the thermocline, is described using the concept of self-similarity (assumed shape) of the temperature-depth curve. The same concept is used to describe the temperature structure of the lake ice. A new lake tile (unit land cover characteristic) based on FLake has been introduced in the IFS land surface scheme, HTESSEL [Hydrology Tiled ECMWF Scheme for Surface Exchanges over Land, Balsamo et al. (2009)] for research purposes and has been validated in global offline simulations (Dutra et al., 2010a; Balsamo et al., 2010). In the IFS implementation of FLake the surface fluxes of heat, moisture and momentum are computed by the HTESSEL routines. For the time being, no snow over lakes is allowed and the lake bottom sediment interaction with the water column above is not represented. The prognostic variables included in FLake are: mixed-layer temperature, mixed-layer depth, bottom temperature, mean temperature of the water column, shape factor (with respect to the temperature profile in the thermocline), temperature at the ice upper surface, and ice thickness. There is no water balance equation; the lake depth and the lake surface area (or fractional cover) are kept constant in time and therefore are solely input to the model.

# 2.2 Ancillary conditions for lakes

By ancillary conditions (or external parameters) it is meant the set of constant spatial fields needed to characterize the lakes. In the current version of FLake within the IFS there are two external parameters considered, lake cover and lake depth. The procedure to obtain the fields is described below. Knowledge of sediment and of the extinction coefficient of light in the water of lake would also be valuable ancillary conditions but this information is largely unavailable and uncertain at the global scale and fixed values are therefore adopted (3.0 m-1, for the extinction coefficient).

### 2.2.1 Lake cover

The lake cover is provided by US Department of Agriculture - Global Land Cover Characteristics (GLCC) data (Loveland et al. 2000), at a nominal resolution of 1 km. The data provides for each pixel the fraction (0-1) covered by lakes. The lake cover used in the simulations is shown in Figure 1 for the Northern Hemisphere and for lakes that occupy more than 1% of the grid-box.



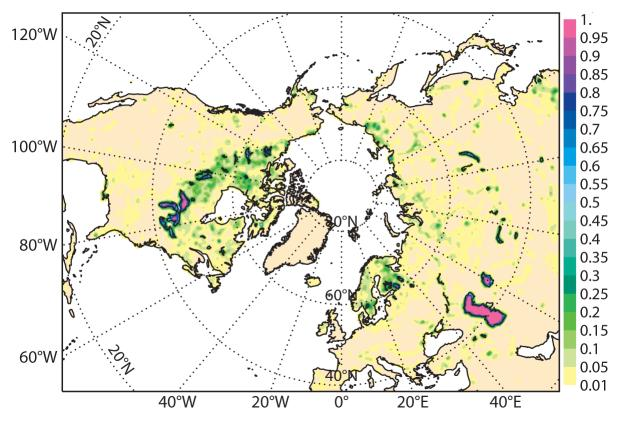


Figure 1: Lake cover fraction as provided by the GLCC land-cover map.

### 2.2.2 Lake depth

Lake depth is a crucial field controlling the water body thermal capacity, as demonstrated by several authors (e.g. Kourzeneva and Braslavsky, 2005; Balsamo et al. 2010; Dutra et al. 2010a). This variable is only available for a few lakes and it represents a real challenge for remote sensing. Additionally, lake water surfaces are not constant, and in some cases a pronounced seasonal cycle can be observed, however this is neglected in this study. A compilation of available lake depth data has been provided by Kourzeneva et al. (2010). The processing steps in order to produce a global continuous field can be summarized in: (a) data were aggregated to a 5 arc-minute resolution global grid with (b) a default value of 25 m assumed in all the inland grid points where there was no information. Moreover (c) a minimum value of 1m was set. Although no maximum value was set at the global grid, a limit value of 60 m is presently assumed in model runs, as FLake is a shallow water model that has no representation of the hypolimnion, a third layer usually present between the thermocline and the bottom of deep lakes. The limit value of 60m is based on the results of Perroud et al. (2009) on the lake Geneva. The depth of the Caspian Sea was included in global map, using data from a 4 km resolution digitalized bathymetry available from Cavaleri (2008, pers. comm.). In addition, the Ocean bathymetry from ETOPO1 was merged in order to test the behaviour of the FLake model over coastal regions. It should be noted that the effect of salinity is not currently taken into account in the Flake. The resulting global bathymetry is shown in Figure 2 for the Northern Hemisphere for all surface points (where no lakes are present or no relevant lake depth information is available the depth is fixed to 25m).



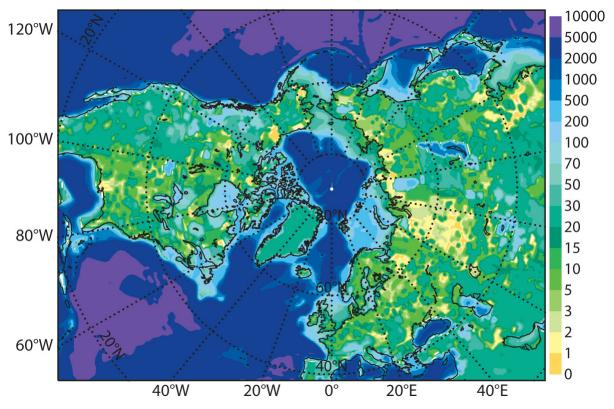


Figure 2: Global lake and oceans bathymetry (merged-product described in the text).

## 2.3 Initial conditions for lakes

The setup of initial conditions needed to initialize the IFS deterministic forecast is normally derived from re-analysis, data assimilation, or previous forecasts. However, lakes constitute a new modelling component, with a set of new prognostic variables (mixed layer temperature and depth, bottom and average temperature, shape factor and lake ice temperature and depth).

A straightforward procedure would be to initialize the model with physically reasonable fields and allow for a long spin up (depending on the lake depth, months to years might be necessary to reach an equilibrium state). However, this is not an option due to the high computational cost of long-term atmospheric integrations. In this study we use initial conditions derived from a model-based climatology of lake prognostic fields. This was achieved by carrying out a long-term offline simulation of the land surface scheme forced by the ECMWF re-analysis ERA-Interim (Dee et al. 2011). This procedure has been applied and described for the offline validation of FLake within the IFS land surface component (Dutra et al. 2010a) on which the current study is based.

# 2.3.1 "Lake-planet" experiments

Lake simulations driven by ERA-Interim meteorological forcing have been realized with a configuration named "lake-planet". This consists in assuming each surface grid-box is entirely covered by a lake with the specified lake depth from the merged bathymetry product. The advantage of this configuration is that it obtains continuous fields at the water-land interface allowing a simpler



interpolation of the simulation output and independence from the lake cover dataset (which as previously mentioned can be subject to updates). The lake-planet experiment consists of a 21 years off-line run (1989-2009) of the FLake model driven by ERA-Interim 3- hourly atmospheric forcing. The ECMWF N128 Gaussian grid was adopted, which has a resolution of about 80 km. The continuity of lake-planet fields permits spatial interpolation of the model-climatology onto different target grids (e.g. a higher resolution grid), via standard bi-linear procedures. The lake-planet starts on 1st January 1989 after a 10-year spin-up run performed on the 1989-1999 forcing, which is not used in the analysis.

In Figure 3 and 4 the climatology (1989-2009) obtained is presented, respectively for the lake mixed-layer temperature and the lake ice depth and for the four seasons. The other prognostic variables (mentioned in section 2.1) that are needed for the lake initial conditions are taken from the same lake-planet simulations, however a direct verification is not possible, except for a very limited number of instrumented lakes.

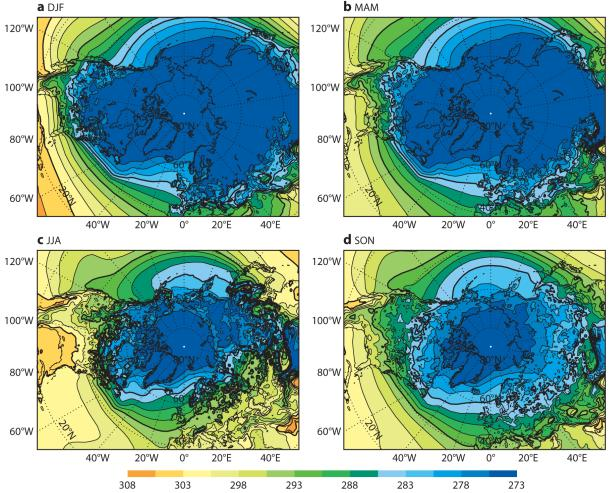


Figure 3: Climatological lake mixed-layer temperature [in K] in (a) winter (DJF), (b) spring (MAM), (c) summer (JJA), (d) autumn (SON) seasons as generated by the lake-planet simulations (1989-2009).



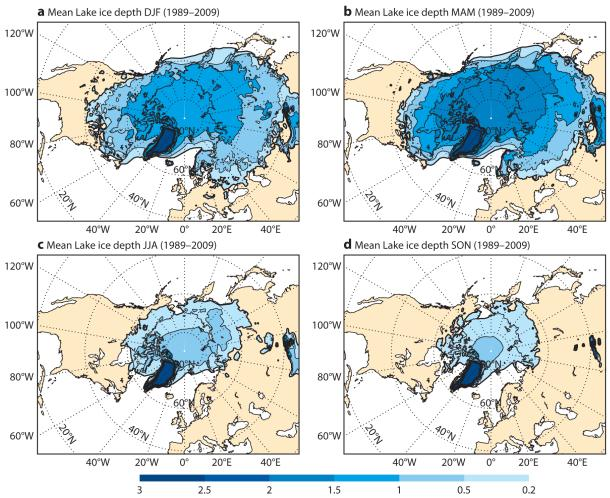


Figure 4: Climatological lake ice depth [in m] in (a) winter (DJF), (b) spring (MAM), (c) summer (JJA), (d) autumn (SON) seasons as generated by the lake-planet simulations (1989-2009).

# 2.3.2 Verification of lake model output

Two main verification dataset have been considered in order to check the accuracy of the FLake simulations. For the lake temperature the MODIS Terra/Aqua satellite-based global composite was used. This is based on the Level 3 Mapped Thermal IR sea surface temperature (SST) product, which senses the sea/lake water surface temperature. The SST data since 2001 are available from <a href="http://oceancolor.gsfc.nasa.gov/">http://oceancolor.gsfc.nasa.gov/</a>, at a resolution of about 4 km.

The period between 2001 and 2008 is considered for validation of the simulation. The comparison between the lake-planet lake temperature simulations and the MODIS lake temperatures is shown in Figure 5 in terms of annual mean values. Only points with more than 80% valid values in MODIS data are considered. The results indicate a largely unbiased simulation over the lakes that are considered (those occupying more than 10% of the grid-box). The largest differences between lake-planet and MODIS are found over the Caspian and the Southern regions of the North-American Great Lakes



(positive bias) and over Norwegian lakes (negative bias), consistently with the FLake intrinsic limitations over deep waters [not shown]. The lake temperature simulations largely reproduce, in terms of skill, the results obtained by Dutra et al. (2010a).

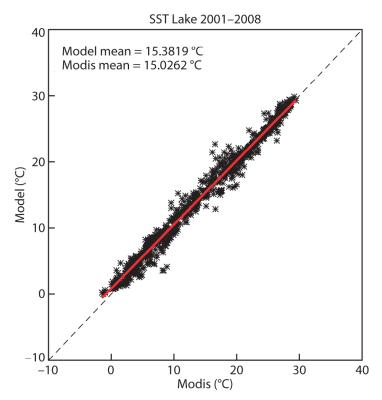


Figure 5: Comparison between the lake-planet mixed-layer temperature simulations and the MODIS LST over the period 2001-2008 over grid points where the model lake fraction is greater than 10%.

The Interactive Multisensor Snow and Ice Mapping System (IMS) (Helfrich et al. 2007) was used to validate the ice formation and break-up dates in the lake-planet simulations. The comparison of the lake-planet model output with the IMS product is provided in Figure 6. Several ice-depth thresholds have been tested to investigate the best match to the satellite information. It should be noted that the satellite detection threshold is largely unknown. Considering an ice-depth of 20 cm as detection threshold to compare with the satellite estimate (which detects only ice presence), the model shows on average an anticipation of about 9-day for the ice formation date and a delay of about 1-day for the ice break-up date. An overall 10-day bias in ice duration is comparable to errors for snow duration over land (e.g. Dutra et al. 2010b). Therefore these results are considered satisfactory given the simplified assumptions used in the ice modelling with FLake (see Mironov et al., 2010, for details on the ice scheme). However they highlight the importance of assimilating ice data for a NWP operational use.



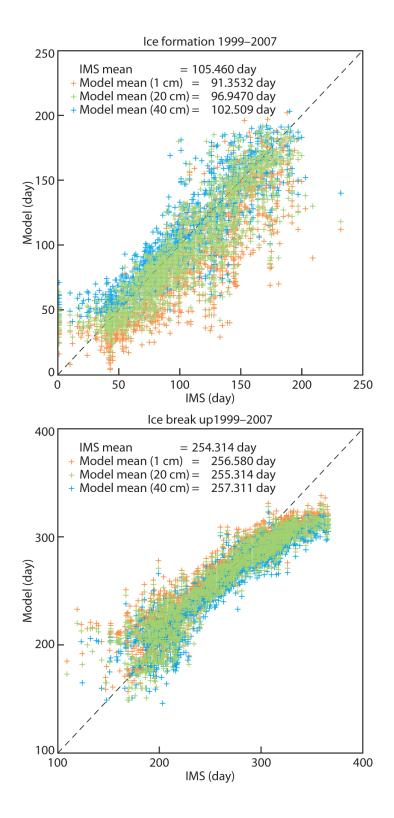


Figure 6: Comparison between the lake-planet ice simulation and IMS lake ice product: (a) ice formation day, and (b) ice break-up day for three model ice-depth thresholds (1, 20 40 cm).



# **3** Forecast sensitivity experiments

Sets of 10-day forecasts covering one full year have been performed at TL399 spectral resolution (~ 50 km horizontal resolution) with the operational IFS (model version Cy36r3). Two experiments were performed with (LAKE) and without (NOLAKE) FLake activated. Forecasts are run 10 days apart to cover the period between the 1 January to 31 December 2008 (37 forecasts per experiment). In the NOLAKE experiment, sub-grid lakes are treated as land only and resolved lakes are treated as ocean points with initial conditions (surface temperature) provided by a surface temperature monthly climatology lagged by 1-month (to represent a typical time-scale of thermal inertia).

There are two exceptions, where near-real-time data are used for specifying initial conditions: the Caspian Sea, monitored by the UK Met Office SST product (OSTIA, Stark et al. 2007), and the US Great lakes, covered by the National Centers for Environmental Prediction (NCEP) daily Real-Time Global SST product (RTG, Gemmill et al. 2007).

The effect of the model on near-surface temperature is evaluated for short-term (48-hour) forecasts. In the following discussion the 2-metre temperature (T2m) sensitivity is defined as the mean difference of LAKE compared to NOLAKE for the 48h forecast lead-time. Additionally, the T2m impact is defined as the mean absolute error difference between the two experiment differences with respect to the operational analysis. The 48h forecast lead-time was chosen as representative of the typical shortrange NWP. The T2m sensitivity assesses the impact of the LAKE versus NOLAKE representation in IFS indicating whether a warming or a cooling is produced. On the other hand, the T2m impact evaluates the skill of forecasts when lakes are taken into account. In Figure 7 the T2m sensitivity shows a mixture of warming and cooling signals in winter, with a similar situation in autumn. The clear autumn warming signal over Finland is very likely to be directly due to the lakes; the winter cooling signal to the east of the Great Lakes has a less obvious physical cause, and is likely due to initial conditions and ice modelling. In spring and summer (Figure 8) the cooling effect is more pronounced. This is due to the fact that the incoming radiation is stored in the lake (with a relatively small impact on surface temperature) rather than being used to warm the atmosphere. The heat stored during spring and summer (that resulted in an atmospheric cooling), is then released during autumn (leading to a warming of the near surface atmosphere). An additional cooling mechanism is that lakes can release more latent heat than dry land, resulting in lower near-surface temperatures. This is not a storage effect, and can give an overall cooling when averaged through the year. Because the results shown are simply biases after 48h, there is no requirement for consistency in heat balances in any case.

Figures 9 and 10 evaluate whether the temperature effects show beneficial results verified using the ECMWF T2m analysis (which is based on observations from the SYNOP [synoptic observation report] and METAR, [meteorological aviation report] ground based networks) as "ground-truth" and calculating the Mean Absolute Error difference between the LAKE and NOLAKE forecasts.



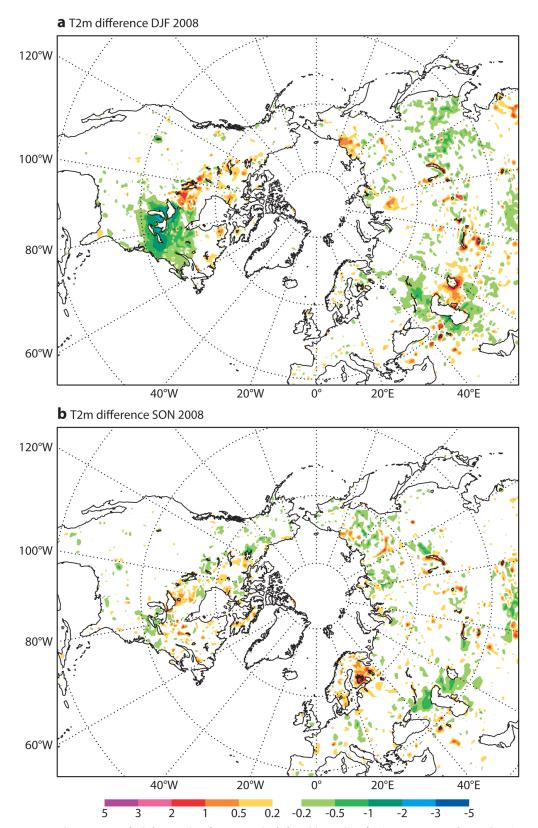


Figure 7: Sensitivity of 48-hour T2m forecasts (valid at 00 UTC) of LAKE compared to NO-LAKE for (a) winter (DJF) and (b) autumn (SON). Negative values indicate cooling.



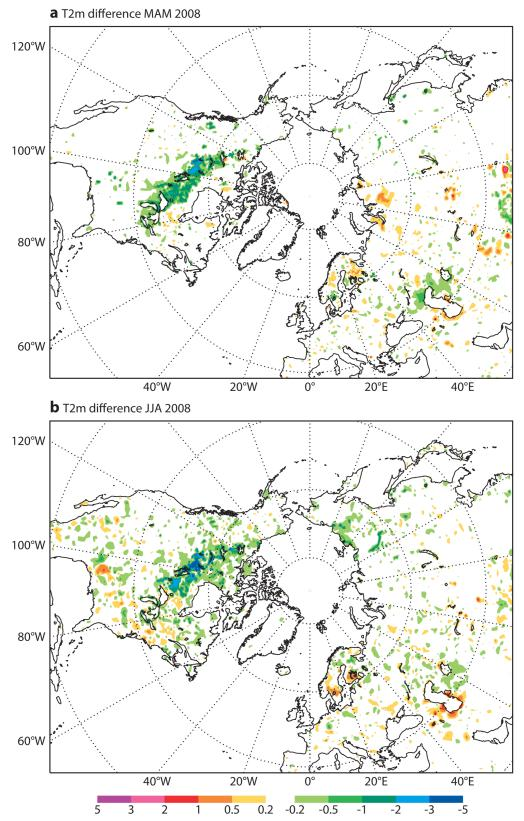


Figure 8: As in Figure 7 but for (a) spring (MAM) and (b) summer (JJA)..



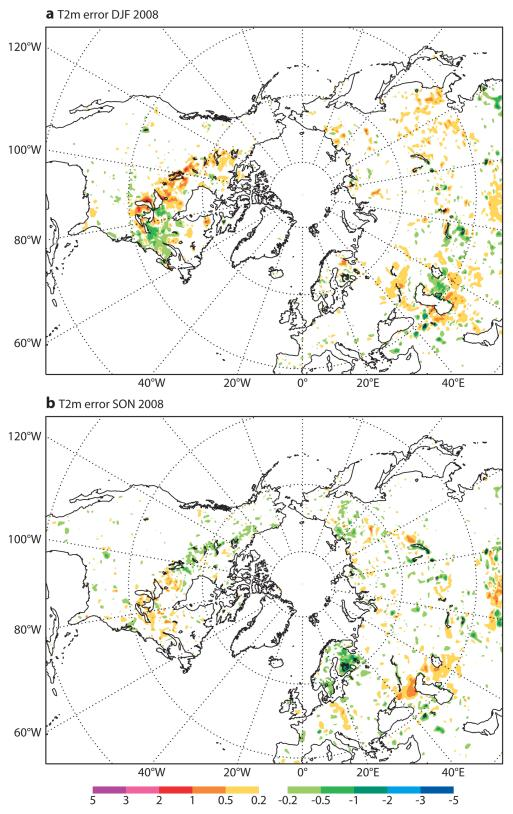


Figure 9: Impact on 48-hour T2m forecasts (valid at 00 UTC) of LAKE compared to NOLAKE, verified against the ECMWF T2m analysis: Mean Absolute Error difference for (a) winter (DJF) and (b) autumn (SON). Negative values indicate an improvement (MAE reduction).



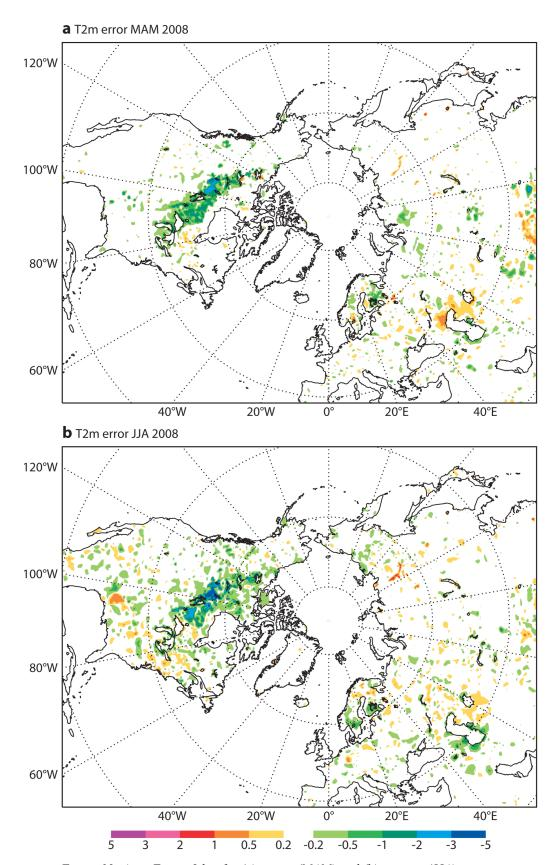


Figure 10: As in Figure 9 but for (a) spring (MAM) and (b) summer (JJA).



The results for winter indicate that the North American dipole highlighted by the sensitivity deteriorates the T2m temperature forecasts over central Canada while it improves them in the eastern sector. This might be due to the difficulties in defining the lake ice initial conditions as illustrated in section 3, and especially considering the choice of climatological initial conditions.

In Autumn the impact is milder, however a clear improvement can be noticed over Scandinavia (with a MAE reduction between 0.5 and 1 K). A marked positive impact is obtained in spring and summer particularly over the North American lakes region and the European large lakes areas. These results probably reflect the better performance of the lake model in predicting the surface temperatures in summer, comparing to winter season when lake ice predictions are controlling the impact on the atmosphere. Overall the impact is positive and shows encouraging results for operational applications.

# 4 Summary and Outlook

The sensitivity and impact coming from the introduction of lakes in the Integrated Forecasting System at ECMWF is analysed. Results show that the introduction of lakes in the IFS produces a delay in seasonal evolution of temperature with a cooling in spring and summer and a warming in autumn. Several preparatory steps needed to introduce this new component into the IFS are presented and discussed, particularly concerning the ancillary and the initial conditions for the new lake variables. The forecasts considering lakes-atmosphere interaction show a non-negligible signal in near-surface temperature, as a consequence of the lake thermal inertia. Winter impact is shown to be detrimental over a portion of lakes subject to freezing, most probably as a result of initial conditions errors. Near-surface temperatures in spring and summer seasons are instead largely improved, consistent with the results obtained in offline simulations.

The current analysis is limited to the thermal effects, thus dynamical aspects related to momentum or precipitation have been excluded and a more detailed analysis of the effect on the diurnal cycle should be included in future studies. The well-known winter lake effect (e.g. Laird et al. 2009) might also be improved with the adoption of interactive lakes, but the current results suggest that initial conditions will play a major role. Caveats of the current implementation are mainly related to the use of a model-based climatological initial condition, while the use of data from the correct year and, where available (e.g. Caspian Sea and US Great Lakes), the use of lake observations for both temperature and ice conditions, should be considered in future studies and for an operational implementation of lakes in the daily weather forecasts. The lake depth may also be responsible for part of the errors and an improved dataset will enhance the possibility to better simulate the lake heat storage capacity.

### Acknowledgments

The National Snow and Ice Data Center is acknowledged for providing the IMS sea-ice cover data. We are grateful to Anton Beljaars for encouragement and helpful comments on the manuscript. Rob Hine, Anabel Bowen, and Els Kooij-Connally are acknowledged for improving editorial aspects. The work of Rui Salgado was partially supported by the Portuguese FCT trough project PTDC/CLI/73814/2006 and by the ECMWF.



### References

- Balsamo, G., E. Dutra, V. M. Stepanenko, P. Viterbo, P. M. A. Miranda, and D. Mironov, 2010. Deriving an effective lake depth from satellite lake surface temperature data: a feasibility study with MODIS data, *Boreal Env. Res.*, **15**(2), 178-190.
- Balsamo, G., P. Viterbo, A. Beljaars, B. Van den Hurk, A. K. Betts, and K. Scipal, 2009. A revised hydrology for the ECMWF model: Verification from field site to terrestrial water storage and impact in the Integrated Forecast System, *J. Hydrometeor.*, **10**(3), 623-643 doi: 610.1175/2008JHM1068.1171.
- Dee, D. P., S. M. Uppala, A. J. Simmons, P. Berrisford, P. Poli, S. Kobayashi, U. Andrae, M. A. Balmaseda, G. Balsamo, P. Bauer, P. Bechtold, A. C. M. Beljaars, L. van de Berg, J. Bidlot, N. Bormann, C. Delsol, R. Dragani, M. Fuentes, A. J. Geer, L. Haimberger, S. B. Healy, H. Hersbach, E. V. Hólm, L. Isaksen, P. Kållberg, M. Koehler, M. Matricardi, A. P. McNally, B. M. Monge-Sanz, J.-J. Morcrette, B.-K. Park, C. Peubey, P. de Rosnay, C. Tavolato, J.-N. Thépaut, F. Vitart, 2011. The ERA-Interim reanalysis: configuration and performance of the data assimilation system, *Quart. J. Roy. Meteor. Soc.*, 137(656), 553-597, doi: 10.1002/qj.828.
- Dutra, E., V.M. Stepanenko, G. Balsamo, P. Viterbo, P.M. Miranda, D. Mironov, C. Schaer, 2010a. An offline study of the impact of lakes on the performance of the ECMWF surface scheme, *Boreal Env. Res.* **15**,100-112.,
- Dutra, E., G. Balsamo, P. Viterbo, P. M. A. Miranda, A. Beljaars, C. Schar, and K. Elder, 2010b. An Improved Snow Scheme for the ECMWF Land Surface Model: Description and Offline Validation, *J. Hydrometeor.*, **11**(4), 899-916, doi: 10.1175/2010jhm1249.1.
- ECMWF, cited 2011: *IFS Documentation CY36r1: IV Physical processes*. [Available online at <a href="http://www.ecmwf.int/research/ifsdocs/CY36r1/index.html">http://www.ecmwf.int/research/ifsdocs/CY36r1/index.html</a>.]
- Gemmill, W., B. Katz and X. Li, 2007. Daily Real-Time Global Sea Surface Temperature High Resolution Analysis at NOAA/NCEP. *NOAA / NWS / NCEP / MMAB Office Note* Nr. 260, 39 pp.
- Helfrich, S. R., D. McNamara, B. H. Ramsay, T. Baldwin, and T. Kasheta, 2007. Enhancements to, and forthcoming developments in the Interactive Multisensor Snow and Ice Mapping System (IMS), *Hydrol. Processes*, **21**(12), 1576-1586.
- Kourzeneva, E. 2010. External data for lake parameterization in Numerical Weather Prediction and climate modeling. *Boreal Env. Res.* **15**: 165–177.
- Kourzeneva E. & Braslavsky D. 2005. Lake model FLake, coupling with atmospheric model: first steps. In: Unden P. (ed.), Fourth SRNWP/HIRLAM Workshop on Surface Processes and Assimilation of Surface Variables jointly with HIRLAM Workshop on Turbulence, *Workshop report*, *SMHI*, Norrkoping, Sweden, pp. 43-53.
- Loveland, T. R., B. C. Reed, J. F. Brown, D. O. Ohlen, Z. Zhu, L. Yang, and J. W. Merchant, 2000. Development of a global land cover characteristics database and IGBP DISCover from 1 km AVHRR data, *Int. J. Remote Sens.*, **21**(6-7), 1303-1330.



- Mironov, D., E. Heise, E. Kourzeneva, B. Ritter, N. Schneider, and A. Terzhevik, 2010. Implementation of the lake parameterisation scheme FLake into the numerical weather prediction model COSMO. *Boreal Env. Res.*, **15**, 218-230.
- Laird, Neil F., J. Desrochers, and M. Payer, 2009: Climatology of Lake-Effect Precipitation Events over Lake Champlain. *J. Appl. Meteor. Climatol.*, **48**, 232–250.
- Perroud M., Goyette S., Martynov A., Beniston M. & Anneville O. 2009. Simulation of multiannual thermal profiles in deep Lake Geneva: a comparison of one-dimensional lake models. *Limnol. Oceanogr.* **54**: 1574–1594.
- Rooney, G.; Jones, I. D, 2010. Coupling the 1-D lake model FLake to the community land-surface model JULES. *Boreal Env. Res.*, **15**, 501-512.
- Rouse, W. R., and Coauthors, 2005. The role of northern lakes in a regional energy balance, *J. Hydrometeor.*, **6**(3), 291-305.
- Salgado, R., and P. Le Moigne, 2010. Coupling of the FLake model to the Surfex externalized surface model. Boreal Env. Res., 15, 231-244.
- Samuelsson, P., E. Kourzeneva, and D. Mironov, 2010. The impact of lakes on the European climate as simulated by a regional climate model. *Boreal Env. Res.*, **15**, 113-129.
- Stark, J. D., Donlon, C. J., Martin, M. J. and McCulloch, M. E., 2007. OSTIA: An operational, high resolution, real time, global sea surface temperature analysis system. *Oceans '07 IEEE Aberdeen, conference proceedings. Marine challenges: coastline to deep sea.* Aberdeen, Scotland. IEEE.
- Stepanenko, V. M., S. Goyette, A. Martynov, M. Perroud, X. Fang, and D. Mironov, 2010. First steps of a Lake Model Intercomparison Project: LakeMIP. *Boreal Env. Res.*, **15**, 191-202.