## SNAPSHOTS on HIRLAM work on SURFACE DATA ASSIMILATION and MODELLING

#### Laura Rontu

FMI, Meteorological Research, International HIRLAM-B programme, Physical parametrisations

With contributions by Achim Drebs, Bin Cheng, Richard Essery, Mariken Homleid, Ekaterina Kurzeneva, Suleiman Mostamandy, Jouni Pulliainen, Patrick Samuelsson

> **SRNWP Expert Group on Surface** ECMWF the 5th of September 2011

lam



# In this presentation

From HIRLAM to HARMONIE Snow and vegetation Lakes Sea surface Orography Soil & Urban

**SRNWP Expert Group on Surface ECMWF the 5th of September 2011** 

Hirlam



**HIRLAM-B** programme and HARMONIE

HIRLAM as operational limited area MODEL: 1985 – 2015

International HIRLAM PROGRAMME HIRLAM 1 – 6 1985-2005 HIRLAM-A 2006-2010 HIRLAM-B 2011-2015 ... HIRLAM-Z ...

### **HIRLAM-B** programme and HARMONIE

HIRLAM – ALADIN Research for Mesoscale Operational NWP In Europe - HARMONIE cooperation 2005 -

HARMONIE as pre-operational local NWP model system based on ALADIN-AROME from Meteo France used and developed within HIRLAM consortium since 2005 HIRLAM-B programme focuses in the operational kilometer-scale NWP development, application and maintenance in the HARMONIE framework

How to transfer experience from the HIRLAM model to HARMONIE?

**Convergence between the plans of ALADIN and HIRLAM programmes** 

### **HIRLAM APPROACH on SURFACE**

### **Focus on Northern aspects**

Integration of surface data assimilation, surface description and prognostic parametrisations for the operational NWP application

**Work within SURFEX framework** 



#### MODELS



#### Dynamics Parametrizations

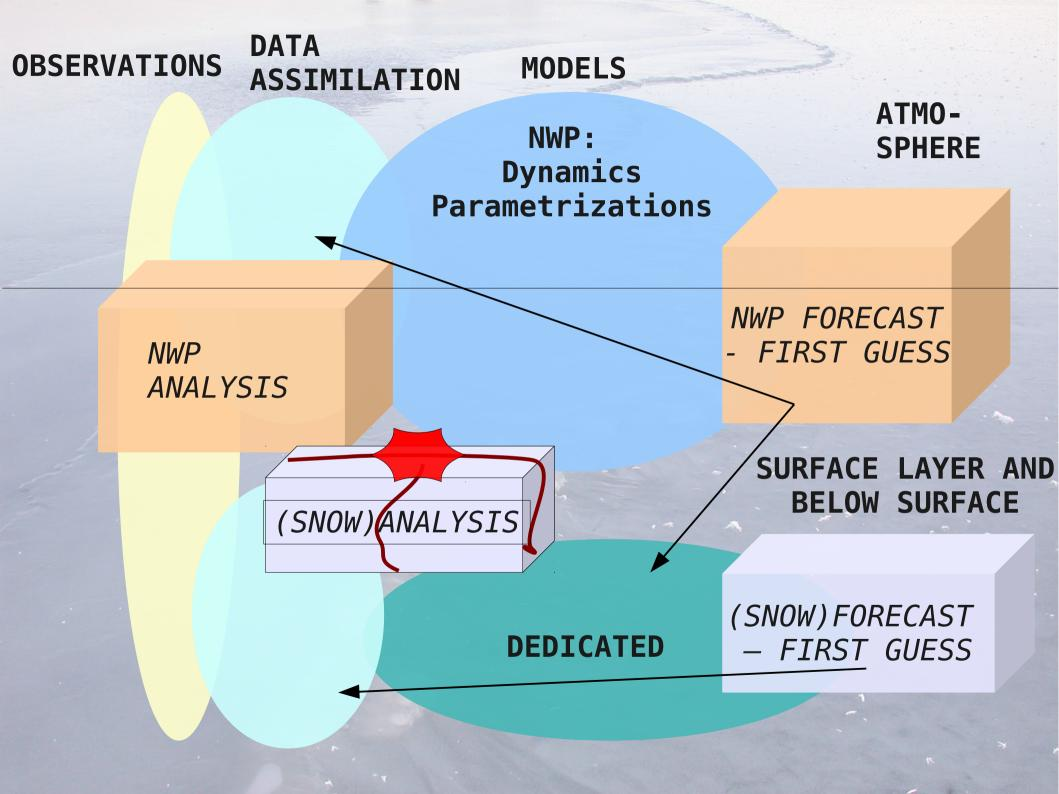
ATMO-SPHERE

NWP ANALYSIS NWP FORECAST - FIRST GUESS

DEDICATED

SURFACE LAYER

BELOW SURFACE



# SNOW AND VEGETATION

# From HIRLAM "newsnow" to HARMONIE MEB

Snow data assimilation

#### **IN SEARCH OF SOLUTIONS FOR THE HIRLAM** SURFACE TEMPERATURE PROBLEMS

Laura Rontu, Finnish Meteorological Institute

ASM09

poster/LR:

laura.rontu@fmi.fi

Newsnow temer above temer abov

most probably because the insulating effect of snow cover of view of the problem in HIRLAM include is properly handled by the "newsnow" surface parametriza-tions. However, there is still almost no gradient between the between the strate screen we are still a variately screen (e) of the problem of th is properly handled by the "newsnow" surface parametrizaof the shallow arctic boundary layer. Possible reasons to be studied further:

Discussions

• surface layer turbulent flux formulations and related diagnostics of screen-level temperature over different sur-Nordic temperatu fe proble main autoria face types

ulations related to the long-wave radiation

· humidity and cloud formation in these conditions

CONCLUSION

15/01

The "newsnow" parametrizations seem to solve the "Nordic temperature problem" from the practical point of view, i.e. the predicted screen level temperature is realistic. However, deeper questions of modelling the shallow arctic boundary laver remain.

ove fibre, an example of observed and rotecasted imperatures in Jan-7 in Stand & show. Contegent the approved and to ensure the approved and the ensure of the approved and T<sub>s</sub>-T<sub>nlev</sub> (lower) in 2 and the free cases between sinst Hell M<sup>+</sup> we show Samely 2006 surflee proved and rotecasted imperatures in Jan-2 and the free cases between sinst Hell M<sup>+</sup> we show Samely 2006 surflee proved and rotecasted imperatures in Jan-2 and the free cases between sinst Hell M<sup>+</sup> we show Samely 2 and the free cases of the f M forecasts: blue w as in March (realistic treating unidity problem Nordic spring humidity pro

12/01

Most of the NWP models have some problems in treating

these spring situations, but the reference HIRLAM seems to behave worst of all, as is regularly seen at the mast verification page http://fminwp.fmi.fi.

Ice (g) ast caloshole relative screentevel rative and the streentevel rativ beta1 shows the same unrealistic feaional RCR. In "newsnow", the screenand dew point deficit are now mostly realistic. The sensible heat flux is larger, and latent heat flux smaller, both clearly closer to the observations than in the reference simulation (not shown). The afternoon 17th of April is an exception: too moist and with unrealistically large latent heat flux also in "newsnow".

CONCLUSION

Based on comparisons during three weeks of April 2009, it can be concluded that "newsnow" parametrizations basically solve the spring humidity problem. Also the veron mores show clearly improved humidity forecast. er, in individual cases the old problem shows up, in that the subtle surface layer energy and moisture balance is difficult to simulate and sensitive to small changes in any of the near-surface meteorological parameters, snow cover and (low level) cloudiness. Again, the role of surface data assimilation may be important in these cases

where is s e compared with forecasts by two versions of HIRLAM: "newsnow" (v newsnow) and the reference v. 7.3beta1

The role of surface data assir

(better estimated daytige surface energy balance (sum of surface layer de underestimated daytige surface energy balance (sum of surface layer the method in the energy balance (sum of surface layer the energy balance (surface layer the energy balance

(snow insulate ere is a devious of this are of the the of the the of the the of the the of th

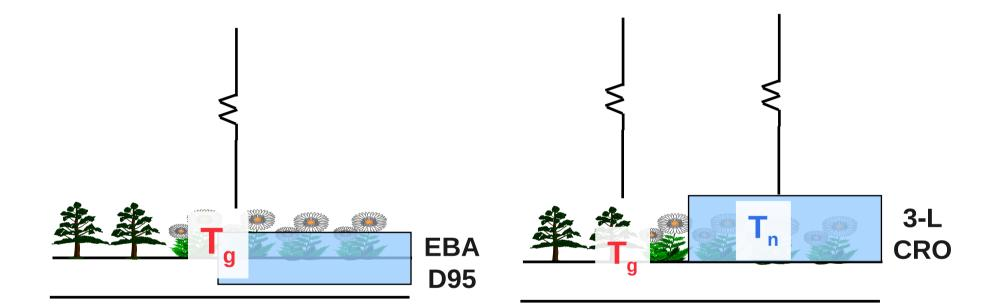
Screen level temperature (upper figure) and dew point deficit  $T_{2m}$ - $T_{d2m}$  (lower) ukylä 11-15 January 2007. Red dots: observed, lines - newsnow HIRLAM fore sts: blue - v. 7.3beta1 newsnow, April 2009, green - v. 7.3beta1)

# Implementation of multi-energy balance (MEB) into SURFEX

#### 

Aaron BooneChristophe CanacMeteo France

#### Current SURFEX 6.1 ISBA

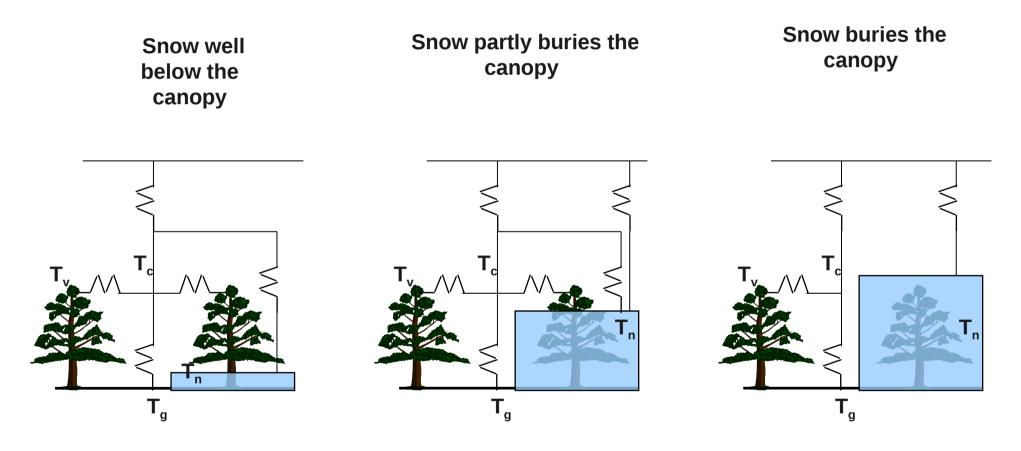


No explicit canopy vegetation energy balance (temperature)!

### We want to model this!

Pallamar Of ab an

Multi-Energy Balance (MEB)

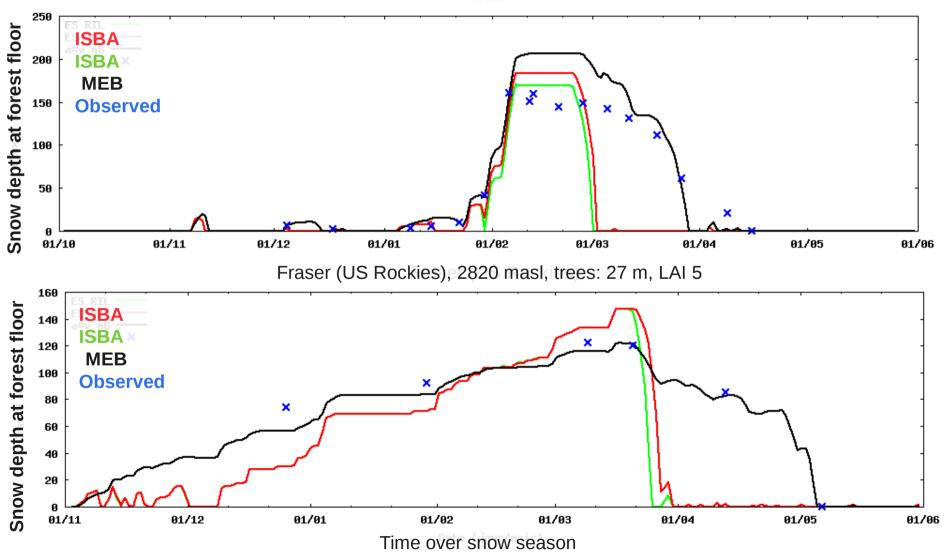


MEB is designed to work with


- snow schemes 3-L and CRO (requires separate snow energy balance)
- soil schemes 2-L & 3-L (force restore) and DIF (diffusion)

#### **Evaluation of MEB**

#### Two SnowMIP2 forest sites where snow interception matters



Alptal (Switzerland), 1185 masl, trees: 25 m, LAI 4.2

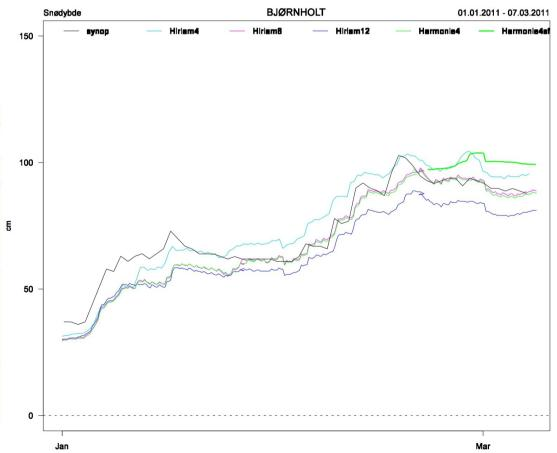


#### By Mariken Homleid, 2011



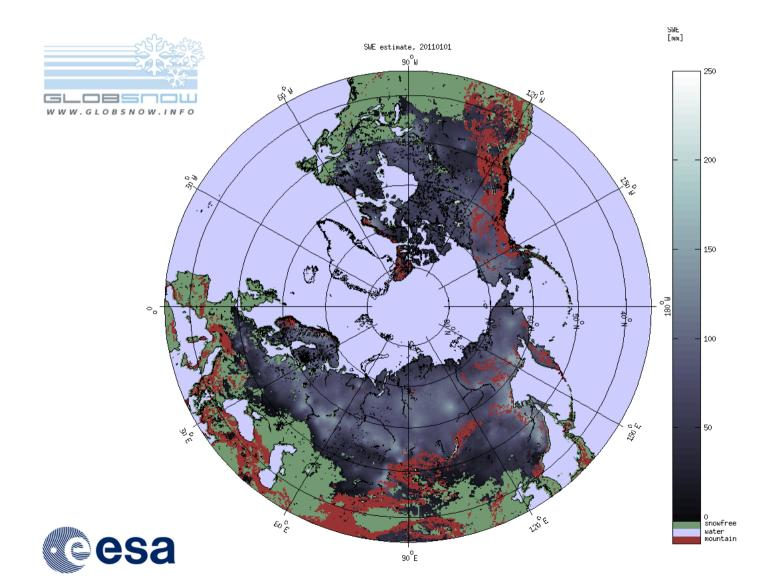
Status of snow analysis in HARMONIE

- in analogy with HIRLAM's snow analysis
- in HARMONIE at met.no since 18 February 2010
- HARMONIE and HIRLAM are very close
- good results at stations with representative observations, e.g. Bjørnholt:



Harmonie4 snow water equivalent 8 March 2011

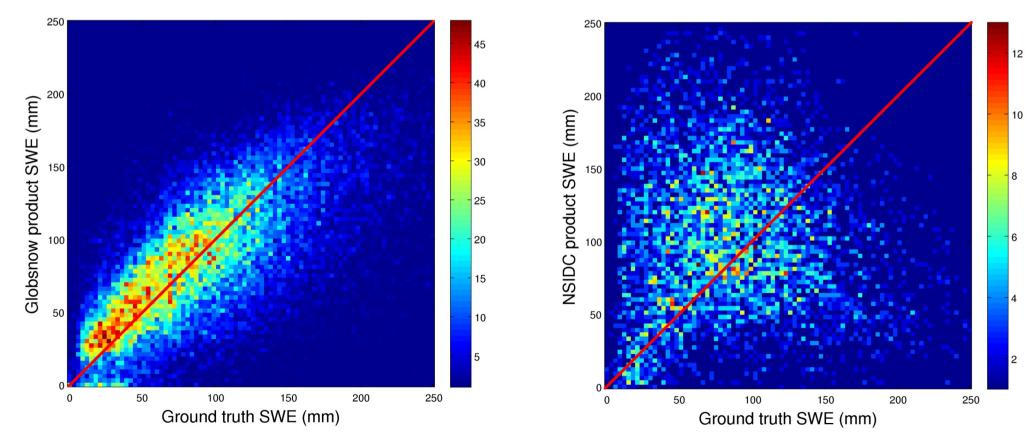
### Globsnow www.globsnow.info



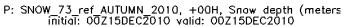


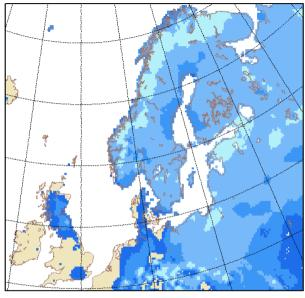
### SWE retrieval accuracy (I)

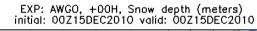
- Density scatterplot
- Ground truth data is INTAS SCCONE SWE path data

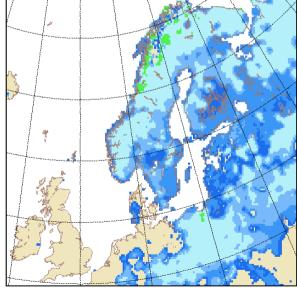


By Jouni Pulliainen, 2011









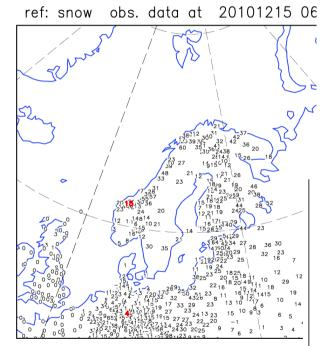
0.01

0.03

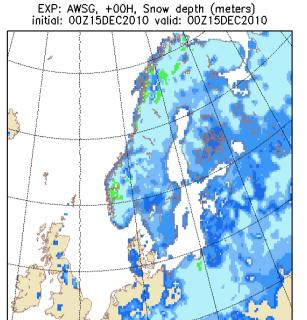
0.1

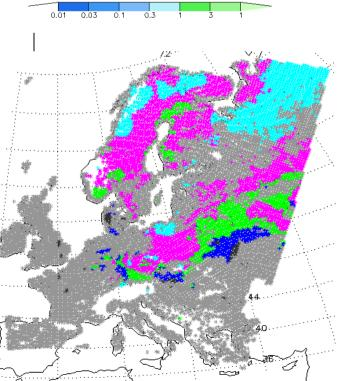
### HIRLAM + Globsnow

#### **15 December 2010**

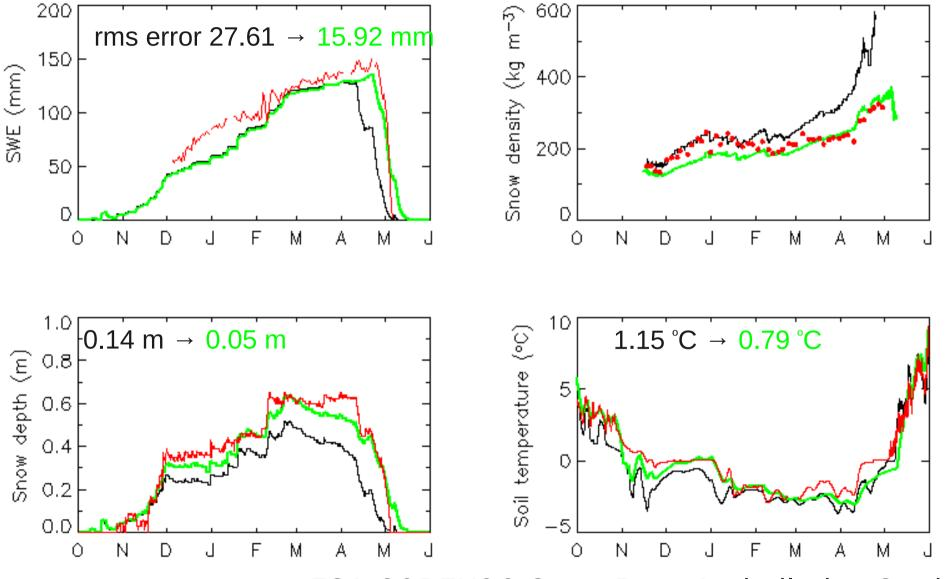


By Suleiman Mostamandy





### Sodankylä 2008-2009: CoSDAS snow model + data assimilation



By Richard Essery ESA COREH2O Snow Data Assimilation Study



# Snow, Ice and Avalanche Applications



# Northern Periphery Programme 2007–2013



#### HARMONIE CONTRIBUTION TO SNAPS

How to profice useful information for avalanche forecasters and model by using HARMONIE with SURFEX

- Atmospheric conditions: near surface wind, temperature, humidity, radiation, precitipitation
- Kilometre-scale snow maps over complex orography from SYNOP and satellite input
- Advanced snow properties like snow depth, density, water content, layers
- High-resolution orography available in HARMONIE
- run HARMONIE experiments over Iceland and Northern Scandiavia and verify
- improve snow data assimilation
- define and validate snow variables

# LAKES

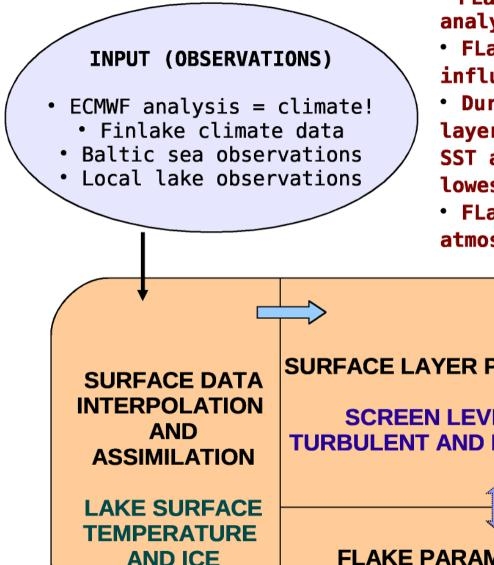
# Lake depth and climatology data

# Lake modelling – Flake

# **Lake data assimilation**

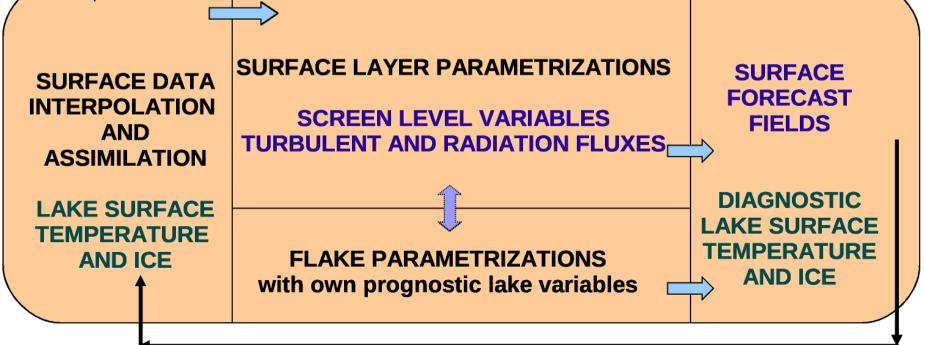
STATUS OF FLAKE IN OPERATIONAL HIRLAM AND IN SURFEX	Depth and fraction of lakes	Cold start climate data	Data assimilation	Prognostic model
HIRLAM	Implemented in climate generation	Implemented in climate generation	Peaceful coexistence LST, ice	Integrated to ISBA + all over HIRLAM switchable
SURFEX	Stand-alone only	Stand-alone only	Not implemented	Module for water tile


#### PEACEFUL COEXISTENCE OF SURFACE DATA ASSIMILATION AND FLAKE



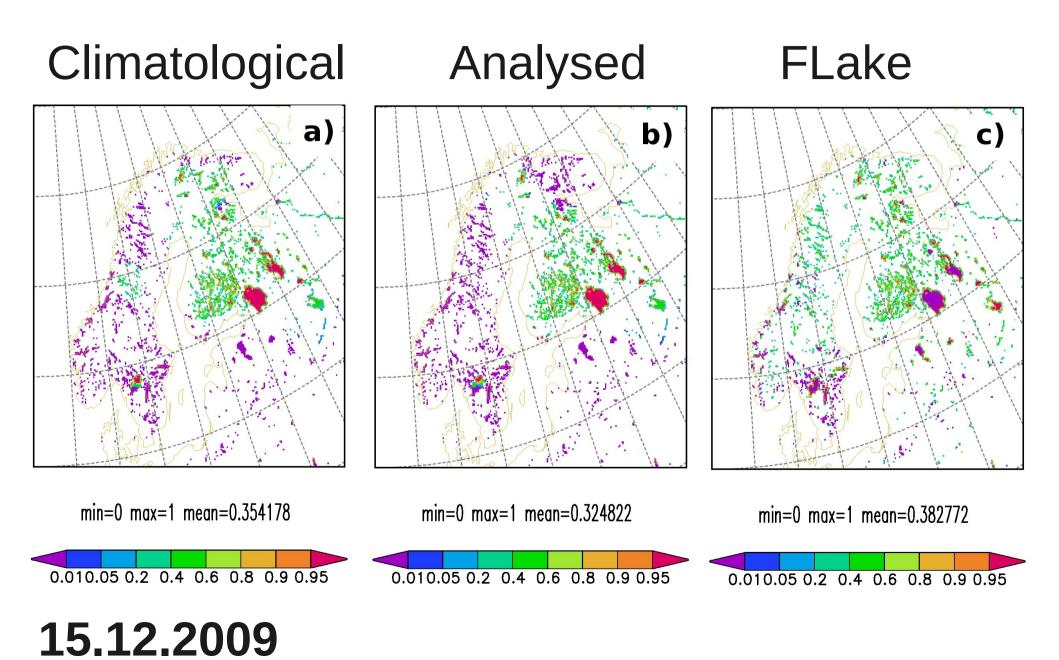
- FLake provides background for the LST analysis
- FLake prognostic lake variables are not influenced by the data assimilation
- During the forecast, the HIRLAM surface layer parametrizations see the assimilated SST and ice/water fraction and evolving lowest model level variables

• FLake parametrizations know the evolving atmospheric fluxes at each time step



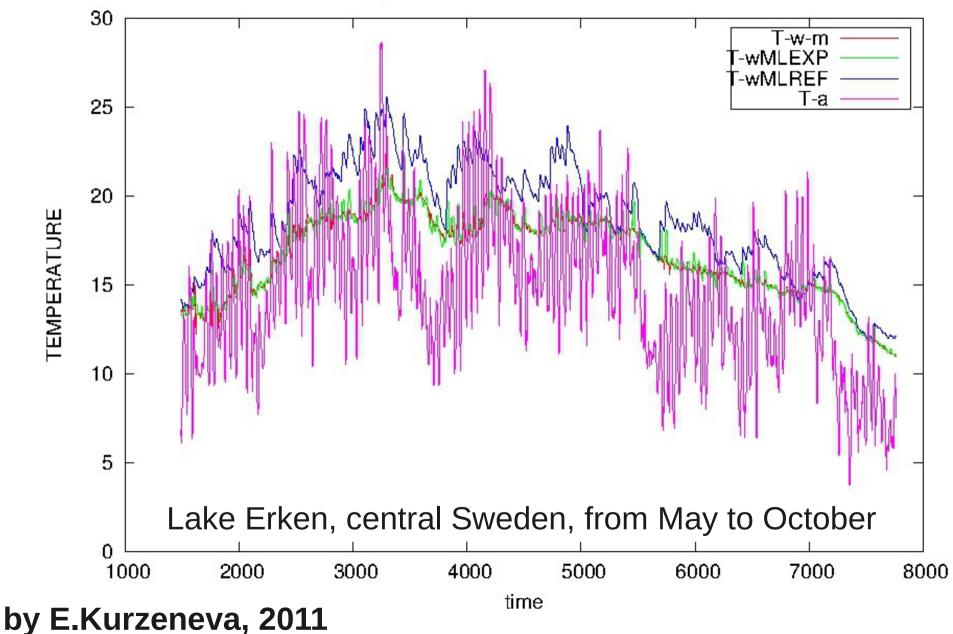


### **Fraction of ice over lakes**



#### A FIRST ATTEMPT TO ASSIMILATE LAKE SURFACE TEMPERATURE FOR FLAKE

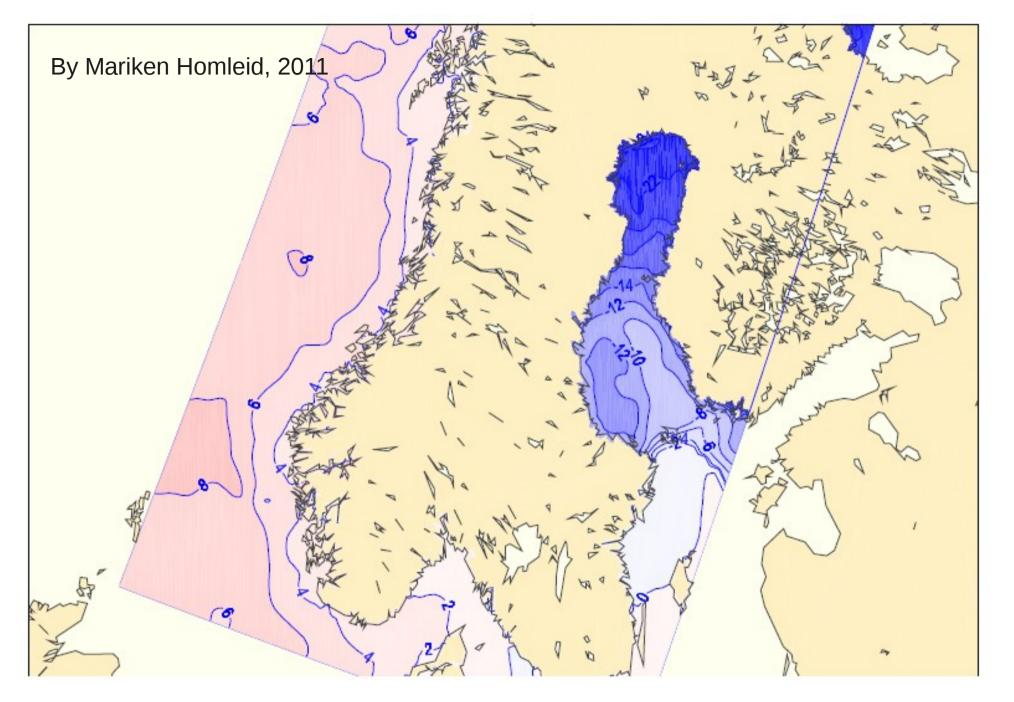
Temperatures - measured and simulated



# SEA SURFACE TEMPERATURE AND SEA ICE

SST AND ICE DATA ASSIMILATION

SEA ICE AND SNOW THERMODYNAMIC MODELLING



Example of OSTIA SST from ECMWF boundaries optimally interpolated to HARMONIE. If SST < 271.2 K, ice can be diagnosed

Ice with Air snow cover Tsfc Snow Tin h, Tice Tee Water

HIGHTSI: One dimensional snow/ice model

### HIGHTSI

HIGH RESOLUTION THERMODYNAMIC ICE AND SNOW MODEL

by Bin Cheng et al., FMI 1998 -

Implementation to SURFEX prognostic model and coupling to SST/sea ice analysis, started recently

HIGHTSI Documentation found best via http://www.atm.helsinki.fi/~jaraisan/numlab2011/NumLab11.html

## OROGRAPHY

# Parametrisation of orographic radiation effects

Consistent usage of digital elevation data in NWP

TELLUS

#### Parametrization of orographic effects on surface radiation in HIRLAM

By A. V. SENKOVA<sup>1</sup>, L. RONTU<sup>2,\*</sup> and H. SAVIJÄRVI<sup>3</sup>, <sup>1</sup>Russian State Hydrometeorological University, St.Petersburg, Russia; <sup>2</sup>Finnish Meteorological Institute, Helsinki, Finland; <sup>3</sup>University of Helsinki, Helsinki, Finland

(Manuscript received 15 September 2006; in final form 19 February 2007)

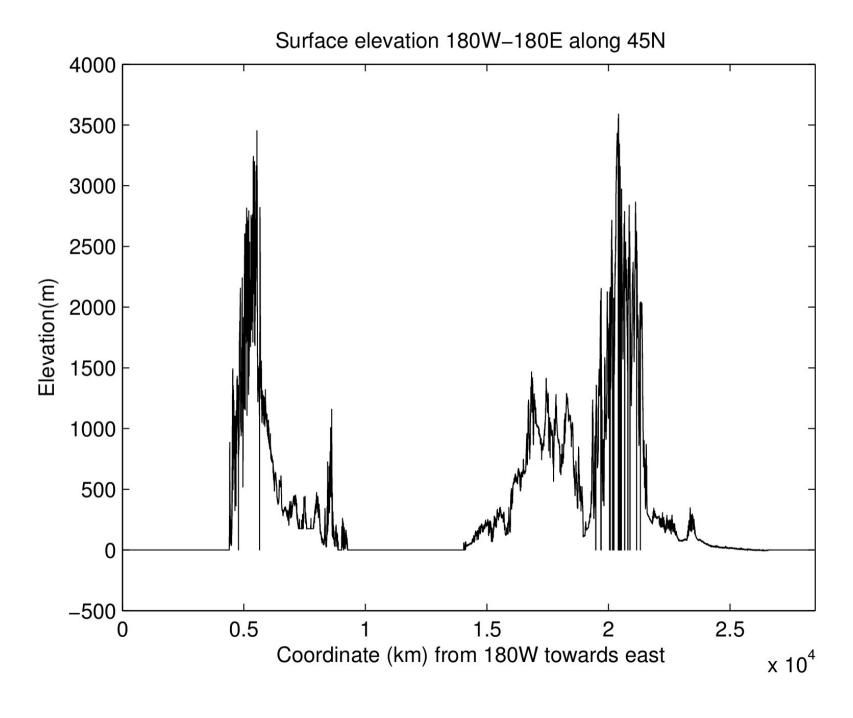
#### ABSTRACT

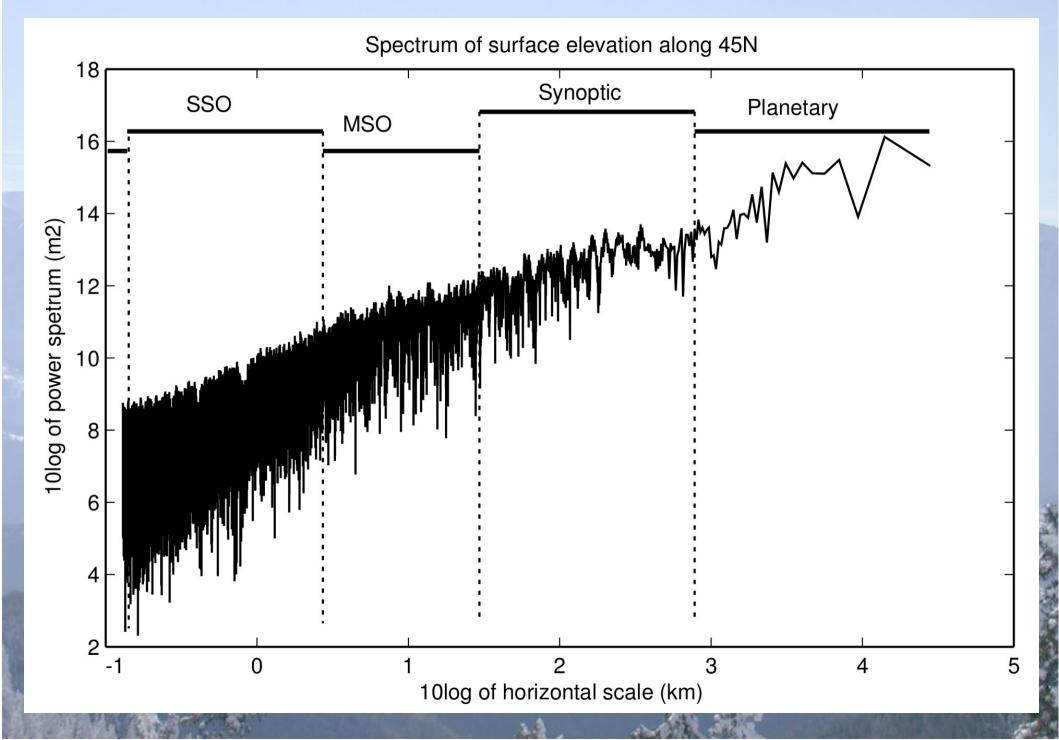
A parametrization scheme for orographic effects on surface radiation was introduced in the High Resolution Limited Area Model. One-kilometre resolution digital elevation data were used to derive the needed orographic parameters. The scheme is applicable within a model setup of any resolution, but is shown to significantly affect the local near-surface temperatures only when the horizontal resolution is less than a few kilometres. Then, typical maximum local differences due to the new parametrizations are 50–100 W m<sup>-2</sup> in the net radiation fluxes and 1°–3° in the screen-level temperature. Interactions between clouds and radiation were detected both in the single-column and three-dimensional sensitivity experiments.

eraged albedo an

**ORORAD TO ENTER PREOPERATIONAL PHASE WITHIN HIRLAM** (available in HIRLAM since 2007, to be suggested also to SURFEX)







# **OROGRAPHIC PLAN**

Take the most detailed global digital elevation data (ASTER?) Do (spectral) filtering to separate scales for derivation of variables for

Model dynamics

Orographic buoyancy wave parmetrisations

Smallest scale orographic effects on momentum fluxes

Orographic radiation parametrisations

# SOIL

### Testing soil moisture and temperature

### analysis by variational methods

### within SURFEX

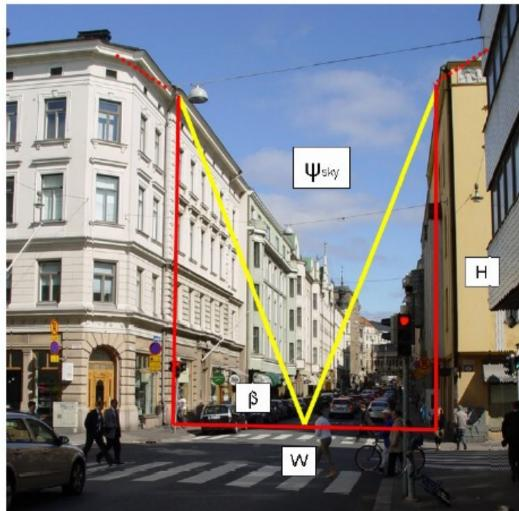
## **URBAN** High resolution town descriptions



ILMATIETEEN LAITOS Meteorologiska institutet Finnish meteorological institute

### Central Helsinki in a nutshell

- On the coast, 60.2 N, 25.9 E
- Minor orographic variations
- Population: 600 000, 1 M in Helsinki metropolitan area
- Fairly closed streets
- Building height 20-30 m
- Mostly built in the early 20th century
- brick, concrete, steel frame
- street surfaces mostly asphalt and granite setts
- Photo: Uudenmaankatu, Achim Drebs





Specifically, the objectives of EURO4M are to:

- Generate datasets consisting of time series of observations and reanalyses of past observational data;
- Produce innovative and integrated high-quality data products for research and practical applications;
- Out reach to the user community, stakeholders, policy-makers and the general public with data products and climate services;
- Evolve into a future GMES service on climate change monitoring that is fully complimentary and supportive of the existing core services.









HIRLAM Newsletter no.58, September 2011

Mariken Homleid

### HARMONIE surface data assimilation

Mariken Homleid

August 24, 2011

http://netfam.fmi.fi/sfcda11/

http://hirlam.org

Gollvik & Samuelsson

# **THANK YOU!**