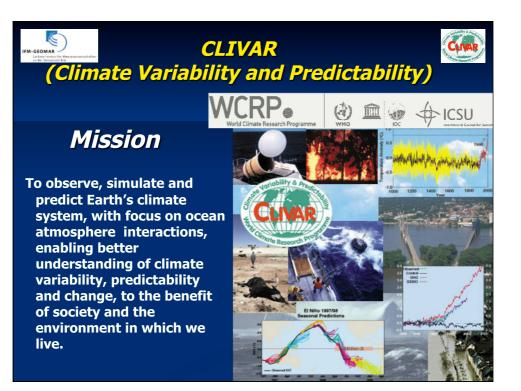
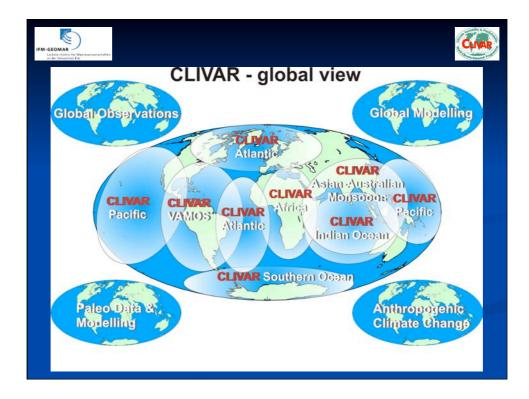
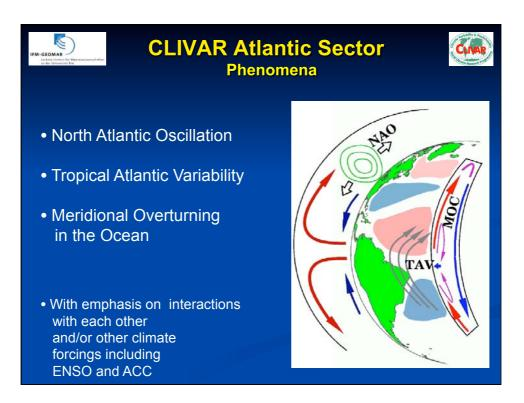


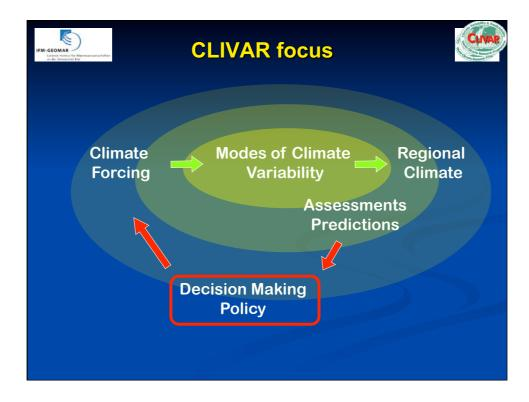
9/7/10

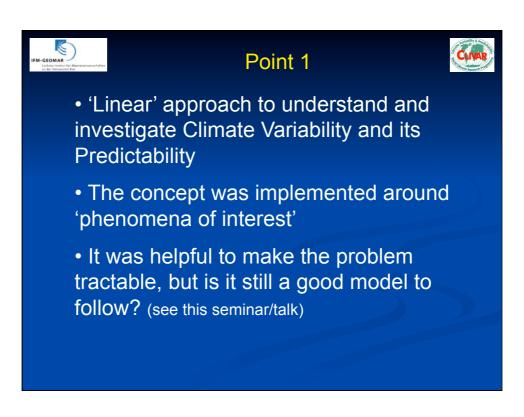




2





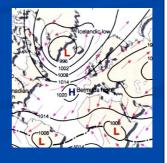


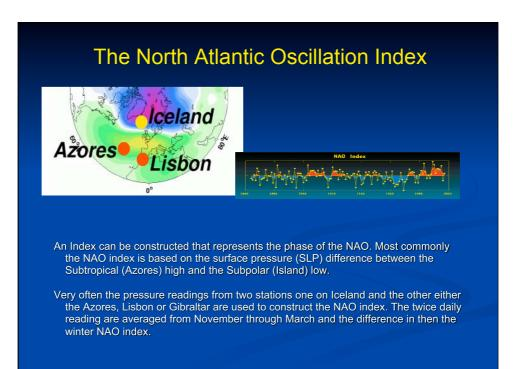
The North Atlantic Oscillation

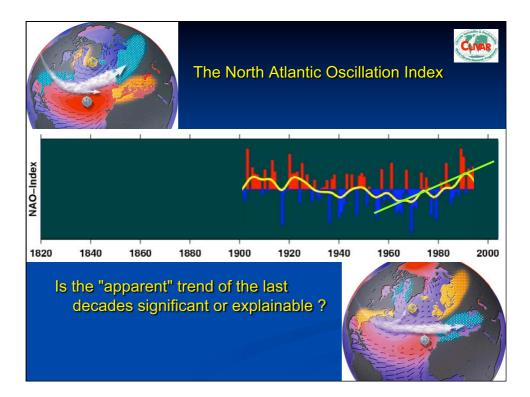
Changes in the Subpolar to Subtropical Atmospheric Pressure Difference lead to:

- Changes in strength and position of the westerly winds (storm track)
- Phase can be described by a see level pressure based index

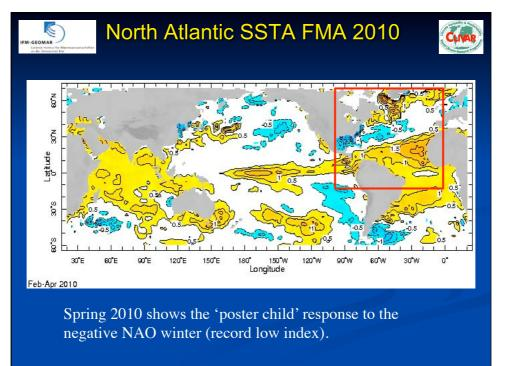
5








9/7/10



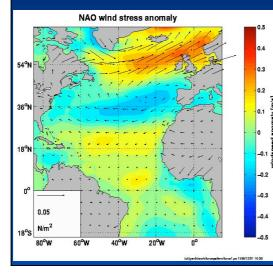


GEOMAR



CLIVA

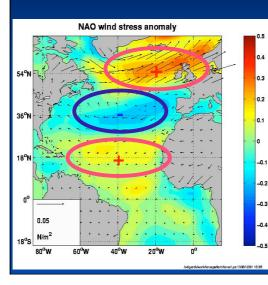
Impacts of the North Atlantic Oscillation: Changes in wind stress and wind speed



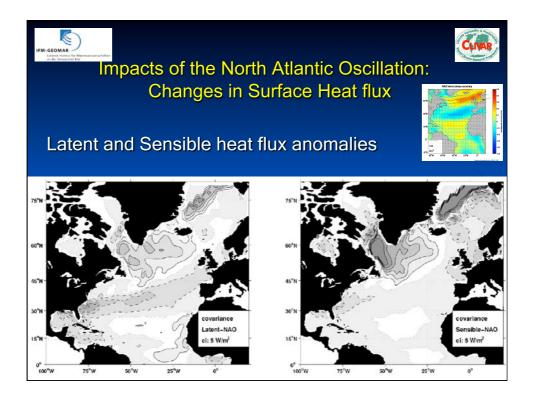
Regression of the NCEP/ NACR reanalyzed wind speed and wind stress on the NAO index averaged over the winter season (DJFM)

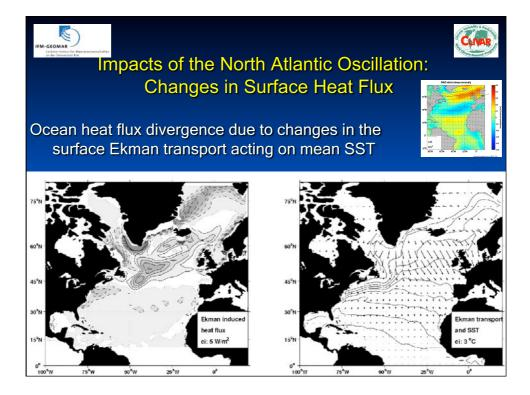
Impacts of the North Atlantic Oscillation: Changes in wind stress and wind speed

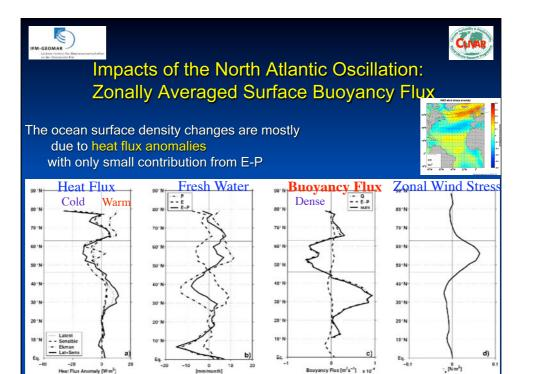
slv [m/s

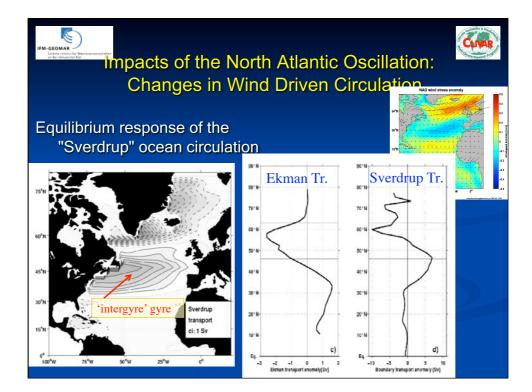


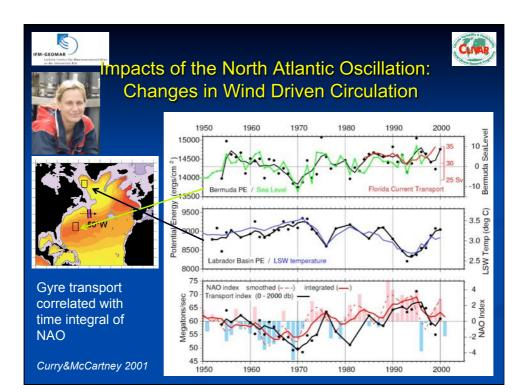
Regression of the NCEP/ NACR reanalyzed wind speed and wind stress on the NAO index averaged over the winter season (DJFM) Note the three lobes in wind speed anomalies.

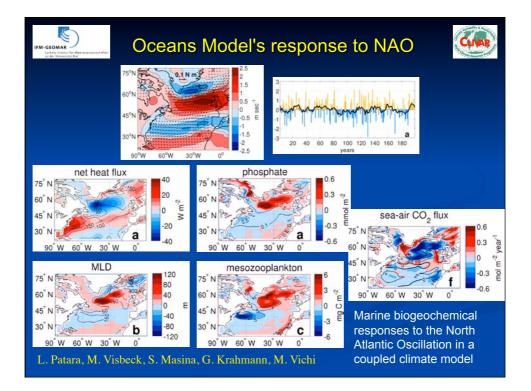


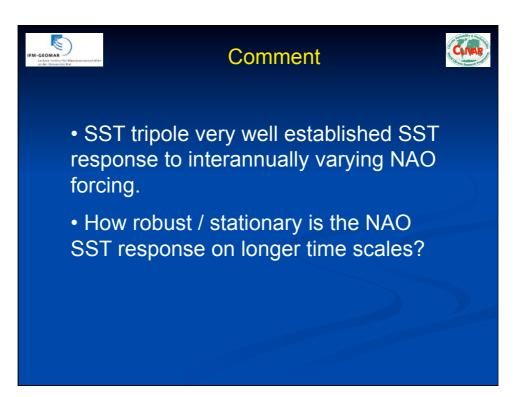


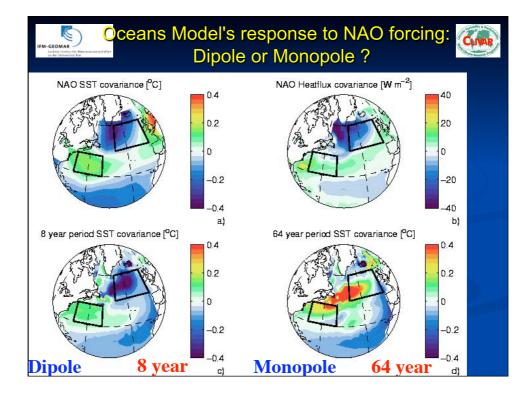


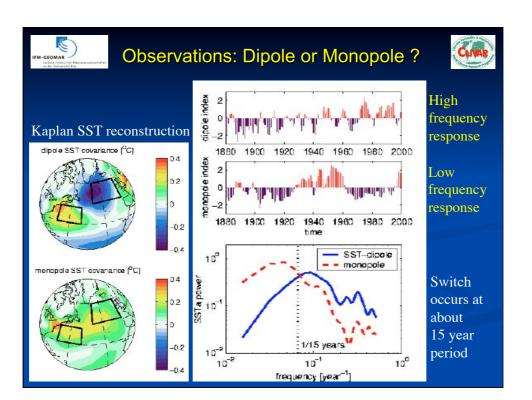


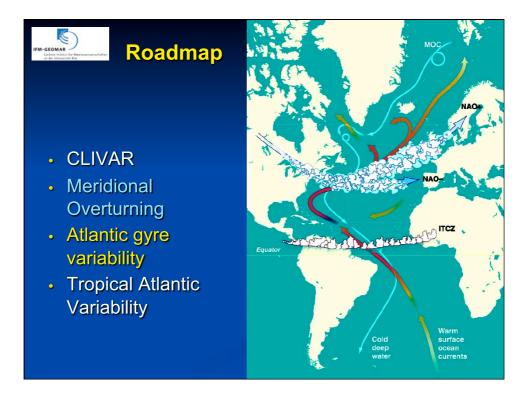


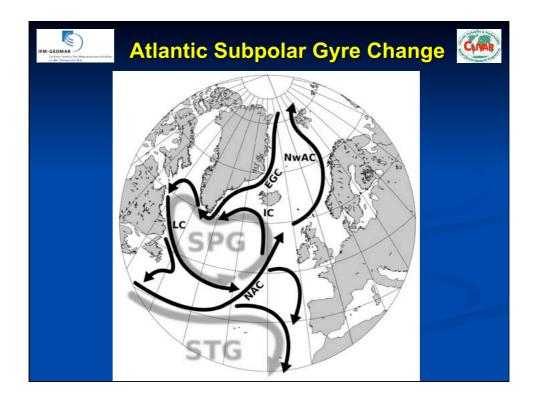


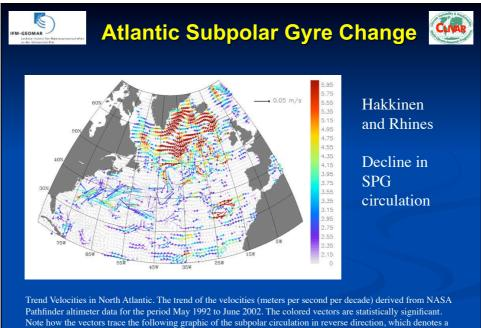




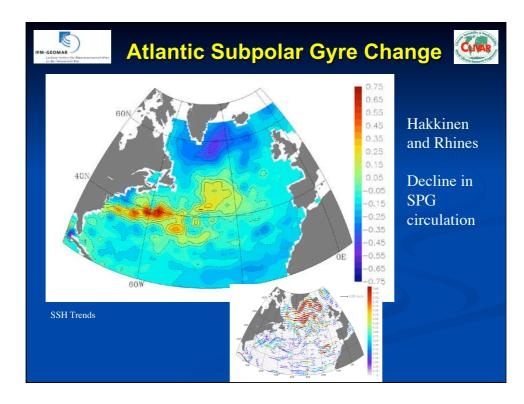


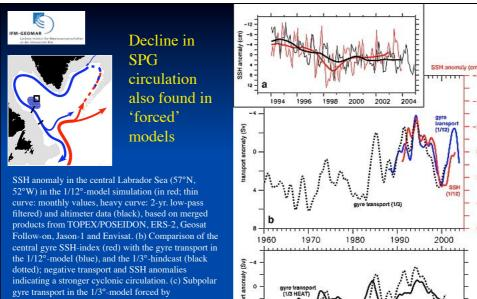






Pathfinder altimeter data for the period May 1992 to June 2002. The colored vectors are statistically significant. Note how the vectors trace the following graphic of the subpolar circulation in reverse direction, which denotes a slowing gyre. The colors refer to t-test values (where anything above 2 is considered significant to 95%). Credit: Sirpa Hakkinen, NASA GSFC

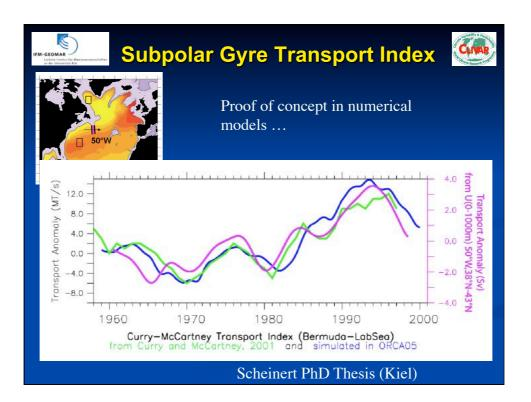


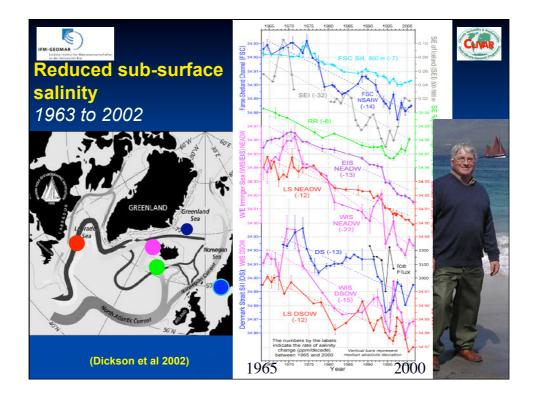


ranspol

Böning, C. W., M. Scheinert, J. Dengg, A. Biastoch, and A. Funk (2006), Decadal variability of subpolar gyre transport and its reverberation in the North Atlantic overturning, *Geophys. Res. Lett.*, 33,

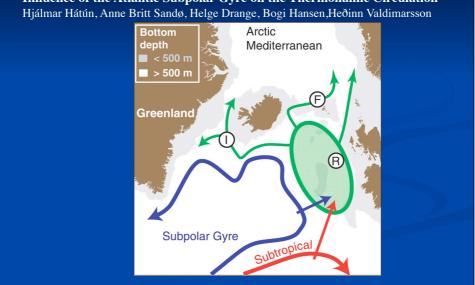
interannually-varying heat fluxes and wind stresses

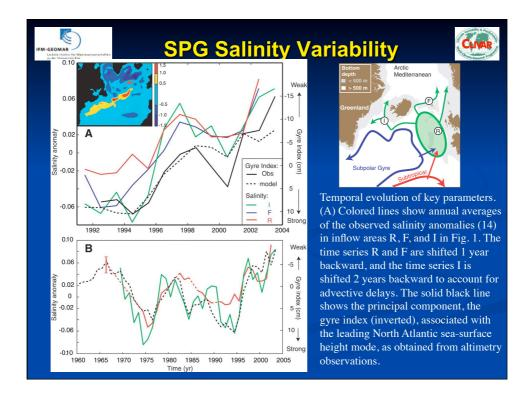


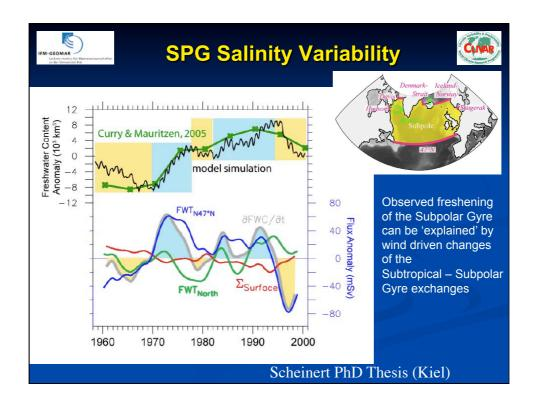


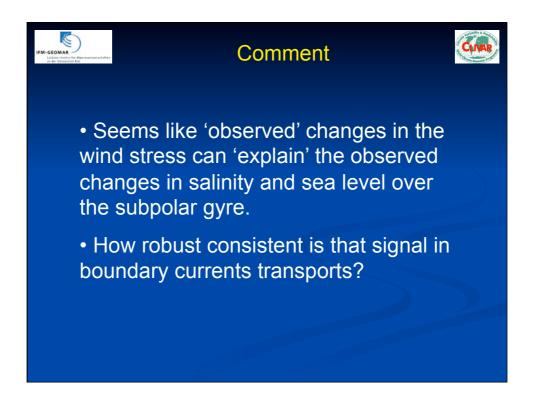


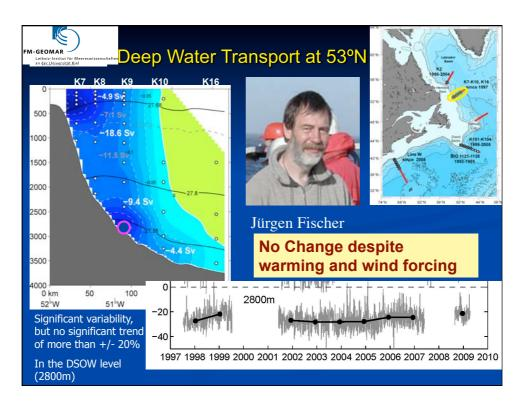
9/7/10

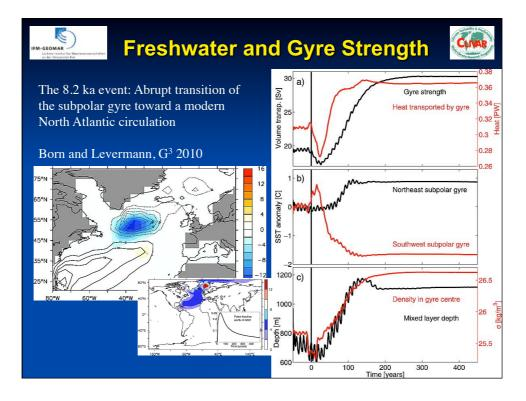


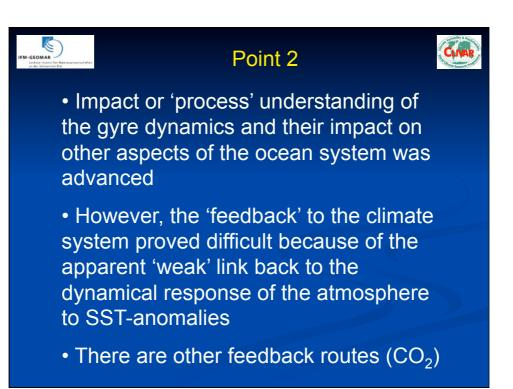


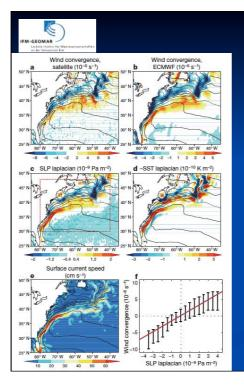








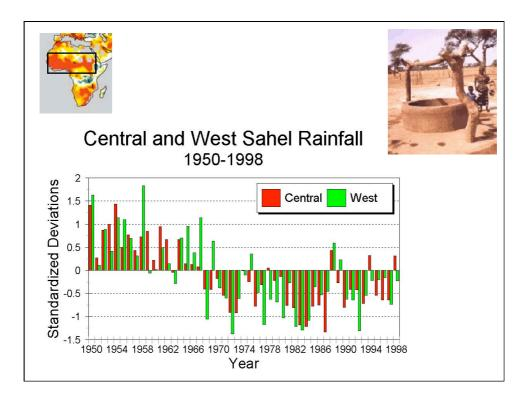


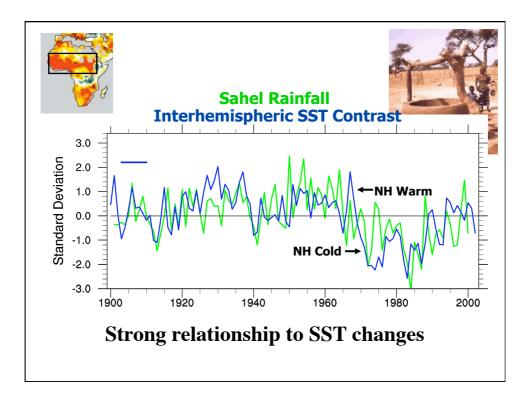


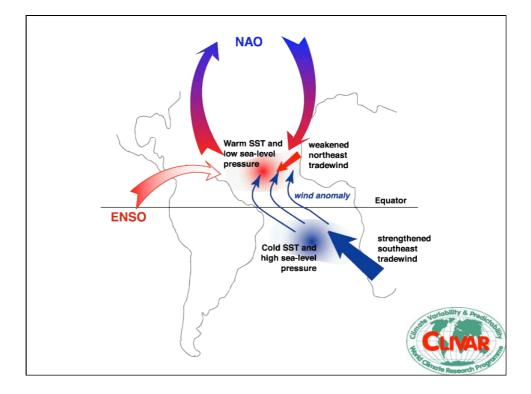
Influence of the Gulf Stream on the troposphere Shoshiro Minobe, Akira Kuwano-Yoshida, Nobumasa Komori, Shang-Ping Xie & Richard Justin Small

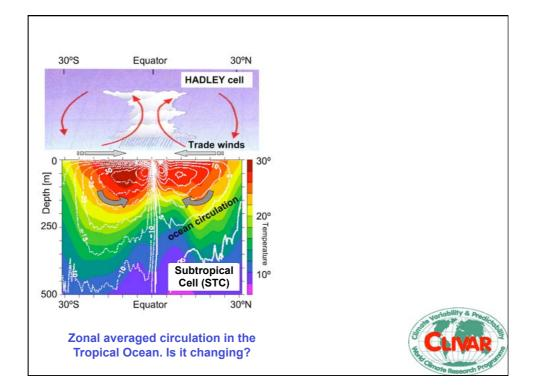
Here we consider the Gulf Stream's influence on the troposphere, using a combination of operational weather analyses satellite observations and an atmospheric general circulation model4. Our results reveal that the Gulf Stream affects the entire troposphere. In the marine boundary layer, atmospheric pressure adjustments to sharp sea surface temperature gradients lead to surface wind convergence, which anchors a narrow band of precipitation along the Gulf Stream. In this rain band, upward motion and cloud formation extend into the upper troposphere, as corroborated by the frequent occurrence of very low cloud-top temperatures. These mechanisms provide a pathway by which the Gulf Stream can affect the atmosphere locally, and possibly also in remote regions by forcing planetary waves5,6

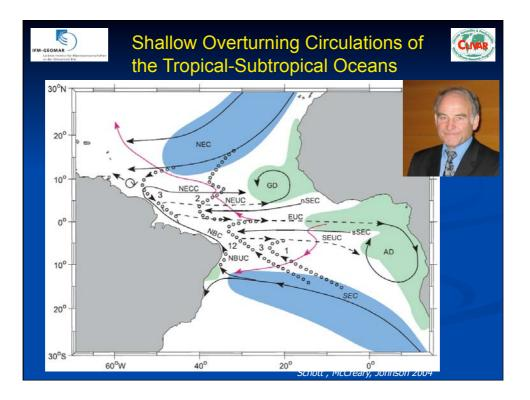


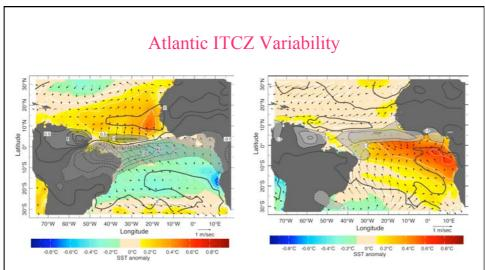






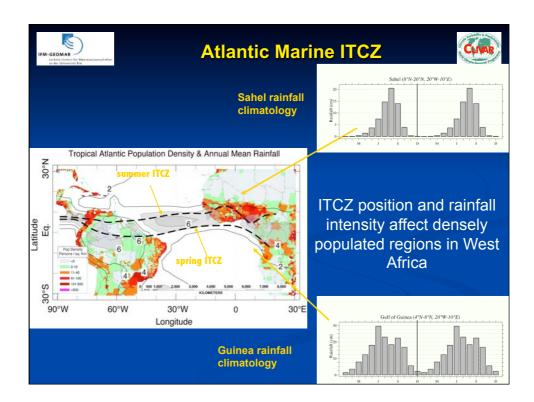




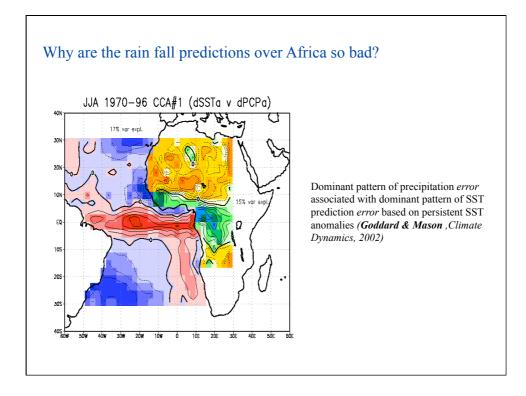


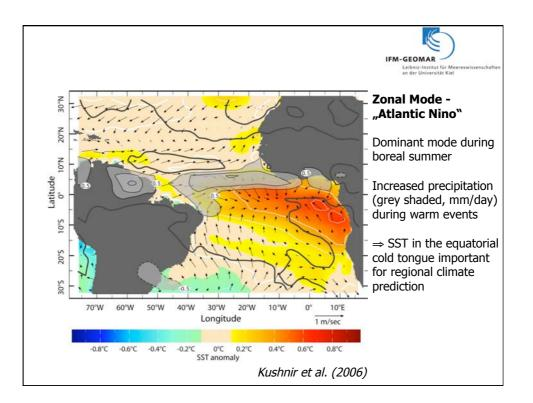
First EOF (**33%**) of the March-April rainfall from GPCP 1979-2001 (contours in mm/day). March-April SST anomaly (colors, in °C & white contours, every 0.2°) and surface wind anomaly (vector, in m/ sec) are determined by regression on the time series of the rainfall EOF.

First EOF (**23%**) of the June-August rainfall from GPCP 1979-2001 (contours in mm/day). June-August SST anomaly (colors, in °C \mathfrak{S} white contours, every 0.2°) and surface wind anomaly (vector, in m/sec) are determined by regression on the time series of the rainfall EOF.



<image><image><image><image><image><image>







Tropical Atlantic Climate Experiment TACE (B. Johns W. Hazeleger)

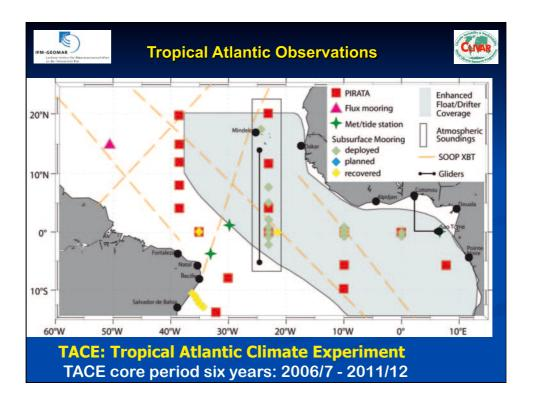
To advance understanding of coupled ocean-atmosphere

processes and improve climate prediction for the Tropical Atlantic region

Specific goals are:

a) To advance understanding of the key processes that control SST, interactions with the AMI (Atl. Marine ITCZ), and related climate predictability in the eastern tropical Atlantic.

b) To contribute to the design of an enhanced sustained observing system for the tropical Atlantic region.





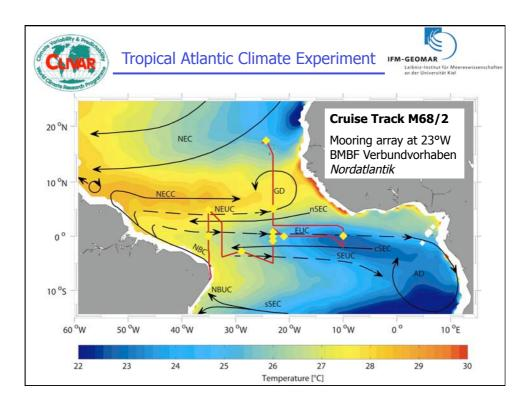
TACE Modeling Strategy (B. Johns W. Hazeleger)

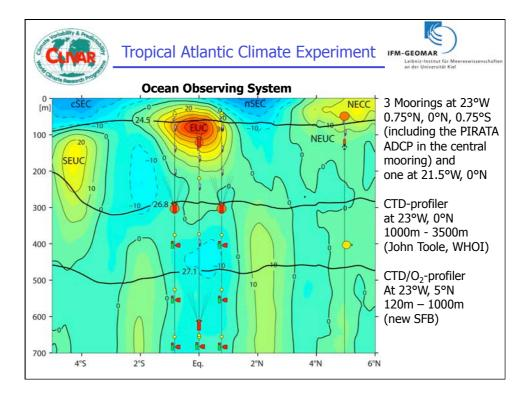
1) Determine oceanic processes important in regulating SST in the tropical Atlantic and associated atmospheric responses

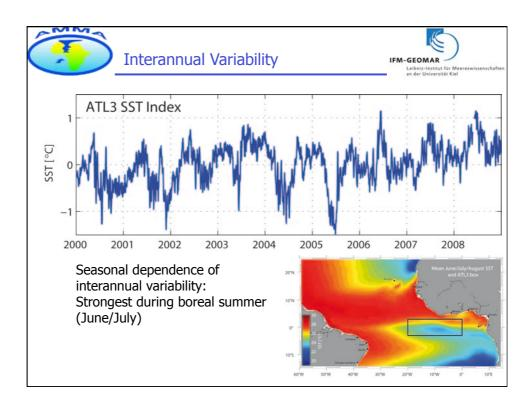
2) Improve SST forecasts on seasonal to interannual time scales in the tropical Atlantic

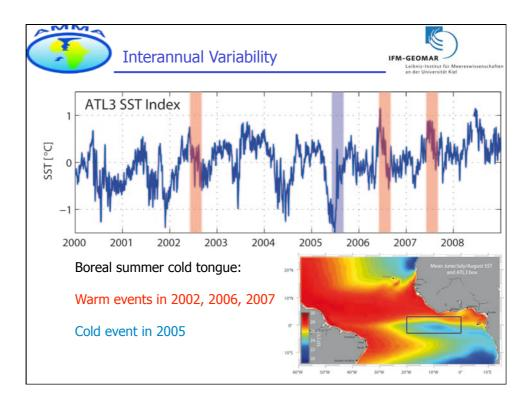
3) Provide parameterizations and model improvements to global and regional prediction centers

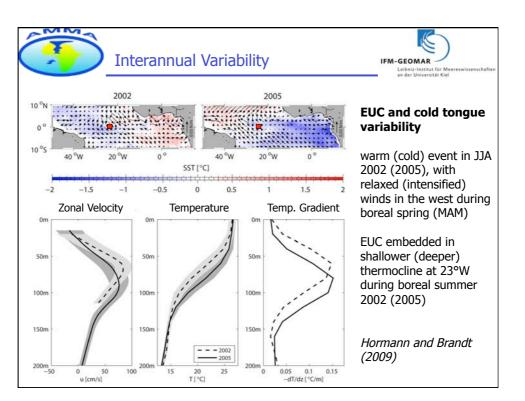
4) Investigate response of tropical Atlantic region to global warming, including teleconnection patterns













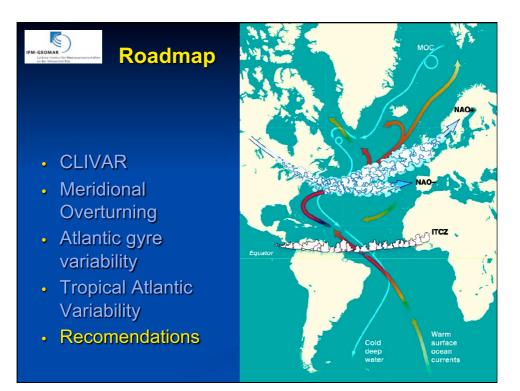


• Tropical Atlantic Variability fundamentally involves the interaction between the ocean surface and the ITCZ

• Its patterns are highly seasonal

EOMAR

• In the summer fall the role of the EUC seems to be relevant. The predictability of changes has yet to be fully explored (TACE)





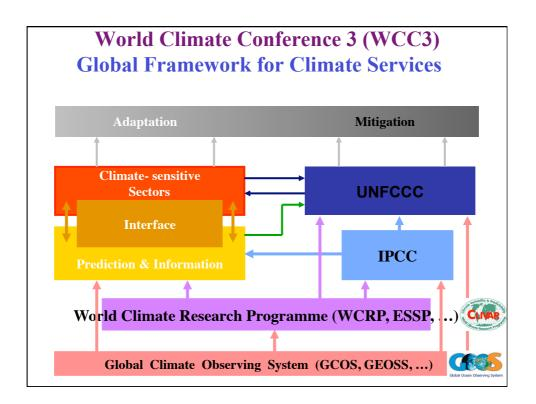
Observation

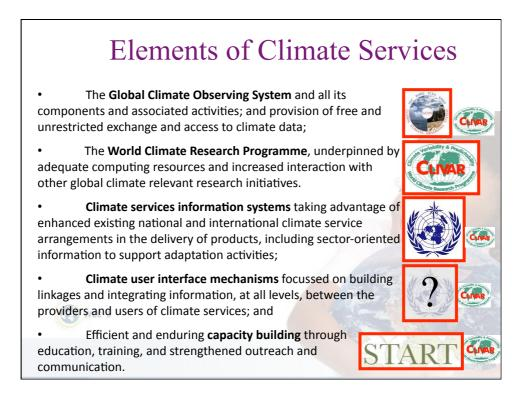


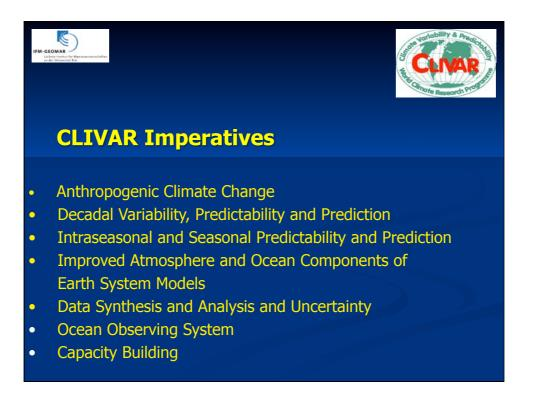
• 'Linear' approach to understand and investigate Climate Variability and its Predictability has shown to be of limited value to realize the full predictability (in my opinion). But can help to highlight issues ...

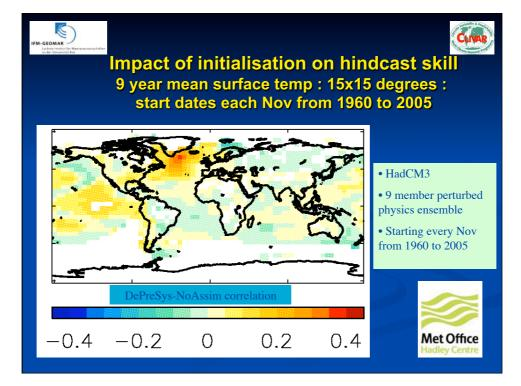
• There is a need to take a more 'integrated' approach (coupled, high resolution, non-linear feedbacks allowed systems)

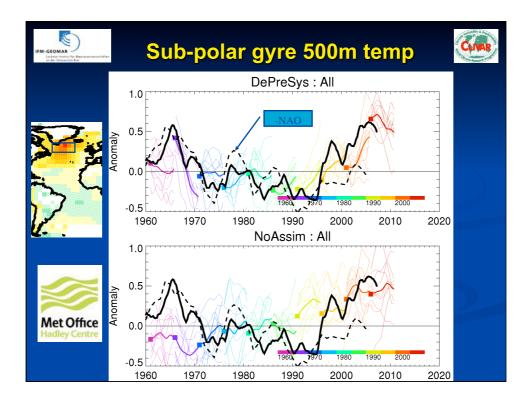
• What is then on the 'agenda'?




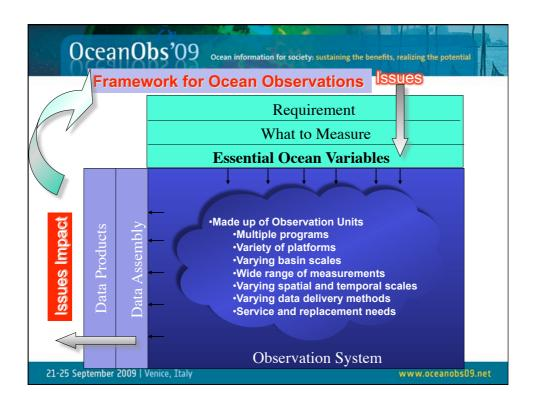





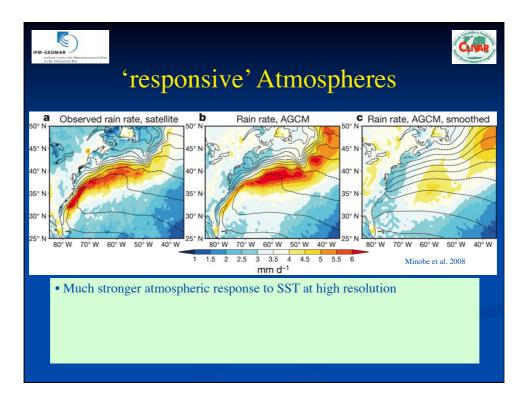





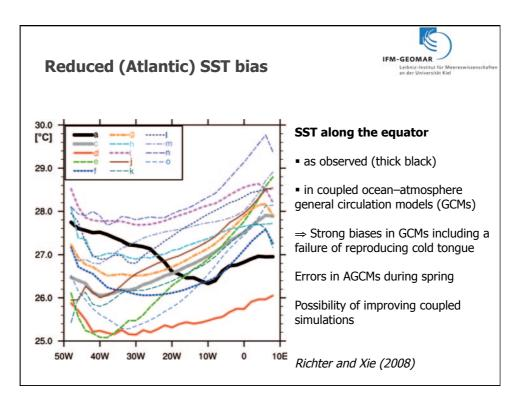


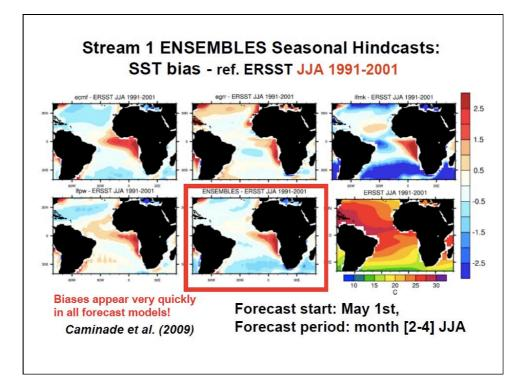


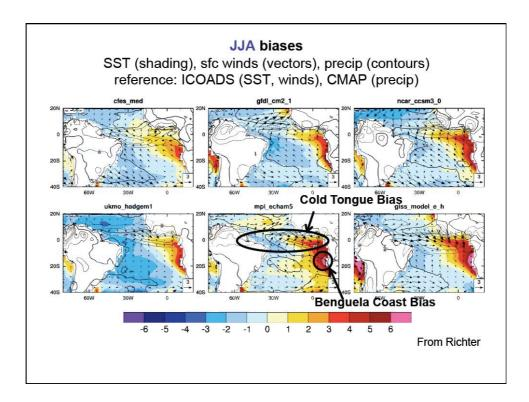




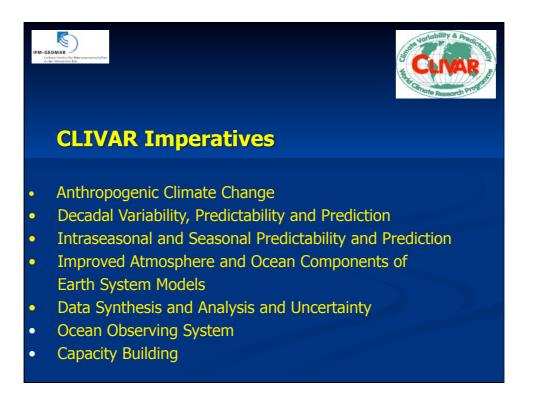








Workshop on Coupled Ocean-Atmosphere-Land Processes in the Tropical Atlantic Wednesday 23 (noon) – Friday 25 (noon) March 2011, Miami (appended to the VOCALS meeting March 21-23) Wednesday: Large-Scale Overview (pm) - Tropical Pacific and Atlantic climates: The problems with CGCMs Ocean-atmosphere-land interactions in the tropical Atlantic Thursday: Southeastern Atlantic Regional Climate (am)/ Process Studies (pm) - The southeastern Atlantic: Subsidence, aerosol and cloud systems The southeastern Atlantic: Upwelling system and ocean eddy field - Ocean-atmosphere-land interactions in the Pacific: The lessons from VOCALS - Field experiments/observational work • Friday: Climate Change and and Planning (am) - Climate Change projections in the (sub) tropical Atlantic Discussions in break-out and plenary modes



IM-GOMAR Hereitanter Ar Vaneseert	Anthropogenic Climate Change – Long term change – Natural versus forced variability – Regional phenomena and impacts – Extremes	CLIVAR Imperatives
•	 Decadal Variability, Predictability and Prediction Determination of predictability Mechanisms of variability Role of oceans Adequacy of observing system Initialization Monsoons Extremes - drought 	
•	 Intraseasonal and Seasonal Predictability and Predictability	iction

