

ILMATIETEEN LAITOS Meteorologiska institutet Finnish meteorological institute

#### Implementing Weather Object Editor for SmartMet II

21<sup>st</sup> EGOWS, ECMWF, Reading, UK

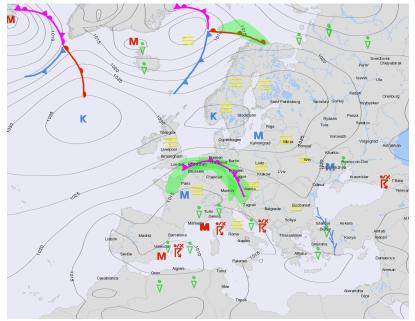
Ilkka Rinne, Finnish Meteorological Institute





#### Scope: Meteorological Objects

- (Weather) conceptual models, sensible weather objects, synoptic features, areas for specific type of weather conditions, severe weather warnings, ...
- Semantically rich *abstractions* of the observed and predicted weather phenomena and their development in time.



A map (stationary image, animation) is only one type of presentation of the modelled objects.

 For different audiences: meteorologists, flight personnel, public safety and rescue officials, other citizens,...

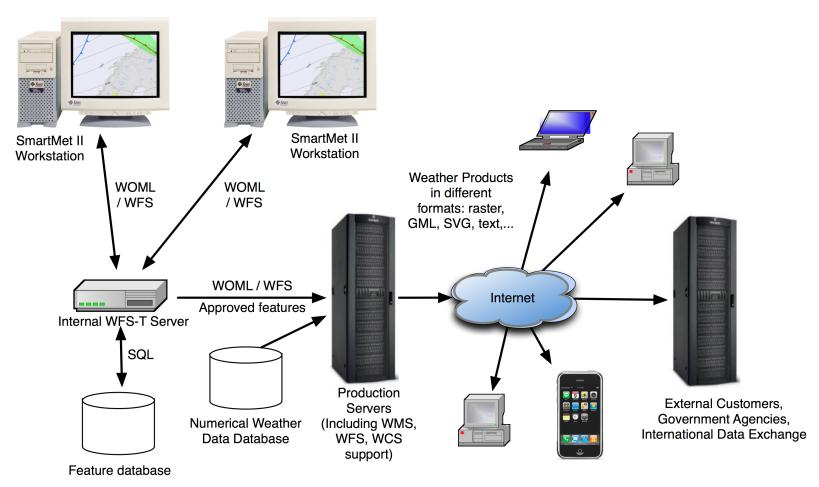


## Meteorological Objects as GML Features

- GML Feature is a good implementation model for identifiable weather abstraction entities:
  - Geospatial location and shape as functions of time.
  - Standard base language, standard access protocol (OGC Web Feature Service).
  - Integration with other GML based data.
- An open XML-based format is ideal for postprocessing:
  - Transformations into different text and XML based formats using XSLT.
  - Machine validatable, still human-readable (in theory, at least).
- Thus: Weather Objects Modelling Language (WOML)

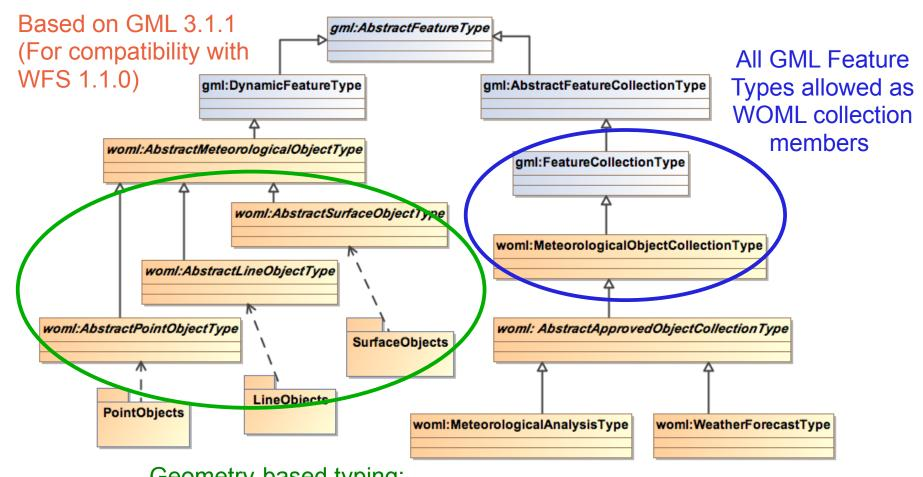


# WOML as a common conceptual model for weather analyses or forecasts





#### WOML Core Types



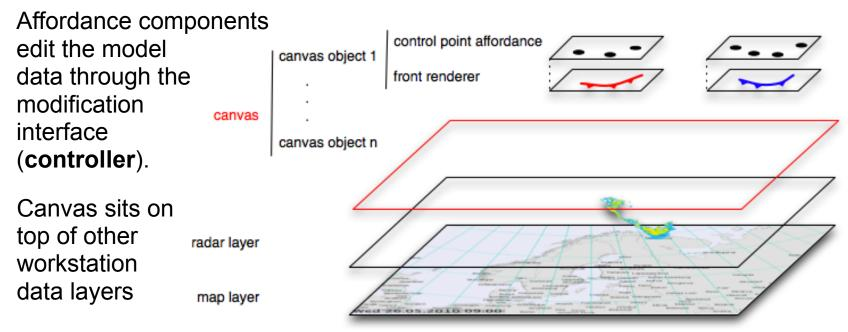
Geometry-based typing: Extended types can at least be properly geo-located



#### WOML Editor Components, Case: Fronts

Geometry and other front properties in **model** classes, control point editing operations exposed through a special modification interface.

Renderer components determine feature visualization (**view**).



#### Model-View-Controller (MVC)

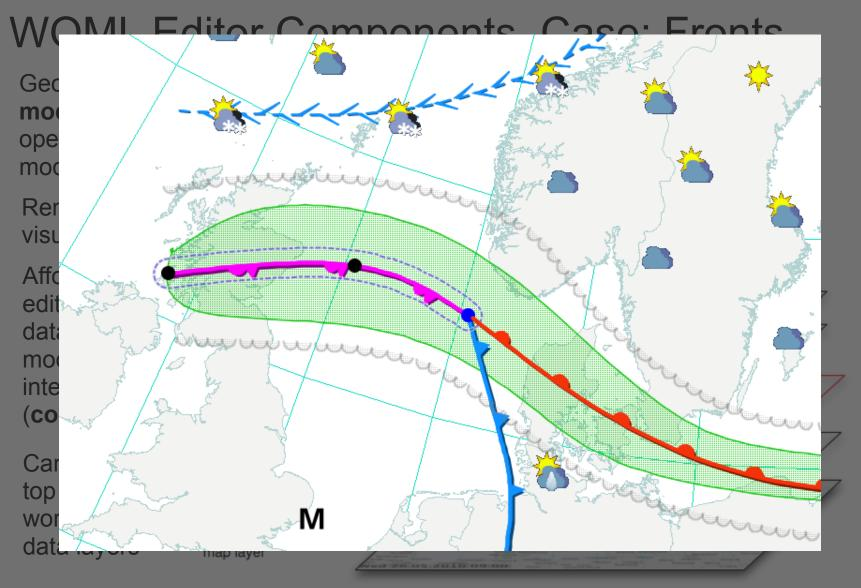
WarmFront

ControlPointControllable

ColdFront



ILMATIETEEN LAITOS METEOROLOGISKA INSTITUTET FINNISH METEOROLOGICAL INSTITUTE





#### Feature Portrayal – GML into images

- OGC Standards: Styled Layer Descriptor (SLD) and Symbology Encoding (SE)
  - SLD: Enable style binding for WMS layers
    - Typically WFS or WCS services as back-ends
  - SE: define styling rules for features and (grid) coverages (compare: CSS & HTML)
- Unfortunately SE is currently not rich enough for defining front decorations and some other more complex visualizations
  - Rendering rules for WOML objects in SmartMet II WOML Editor are hard-coded for now.
  - Hopefully this will change in the future.

# Accessing WOML Data

- Weather object forecasts and analyses stored on the server in WOML format.
- Service plugin in SmartMet II for reading/writing the WOML data using HTTP.
  - WFS(-T) server side solution under construction
- Apache XMLBeans used for XML Java class mapping: automatically generated access library based on given XML Schema files.
- Weather object model classes wrap the generated classes and add
  - convenience access methods,
  - undo/redo support (via stored feature states), and
  - sending data change events to view components 31.05.10



#### Editor undo/redo using Java StateEditable

- The controller components decide which user actions should be undoable (feature state has changed significantly).
- Model classes provide feature data state snapshots using XML serialization.
- Serialized pre and post states of the modified features are stored in the Java Swing undo stack for future undo/redo actions.
  - Only for the modified features, not the whole forecast.
  - On add or remove feature the whole forecast state is stored.
- Upon undo action, the current contents of the changed feature are replaced with the stored pre state.

#### **Editor: Still Under Construction**

- Proper handling of dynamic Features
  - Objects moving and changing in time ("dynamic")
  - Can be expressed in WOML features using gml:history property, support missing for now in the editor.
- Forecast / analysis metadata editor
  - Forecast begin & end times, used reference data (numerical models, satellite images etc..).
  - Stored in WOML forecast & analysis objects.
    - Displaying the forecasts together with the data fields actually used for creating them.
  - Available in WOML, very basic implementation in the editor.



## Editor: Still Under Construction (2)

- Uncertainty areas
  - Degree of forecaster's confidence in the objects existing and being located within a geospatial area at certain point of time.
  - Available in WOML, not supported in the editor yet.
- Forecast / analysis browser
  - Find created forecasts and analyses, use as basis for new ones.
  - Currently only very basic indication of previously created data available in workstation timeline control.
  - Requires server interface with good search and preview capabilities (WFS + WMS would be optimal).



#### Next: Aviation Weather Forecasts

- The Smartmet II WOML Editor is extended for creating graphical weather forecasts for aviation
  - SigWx (SWC) charts
  - Graphical cross sections between two locations
  - Graphical vertical profile forecast for a single location
- Model based on
  - Weather Information Exchange Model (WXXM) defined by Eurocontrol (SESAR) and FAA (NNEW) version 1.1.1
  - Current WOML features
- Work currently in early design stage.



#### Resources

#### A brand new WOML Home:

- http://agora.fmi.fi/display/WOML/
- Documentation, schemas, WOML-Java, presentations
- Including this presentation
- Feature Portrayal in Met: OGC MetOcean DWG TWiki
  - http://external.opengeospatial.org/twiki\_public/bin/view/ MetOceanDWG/FeatureAndCoveragePortrayal
  - Met community requirements for SLD/SE
  - Still missing a lot of examples, please contribute!
- Apache XMLBeans: http://xmlbeans.apache.org/