#### Limited-area ensemble activities at ARPA-SIMC:

## present status and future plans of the COSMO-LEPS system

#### Andrea Montani,

#### Davide Cesari, Tommaso Diomede, Chiara Marsigli, Tiziana Paccagnella ARPA-SIMC

HydroMeteoClimate Regional Service of Emilia-Romagna, Bologna, Italy

12<sup>th</sup> Workshop on Meteorological Operational Systems Reading, 2-6 November 2009



A.Montani; The COSMO-LEPS system 12<sup>th</sup> MOS - Reading – 2-6 November 2009



## Outline

- Introduction and present status.
- Use of observations:
  - > time-series verification of COSMO-LEPS using SYNOP;
  - comparison of COSMO-LEPS and ECMWF EPS using a high-resolution network;
  - > calibration of COSMO-LEPS.
- Present activity:
  - > experimental suite at 7km;
  - COSMO-LEPS for TIGGE-LAM.
- Future plans.





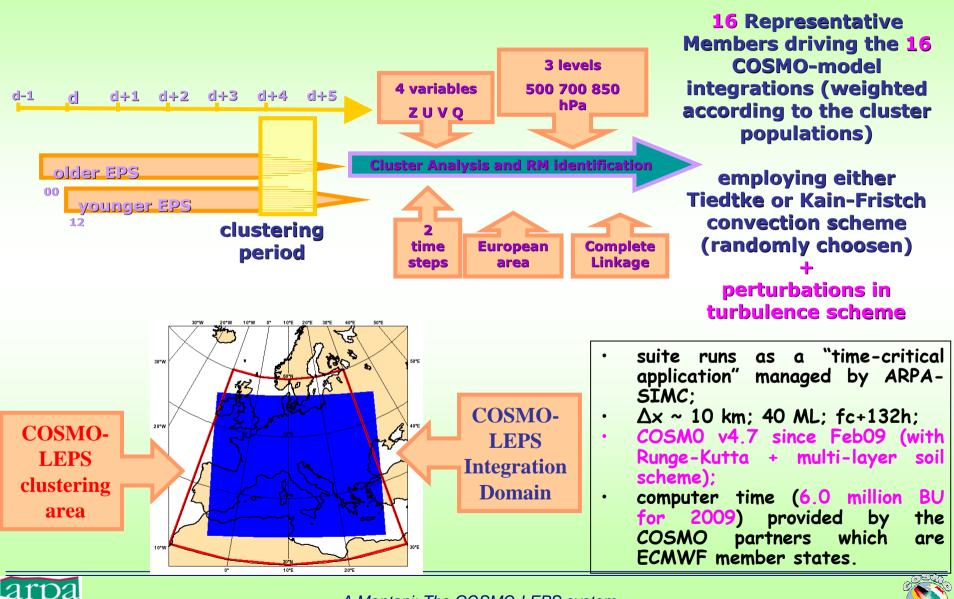
## **COSMO-LEPS (developed at ARPA-SIMC)**

- What is it?
- It is a Limited-area Ensemble Prediction System (LEPS), based on COSMO-model and implemented within COSMO (COnsortium for Small-scale Modelling, including Germany, Greece, Italy, Poland, Romania, Russia, Switzerland).
- Why?
- It was developed to combine the advantages of global-model ensembles with the high-resolution details gained by the LAMs, so as to identify the possible occurrence of highimpact and localised weather events (heavy rainfall, strong winds, temperature anomalies, snowfall, ...)
- → generation of COSMO-LEPS to improve the forecast of high-impact weather in the short and early-medium range (up to fc+132h)





#### **COSMO-LEPS suite @ ECMWF: present status**

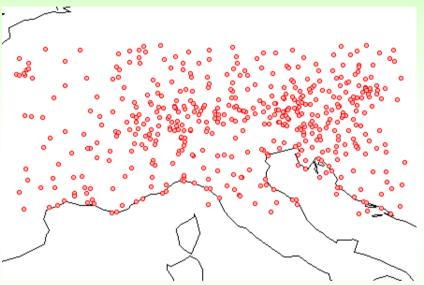






## **Time-series verification of COSMO-LEPS**





Main	features:

	variable:	12h cumulated precip (18-06, 06-18 UTC);
	period :	from Dec 2002 to Jul 2009;
	region:	43-50N, 2-18E (MAP D-PHASE area);
	method:	nearest grid point; no-weighted fcst;
~	obs:	synop reports (about 470 stations/day);
	fcst ranges	: 6-18h, 18-30h,, 102-114h, 114-126h;
	thresholds:	1, 5, 10, 15, <i>25, 50</i> mm/12h;
	system:	COSMO-LEPS;
	scores:	ROC area, RPSS, Outliers,

#### both monthly and seasonal scores were computed

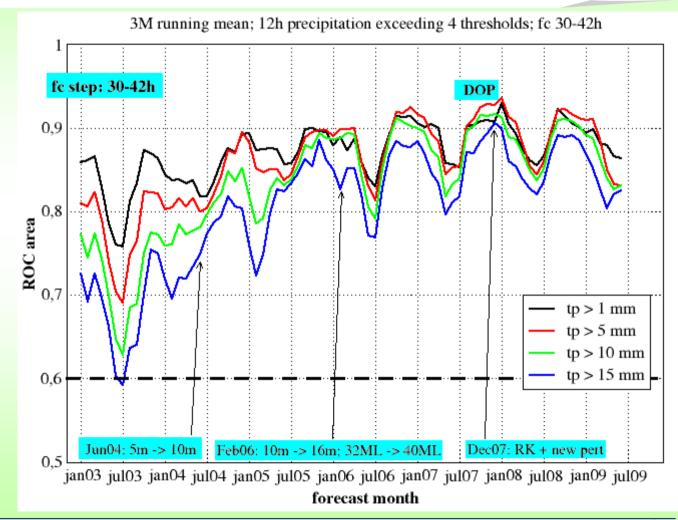




### **ROC** area: time series + seasonal scores

> Area under the curve in the HIT rate vs FAR diagram; the higher, the better ...

- > Performance of the system assessed as **time-series** and for the **last 5 summers** ("event" 10 mm/12h).
- Improvement of performance detectable for all thresholds along the years;
- Good performance during DOP 2007 and some positive impact after 2007 system upgrades.
- Scores in 2009 similar to those of last year (slight worsening for the highest threshold).



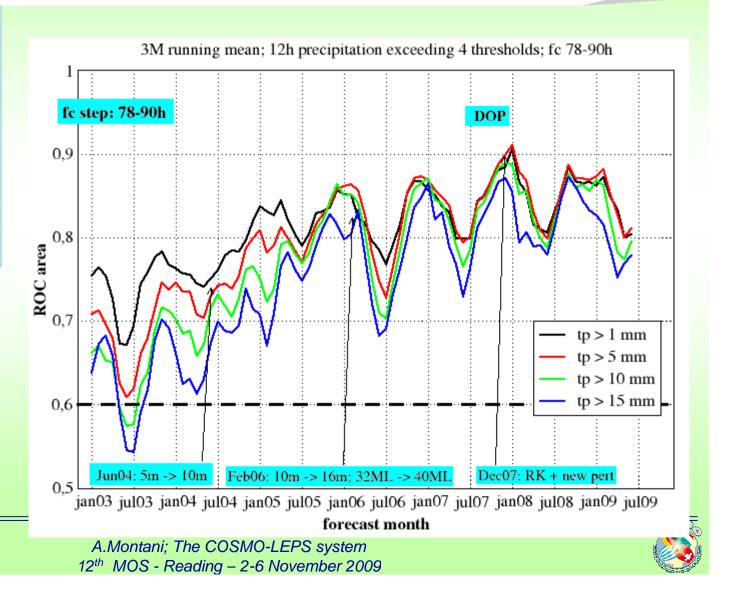




#### **ROC** area: time series + seasonal scores

> Area under the curve in the HIT rate vs FAR diagram; the higher, the better ...

- > Performance of the system assessed as **time-series** and for the **last 5 summers** ("event" 10 mm/12h).
- Improvement of performance detectable for all thresholds along the years;
- Good performance during DOP 2007 and some positive impact after 2007 system upgrades.
- Scores in 2009 similar to those of last year (slight worsening for the highest threshold).

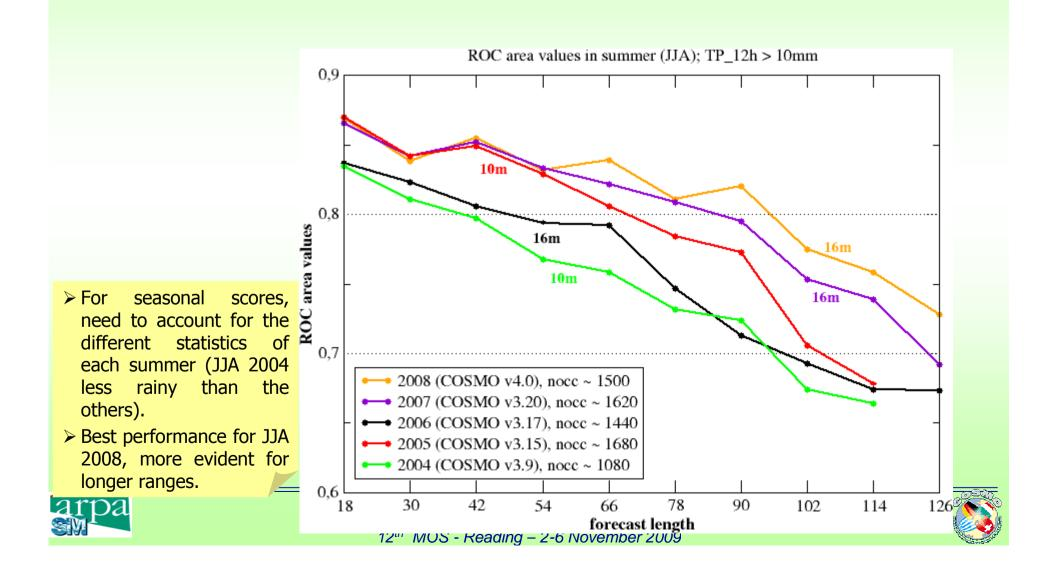




#### **ROC** area: time series + seasonal scores

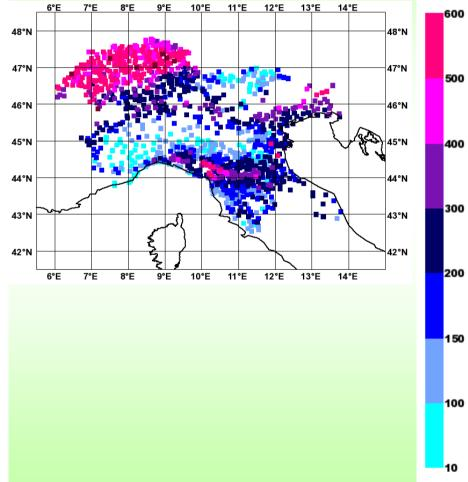
> Area under the curve in the HIT rate vs FAR diagram; the higher, the better ...

> Performance of the system assessed as **time-series** and for the **last 5 summers** ("event" 10 mm/12h).



## **Comparison of COSMO-LEPS and ECMWF EPS**

#### high-resolution network



#### Main features:

variable: 24h cumulated precip (06-06 UTC);
 period: MAM 2009;
 region: Switzerland, Northern Italy;
 method: BOXES (1.0 x 1.0);
 obs: COSMO network (1400 stations x day);
 fcst ranges: 18-42h, 42-66h, 66-90h, 90-114h;
 thresholds: 1, 10, 20, 30, 50, 100 mm/24h;
 systems:
 COSMO-LEPS (16m, 10 km, 40 ML)
 full EPS (51m, 50 km, 62 ML)





## **Verification of the distributions**

The verification has been made in terms of:

- Average value
- Maximum value
- 50th percentile (Median)
- 75<sup>th,</sup> 90<sup>th</sup>, 95<sup>th</sup> percentiles

Station observation
Grid point forecast

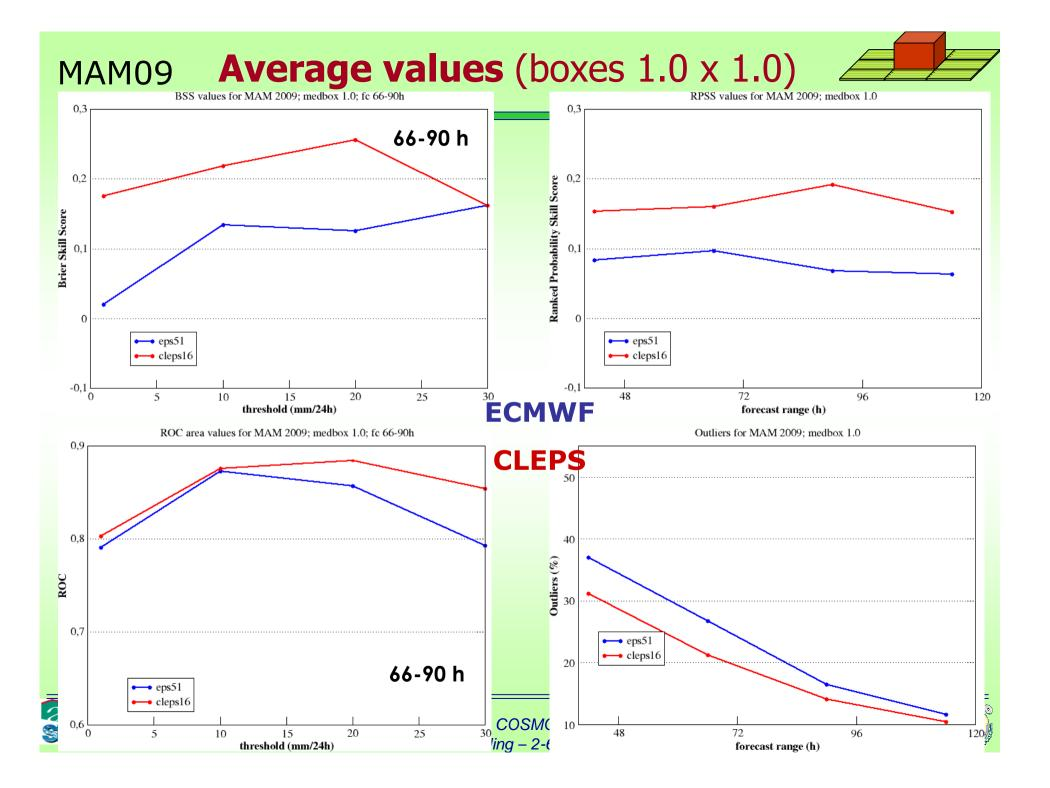
in a box

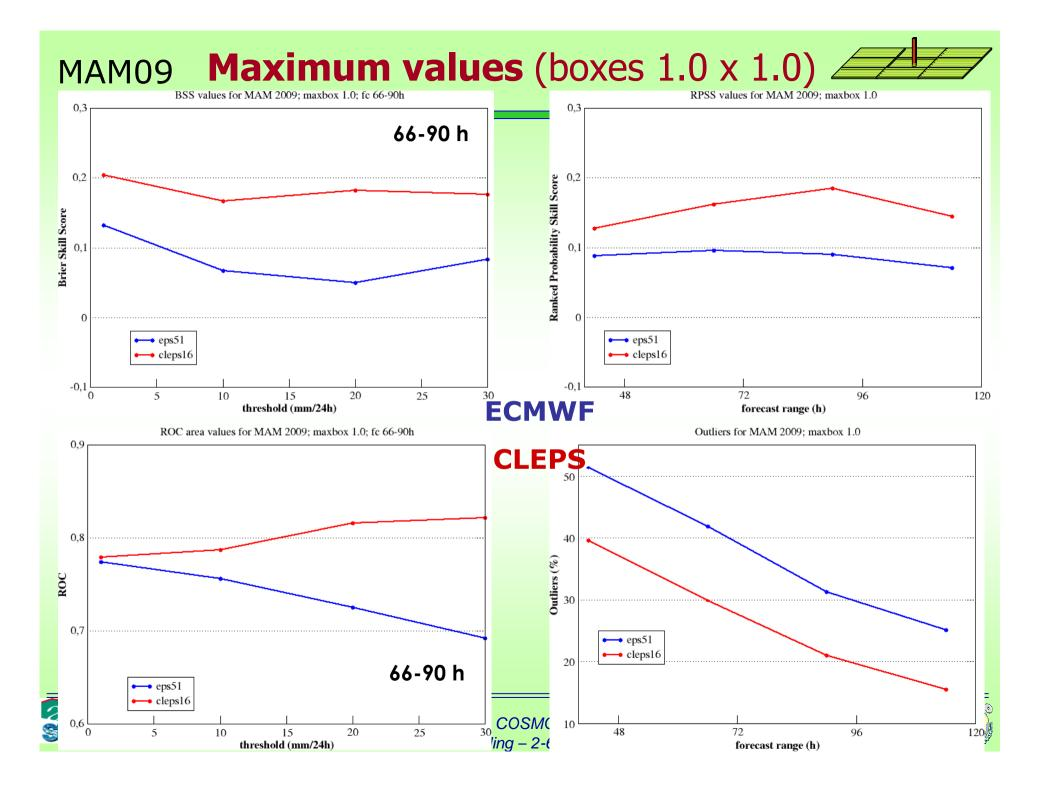
#### two measures of precipitation:

- the cumulative volume of water deployed over a specific region;
- the rainfall peaks occurring within the same region.









## **Calibration of COSMO-LEPS**

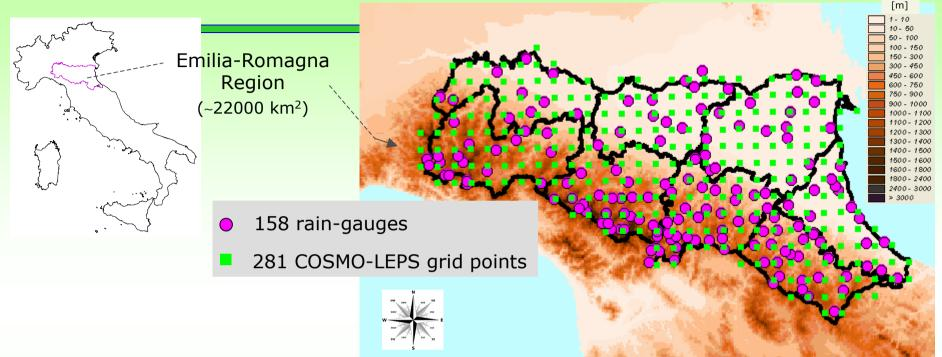
Why? To improve COSMO-LEPS quantitative precipitation forecasts (QPFs), so as to provide calibrated QPFs to be mainly used as an input to hydrologic models.

→ need to develop and apply a calibration strategy to the ensemble output





## **Calibration strategy – data collection**



#### Observations

- Emilia-Romagna Region
- 24-h precipitation (08-08 UTC), 1970-2007

#### • COSMO-LEPS reforecasts (performed by MeteoSwiss)

- 30 years: 1971-2000
- 1 member, nested on 6-hourly ERA40 analyses, COSMO v4.0
- 1 run every third day (+90h)

#### COSMO-LEPS operational QPFs

• 5 years: 2003-2007



#### **Calibration strategy – methodologies**

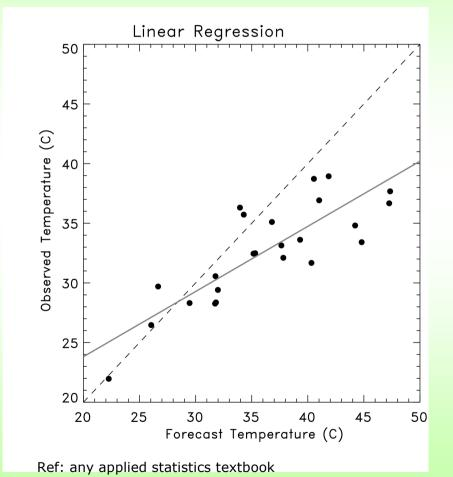
- Choice of methodologies which enable a calibration of 24-h QPFs, not only of the probabilities of exceeding a threshold.
- Tested methods:
  - Cumulative Distribution Function (CDF) based corrections
  - Linear Regression
  - Analogues (based on the similarity of forecast precipitation fields)





#### **Calibration strategy – methodologies**

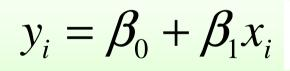
#### **Linear Regression**



For each model grid point:

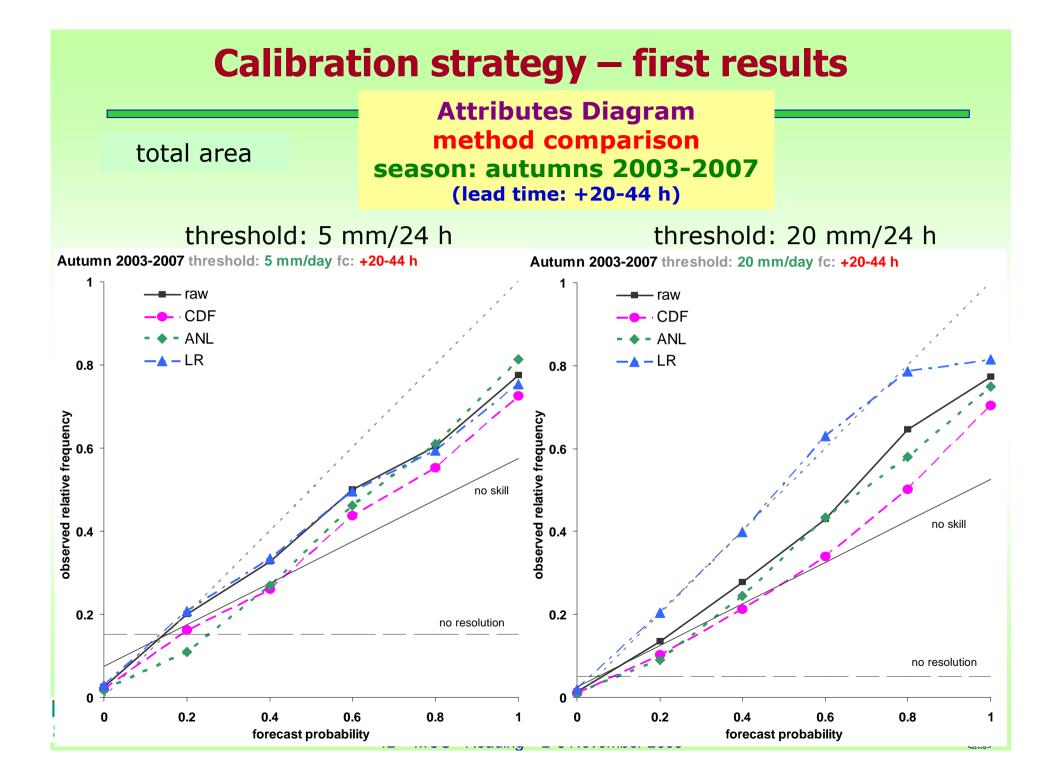
x-axis: COSMO-LEPS reforecasts

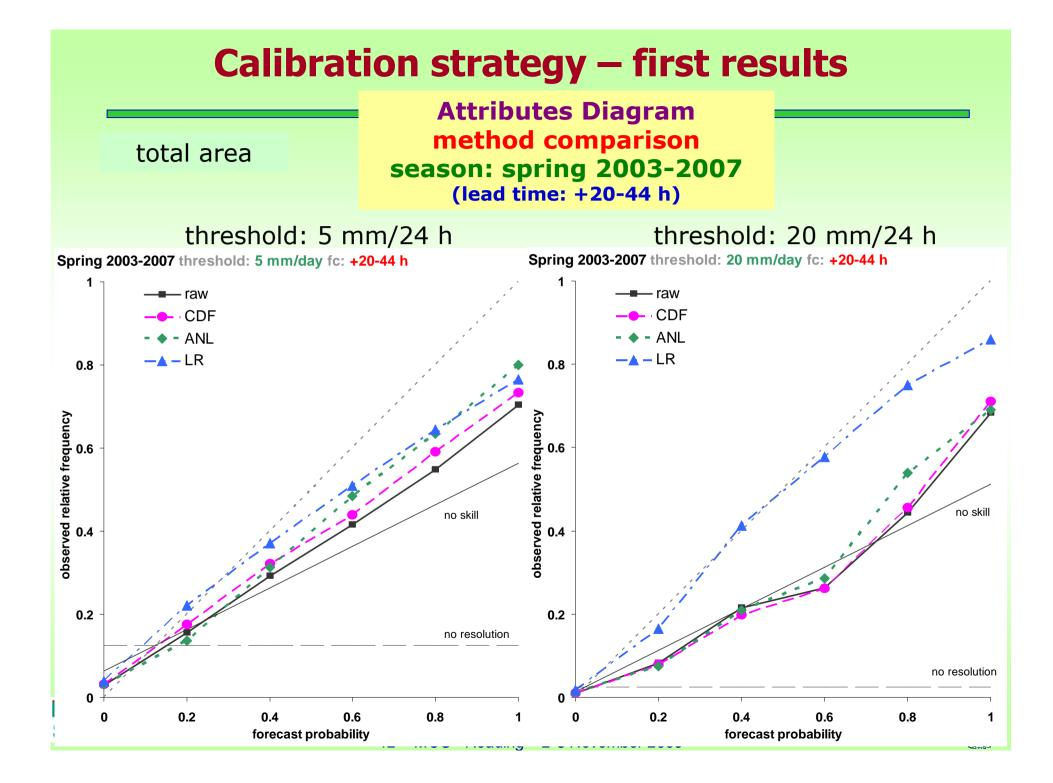
y-axis: historical observations











#### **Present activity**

- 1) Implementation of COSMO-LEPS at 7 km 🖄
- 2) COSMO-LEPS for TIGGE-LAM





#### **Implementation of COSMO-LEPS at 7 km**

Why? - to improve the forecast of near-surface parameters - to keep the "resolution gap" vs ECMWF EPS

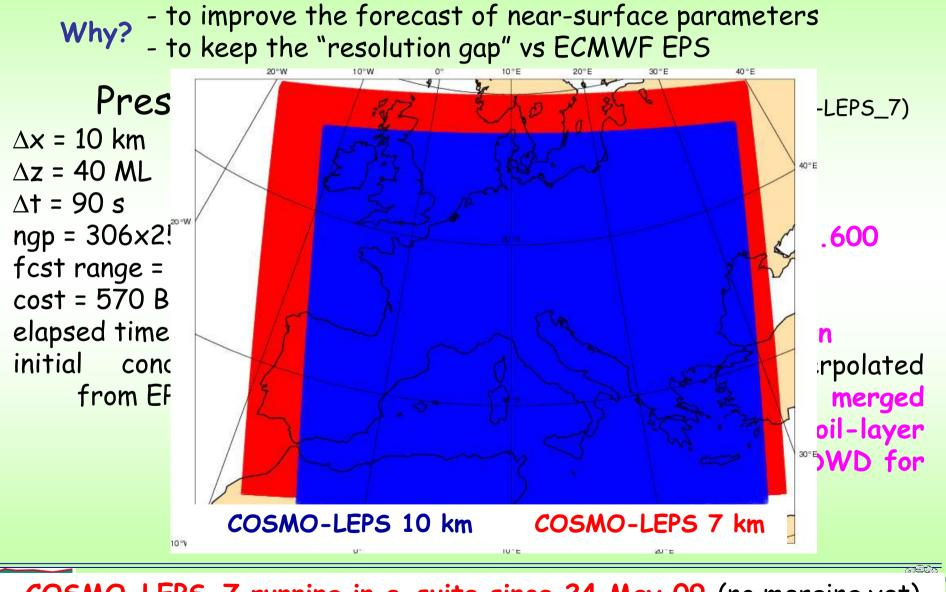
#### Present system

 $\Delta x = 10 \text{ km}$   $\Delta z = 40 \text{ ML}$   $\Delta t = 90 \text{ s}$   $ngp = 306 \times 258 \times 40 = 3.157.920$  fcst range = 132h cost = 570 BU x run elapsed time = 25 min/runinitial conditions: interpolated from EPS members

New system (COSMO-LEPS\_7)  $\Delta x = 7 \text{ km}$  $\Delta z = 40 ML$  $\Delta t = 60 s$  $ngp = 511 \times 415 \times 40 = 8.482.600$ fcst range = 132h cost = 2100 BU x run elapsed time = 48 min/run initial conditions: interpolated from EPS members merged with surface and soil-layer fields produced at DWD for COSMO-EU

COSMO-LEPS\_7 running in e-suite since 24 May 09 (no merging yet)

#### **Implementation of COSMO-LEPS at 7 km**



COSMO-LEPS\_7 running in e-suite since 24 May 09 (no merging yet)

## COSMO-LEPS\_10 (oper) vs COSMO-LEPS\_7 (exp)

- Observations: SYNOP reports over either MAP D-PHASE region (450 reports/day) or the FULL-DOMAIN (1400 reports/day).
- > Method: nearest grid point; no-weighted fcst.

#### Deterministic verification of T2M ensemble mean

- > Variable: 2-metre temperature.
- Period: 3 months, from 24/5 to 24/8/2009.
- ➢ Forecast ranges: fc+6h, fc+12h, ..., fc+132h.
- Scores: root-mean-square error, bias.

# Probabilistic verification of 12-hour cumulated precipitation

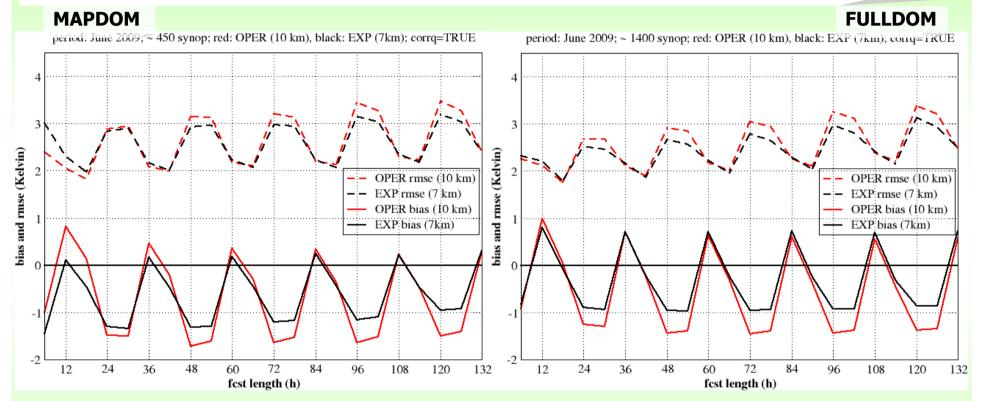
- > Variable:12h cumulated precipitation (18-06, 06-18 UTC).
- > Period: 2 months, June and July 2009.
- ➢ Forecast ranges: fc 6-18h, fc 18-30h, ..., fc 114-126h.
- Scores: ROC area, BSS, RPSS, Outliers.
- > Thresholds: 1, 5, 10, 15, 25, 50 mm/12h.





## **Bias and rmse of T2M Ensemble Mean**

- > Consider bias and rmse for June 2009.
- > T2m forecasts are corrected with height.

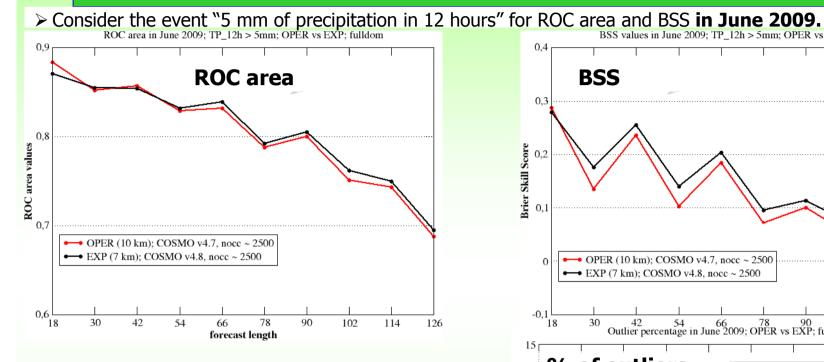


- > Bias closer to zero and lower rmse for the 7-km suite.
- > Improvement is not "massive", but detectable for all forecast ranges, especially for day-time verification.
- > For both models, lower rmse over the FULL domain in comparison with the MAP D-PHASE domain.
- > The signal is stable (similar scores for 1-month or 3-month verification).

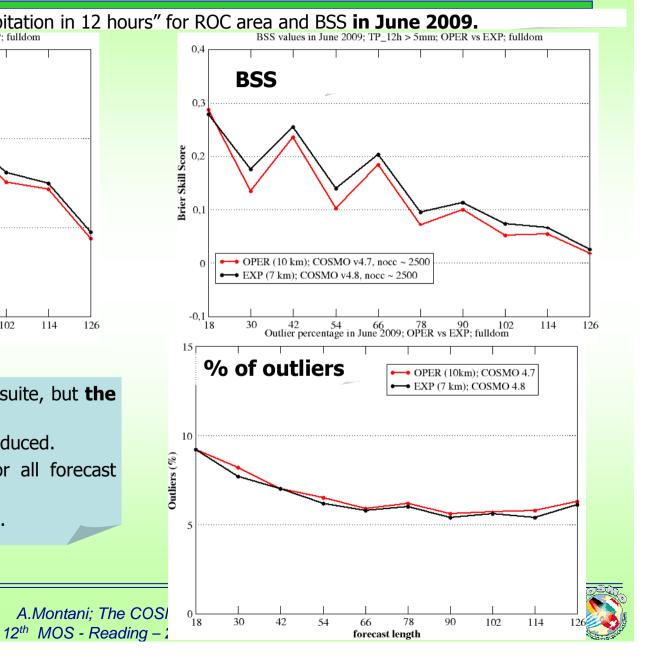




#### ROC area, BSS, OUTL for 12-hour tp (FULLDOM)



- > Slightly better results for the 7-km suite, but **the** gap is very small.
- $\succ$  Percentage of outliers almost not reduced.
- $\succ$  The improvement is detectable for all forecast ranges.
- $\succ$  Need to consider also rainy seasons.

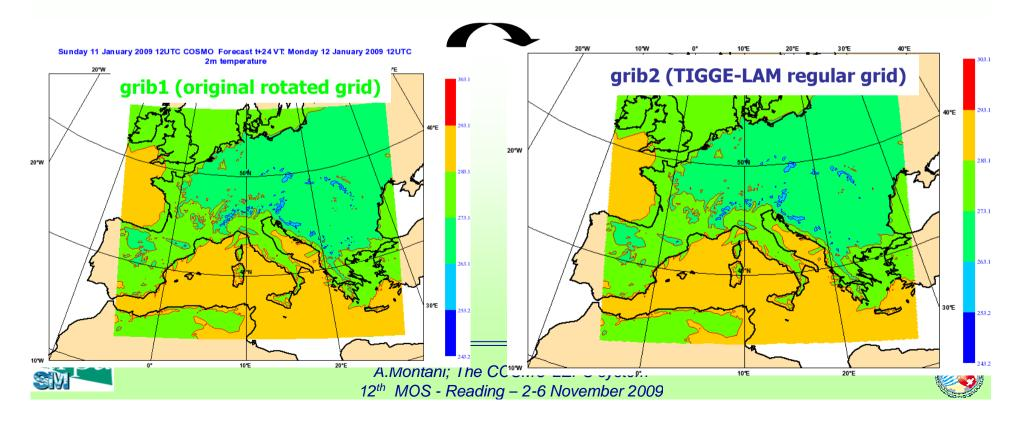




## **COSMO-LEPS for TIGGE-LAM**

#### Products:

- "high-priority" parameters (tp, t2m, td2m, u10, v10, gust10, mslp, orog, *lsm*) operationally generated for each ensemble member from fc+0h to fc+132h every 3h;
- produced, in GRIB2 format, over a regular lat/lon grid (0.1x0.1);
- already archived at ARPA-SIMC; soon archived at ECMWF.



## **Main results**

#### Time-series verification scores cannot disentangle improvements related to COSMO-LEPS upgrades from those due to better EPS boundaries; nevertheless, positive trends can be identified:

- increase in ROC area scores and reduction in outliers percentages;
- positive impact of increasing the population from 5 to 10 members (June 2004);
- some deficiencies in the skill of the system were identified after the system upgrades occurred on February 2006 (from 10 to 16 members; from 32 to 40 model levels);
- > system upgrades of December 2007 brought small but positive impact.

#### High-res verification shows better scores of COSMO-LEPS with respect to EPS in forecasting both average and maximum precipitation values within boxes.

#### As for calibration,

- both ensemble skill and calibration impact are quite variable, depending on the season and the geographical area;
- Linear Regression improves the ensemble reliability especially for higher thresholds;
- smaller (greater) impact of calibration in autumn (spring).





## **Future plans**

- **COSMO-LEPS\_7km** (operational on 1 December):
  - use the soil moisture analysis fields provided by DWD;
  - tune old perturbations and introduce new ones;
- COSMO-LEPS for TIGGE-LAM:
  - implement coding, post-processing and archiving of COSMO-LEPS output files in GRIB2 format;
  - develop "hybrid" clustering mixing ECMWF EPS and UKMO MOGREPS.
- Support calibration and verification.
- Carry on collaboration within research project (e.g. SAFEWIND).
- Towards the end of 2010, start to think about
  - COSMO-LEPS\_2.8km
  - COSMO-LEPS with 20 members





# Thank you for the attention!



