
Magics++ – meteorological graphics library generating weather maps and graphs for the web


Sylvie Lamy-Thépaut, ECMWF


The mission of the ECMWF Graphics Section is to develop and support graphical software to help researchers in the manipulation and visualisation of meteorological data.


Magics++, freely available under the Apache license, is part of this work. It enables the plotting of meteorological fields and observational data on geographical maps or Cartesian graphs, and generates these plots for a large selection of output formats.


Magics++ is now used as the graphical kernel of Metview 4 and the new ECMWF-Web project. The ECMWF-Web project will provide the forecasters of the ECMWF Member States with a tool to display products, interact with them (eg panning, zooming) and additionally distribute these same products via WMS.

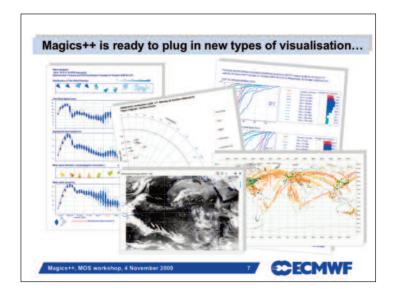







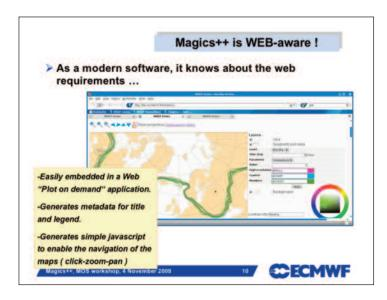







<section-header><list-item><list-item><list-item><list-item><list-item><list-item><list-item><table-container>





Magics++: our programming experience... > Autotools (configure) based installation enables easier spread of Magics++ Users are more confident to update Debian and Fedora community have or plan to package Magics++ > C++ proved again to be a good choice Already used in Metview for 15 years Fast, clear structured object-oriented code Only issue: compiler support Cairo A modern vector graphics library Backwards compatibility Important in an operational environment, but... - Can limit new developments, and slow the developments down. **CECMWF** Magics++, MOS workshop, 4 November 2009 11



Bie Edit View Higtory Bookmarks Jools Help	WREP Pretotype - Hozilia	Firefox			2
The second secon			Ý.		-
Hobliette & WREP Demo & WREP Demo	(Illac) 🐔 Magics++ Test 🖸 E	CHWF Prod	oth		
CECMWF Predects Layers Proje	ctions				
Products - Procipitation : HSLP	1007		OProbe		
1779 47712	Layers	•	Clearest and point Total Precipitations Heats size level precipite	40 50° W 68 70° W 9. m 102425 Pa	
			OEpsgram		
> X - >	Hitari tana legal pressarite	-	Delett BPS and part 48 % Defensional Finecast and 6 UTC	PS Distribution 20082030	
P	a Radgeweit	Jest			
Easy description of layers usi	ing	5	Total Precipitation (mm/d	en)	11
MagML/JSON both Metview-li	ko b		Generation o	f Javascrip the Maps.	t to

