ECMWF/GRAS SAF workshop on: Assimilation of GPS Radio-Occultation Measurements

The Work of the GRAS SAF

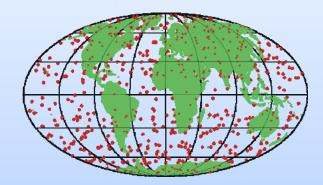
Kent Bækgaard Lauritsen DMI, Copenhagen, Denmark

GRAS SAF

AGROM, 16-18 June 2008

Outline

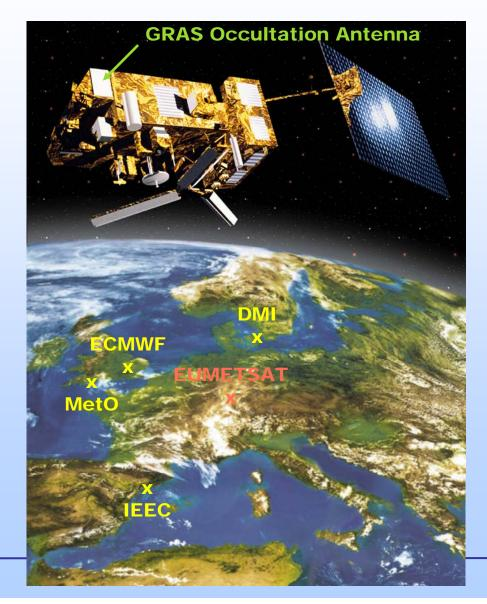
- The GRAS SAF Project
 - Operational Processing and Archiving Center
 - NRT, Offline and Climate Products
- ROPP software package
 - 2D bending angle operators
- Analyses of GRAS data from MetOp
- Climate applications of RO data
- Surface reflections
- Summary





The GRAS Instrument on MetOp

MetOp: successfully launched on Oct 19, 2006



GRAS: built by Saab Space, Sweden (2 R & 2 S channels; raw sampling)

GRAS Antennas



GRAS Electronics



GRAS: Global navigation satellite system Receiver for Atmospheric Sounding

GRAS SAF Consortium

Global navigation satellite system	า
Receiver for	
A tmospheric	
Sounding	
(instrument on MetOp)	

Satellite Application Facility (of EUMETSAT)

Leading Entity: Danish Meteorological Institute (Copenhagen, Denmark)

Kent B. Lauritsen (Project Manager), Hans Gleisner, Rune Larsen (Operations Manager), Frans Rubek, Stig Syndergaard, Martin B. Sørensen

Partners: ECMWF (Reading, UK) Sean Healy

> Institute d'Estudis Espacials de Catalunya (IEEC, Barcelona, Spain) Estel Cardellach, Santi Oliveras, Antonio Rius

Met Office (Exeter, UK) Dave Offiler, Huw Lewis, Michael Rennie

GRAS SAF



Associate Scientist: Josep Aparicio (MSC)

The GRAS SAF Objectives

EUMETSAT-funded project that develops an operational radio occultation system based on RO data from the GRAS instrument onboard MetOp

Led by DMI, Denmark, with three partner institutes: 1) ECMWF, 2) IEEC (Barcelona), 3) Met Office

Objectives

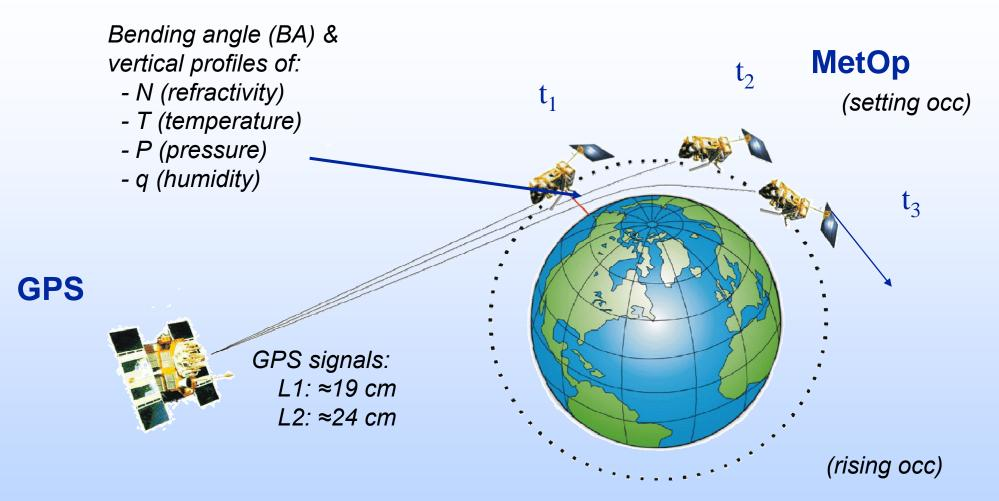
Operational processing and archiving center for GRAS radio occultation data

Center for knowledge of RO processing and related research

Deliver NWP assimilation software (**ROPP**) and radio occultation data products:

- operational products in **NRT** (refractivity, temperature, pressure, humidity profiles)
- offline products, monthly (reprocessed, improved profiles)
- climate products: e.g., maps of refractivity, temperature, geopotential height

Atmosphere Profiling by Radio Occultation (RO)

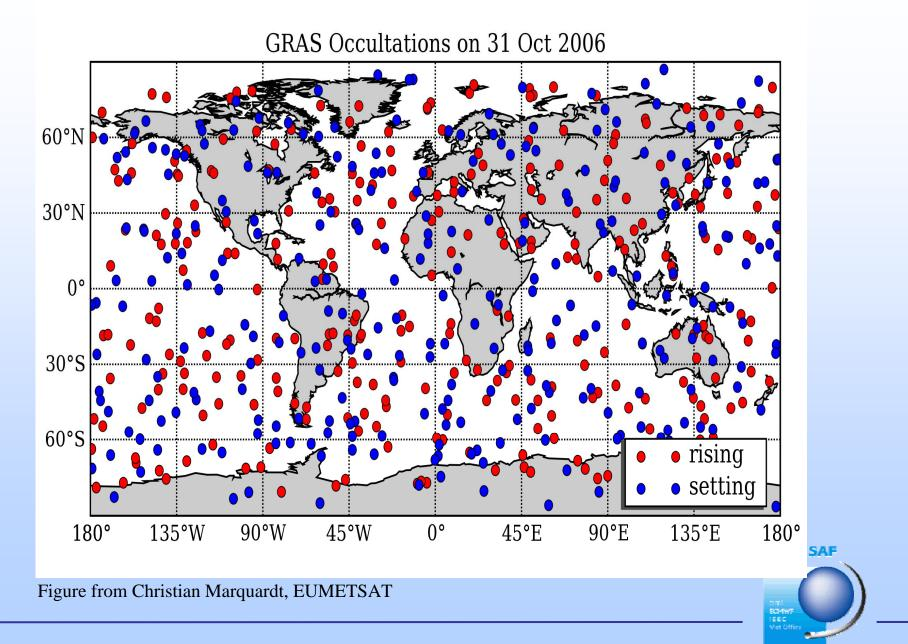


While a GPS satellite 'sets' or 'rises' behind the horizon:

- > Additional bending of the GPS signal's ray path due to refraction in the atmosphere
- > The GPS receiver measures the excess Doppler shift



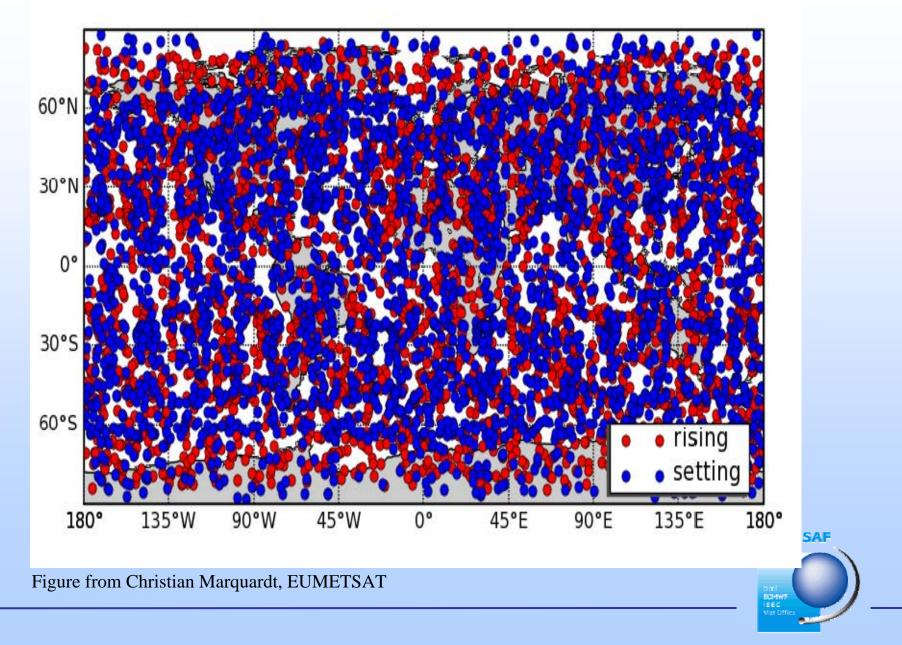
GRAS Occultations: 1 day (~650 occ's)



7

GRAS Occultations: 9 days

(9 days: 27/28 Dec 2006, 20 – 26 February 2007, ~ 5600+ occultations)



Advantages of GPS Atmosphere Profiling

Absolute measurement

The radio occultation (RO) technique needs <u>no calibration</u>. The basics of the observation is a <u>measurement of time</u>.

Global coverage

The geometry of the observation for one satellite leads to <u>evenly distributed data</u> on a 24-hour interval. Observations over land and oceans (covering about 70% of the Earth) minimize the major error source of weather forecast and climate models.

Very high vertical resolution

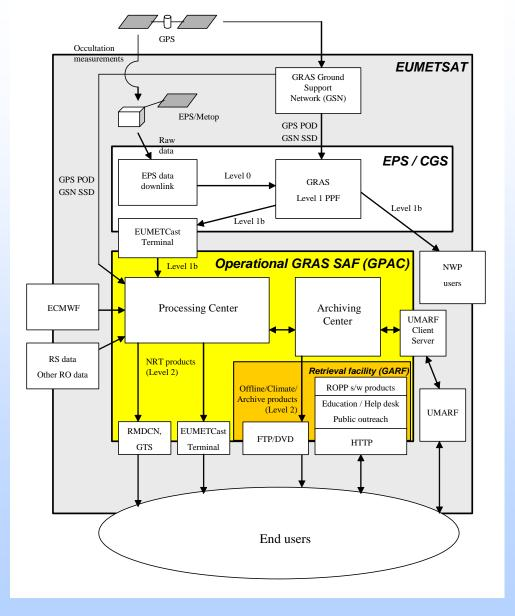
The vertical resolution when using canonical transform methods (FSI, CT2) leads to information of atmosphere phenomena with scale sizes of about <u>100-200 m</u>.

Insensitive to clouds and precipitation

The applied GPS wavelengths (L1: ≈19 cm; L2: ≈24 cm) makes the measurement transparent to clouds and rain hampering other space techniques.

EVMETSAT DTTI B2MW7 IBEC Vet Office

GRAS SAF Processing and Archiving Center



GPAC

GRAS SAF Processing and Archiving Center (Operational system at DMI for processing and archiving of products, and containing the GARF product retrieval facility)

GARF

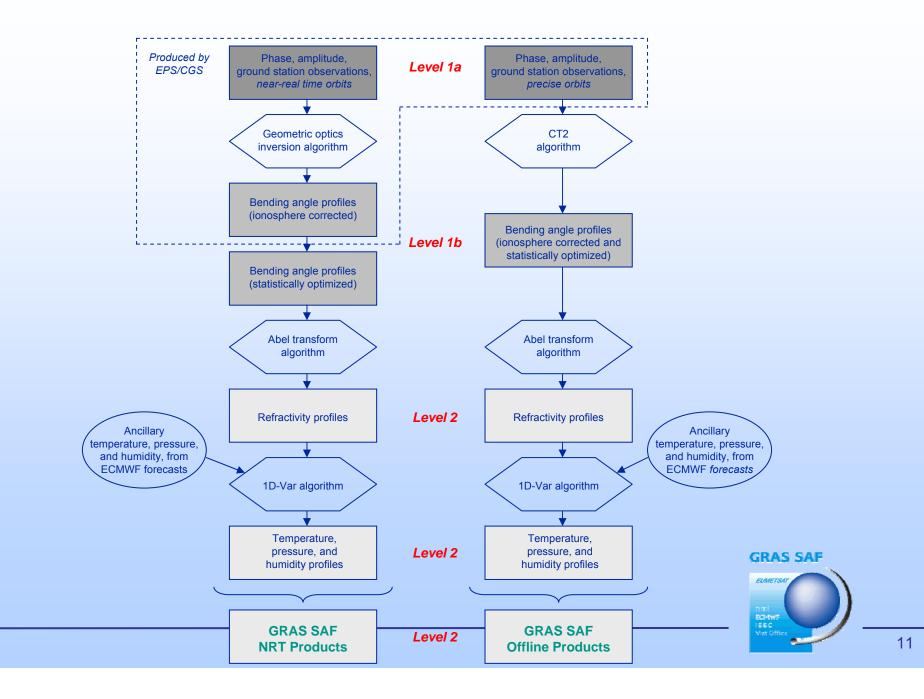
GRAS SAF Archive and Retrieval Facility (Webtool subsystem (of the operational system) for registration, helpdesk, and retrieval of data and software (ROPP) products)

ROPP

Radio Occultation Processing Package (Software deliverable to assist NWP users in using RO products)



NRT and Offline Processing Overview



GRAS SAF Main Products Overview

Data Product Characteristics Bending Angle Bending angle as a function of impact parameter (only offline) **Refractivity Profile** Neutral Refractivity as a function of height and location of the occultation Temperature, humidity, Temperature, specific humidity, pressure and error estimates and pressure profiles as a function of height and location of the occultation **Climate Data** Offline profiles (reprocessed data), and maps of refractivity, temperature, and geopotential height **ROPP** Assimilation S/W Statistically optimal 1D-Var refractivity & BA retrieval code; Forward models for 3D/4D-Var assimilation: - Plane-averaged refractivity forward model for assimilation into an NWP model

- Direct assimilation of bending angle (1D or 2D) into an NWP model GRAS SAF

ROPP Objectives



To provide users with a comprehensive software package, containing all necessary functions to preprocess RO data from CGS Level 1b files or GRAS SAF Level 2 files, plus RO-specific components to assist with the assimilation of these data.

Implemented as a set of pick'n'mix modules. Some 3rd party freeware support libraries required (e.g. netCDF)

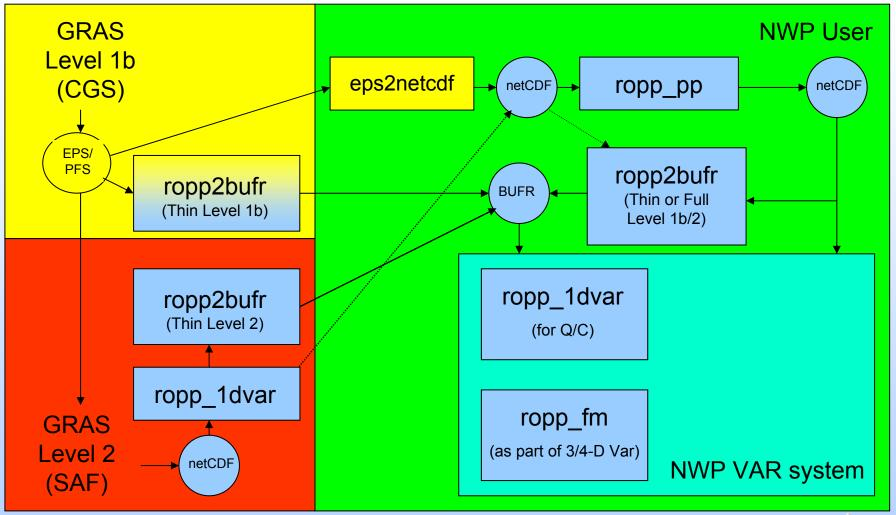
Releases

- ROPP-1 (v1.0) formally released on 12 April 2007
- Update (v1.1) formally released on 10 April 2008



ROPP Context







NWP Assimilation of GPS RO Data

Several results at Met Office and ECMWF (and M-F, MSC, NCEP, DWD) have demonstrated the **positive impact** of GPS RO on NWP forecasts;

Within the GRAS SAF:

Met Office 4D-VAR (assimilating N with 1D operator) CHAMP, GRACE-A, COSMIC RO data used operationally GRAS to be added later this year

ECMWF

4D-VAR (assimilating BA with 1D & 2D operators) COSMIC, GRACE-A, COSMIC RO data used operationally GRAS: since May 2008



Status of GRAS data

EUMETSAT:

- GRAS on MetOp performs very well (inc. raw sampling mode)
- pre-operational level 1b bending angle data: 15 March 2008
- operational level 1b bending angle data: 17 April 2008

GRAS SAF:

- refractivity data (level 2) currently being validated
- refractivity data (and thinned level 1b BA data) expected from Sept 2008
- available in BUFR file over GTS and BUFR/netCDF over EUMETCast

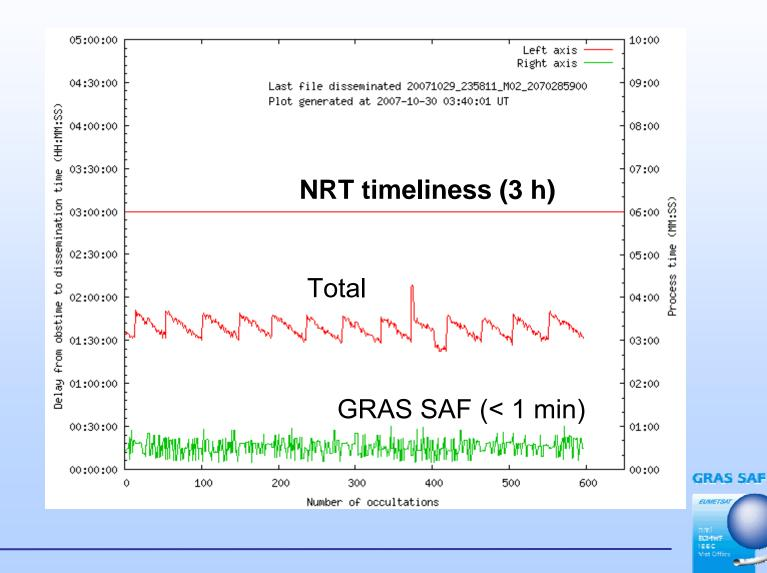
Archived GRAS SAF data will be obtainable here:

→ <u>www.grassaf.org</u>

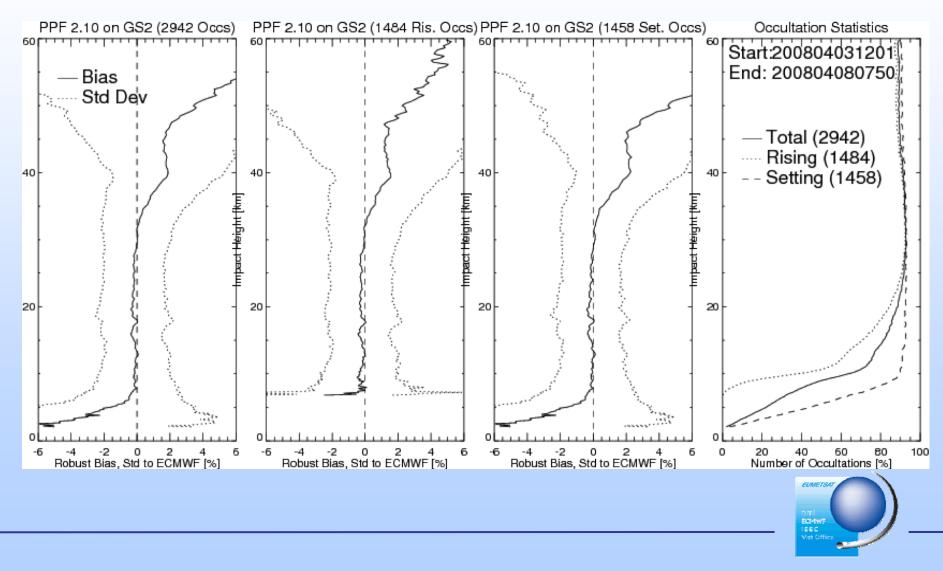


Processing times

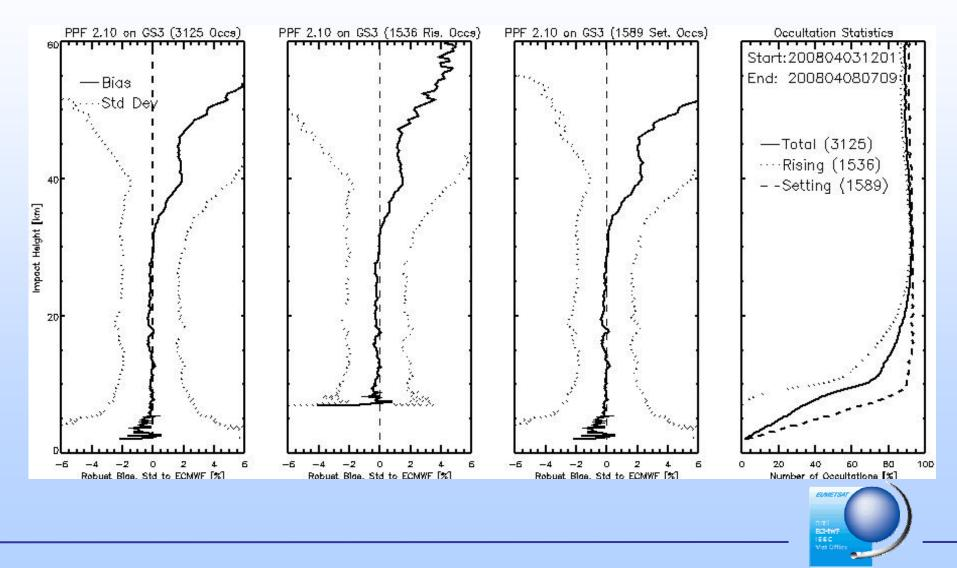
29 Oct 2007: GRAS SAF level 1b to level 2 processing and dissemination



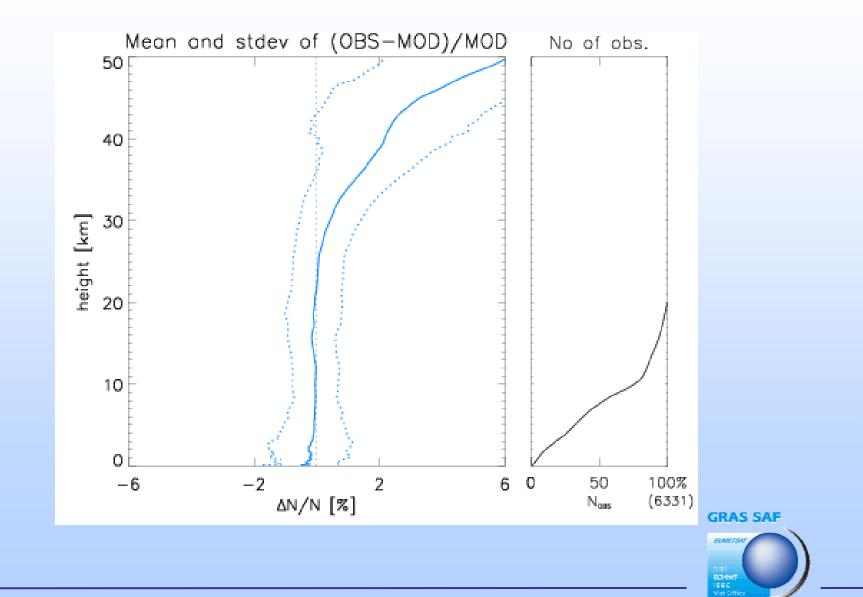
EUMETSAT bending angles (PPF 2.10)



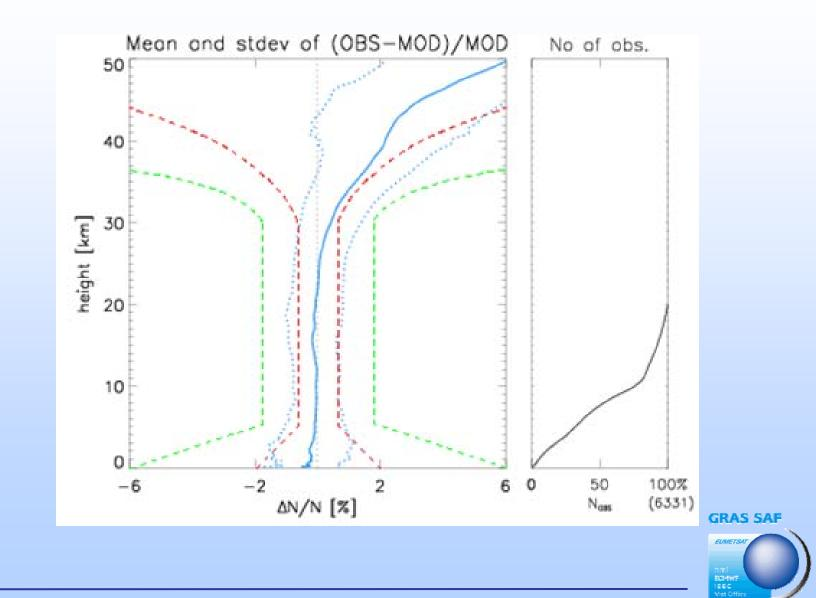
EUMETSAT BA with sorting (PPF 2.10)



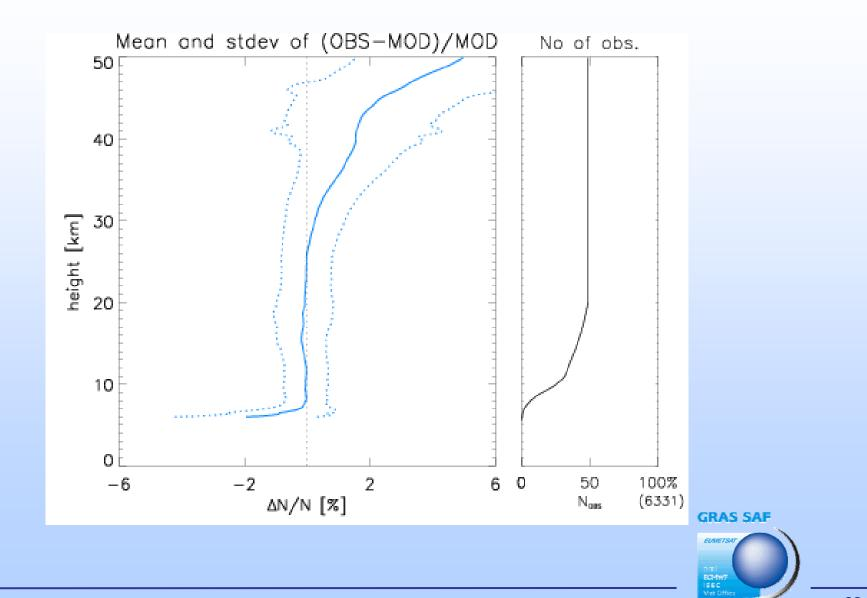
Refractivity: O-B/B (all occultations, two weeks of May)



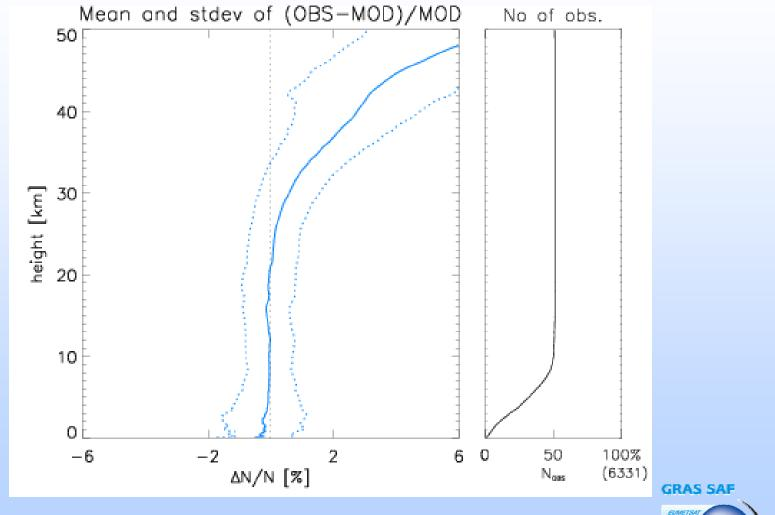
Refractivity target and threshold accuracies



Rising only

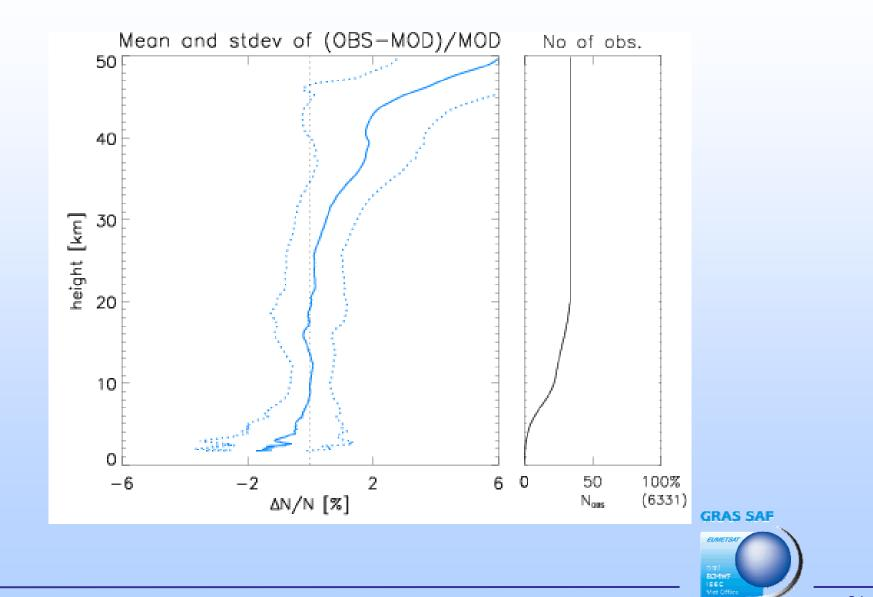


Setting only



EVMETSAT DITI BCI-WT TECC Vet Office

Low latitudes



Current QC criteria on refractivity

Profiles are flagged if one of the following occurs:

- Refractivity profile does not reach below 20 km
- $Abs((O-B)/B) \ge 10\%$ somewhere below 35 km
- Refractivity profile reach below model surface
- Altitude is not monotonically increasing
- Refractivity is negative

EVMETSAT

development plans

process the RO profile data into climate data products, consisting of

- standard climate variables: temperature, humidity, geopotential heights
- non-standard climate variables: RO bending angle, RO refractivity
- estimates of errors (sampling + observational)

develop and study relevant climate data sets, including

- investigations of the joint use of CHAMP / COSMIC / MetOp RO data
- comparisons of RO based climate data with data sets based on radiosondes, MSU/AMSU, and reanalyses

provide climate data as a user service for climate research and monitoring



The GRAS SAF climate data products are built upon the existing offline products. The climate products extend the range of such products offered to users.

Climate data product	2D zonal grid: ¹ climate + errors	Time resolution	Spatial ² resolution	Formats, graphical	Formats, numerical	Time plan ³
CBA: bending angle	yes	Monthly	5 deg latitude	PNG, JPG	ASCII, netCDF	Q2 2010
CRG: refractivity	yes	Monthly	5 deg latitude	PNG, JPG	ASCII, netCDF	Q2 2010
CTE: temperature	yes	Monthly	5 deg latitude	PNG, JPG	ASCII, netCDF	Q2 2010
CHG: spec. humidity	yes	Monthly	5 deg latitude	PNG, JPG	ASCII, netCDF	Q2 2010
CZG: geopot. height	yes	Monthly	5 deg latitude	PNG, JPG	ASCII, netCDF	Q2 2010

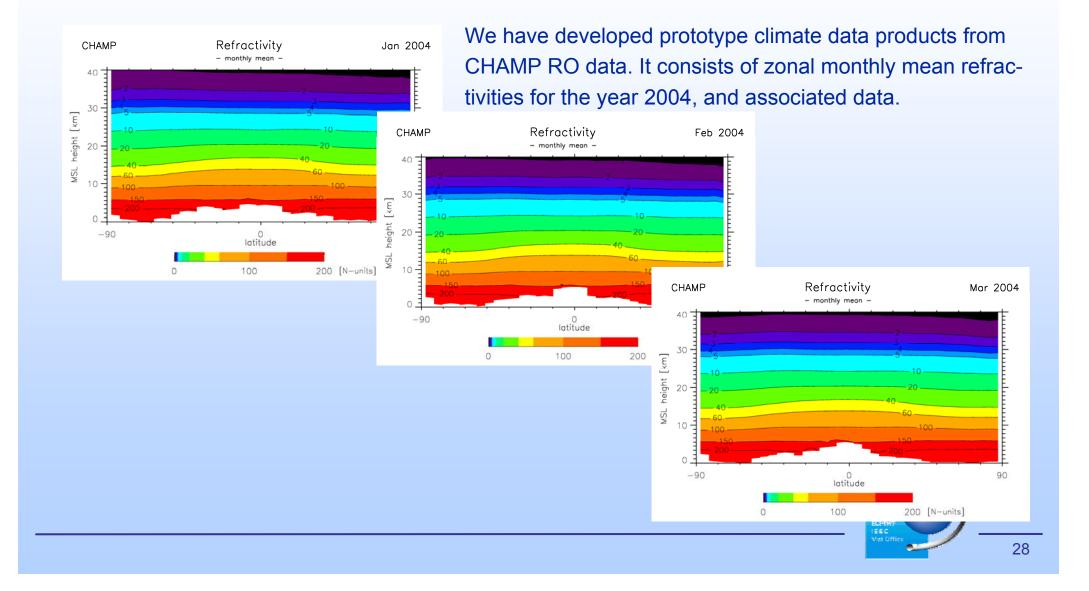
¹ A latitude-height grid where the height can be expressed in MSL height, geopotential height, or in terms of pressure.

² The maximum resolution in height is determined by the height resolution of the profiles.

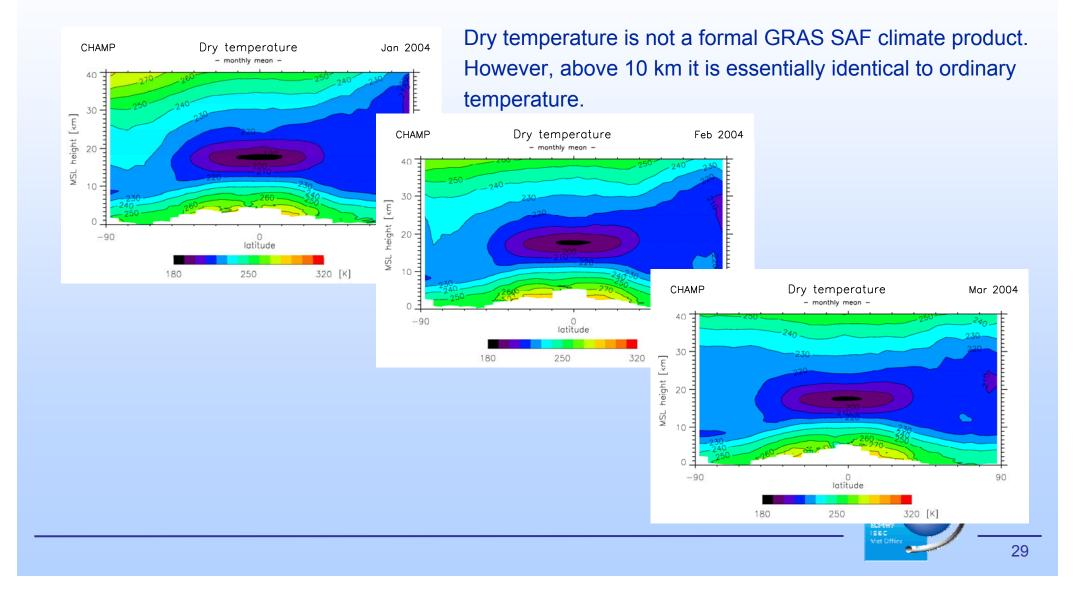
³ Suggested start of operations, assuming a Climate ORR in Q1 2010.



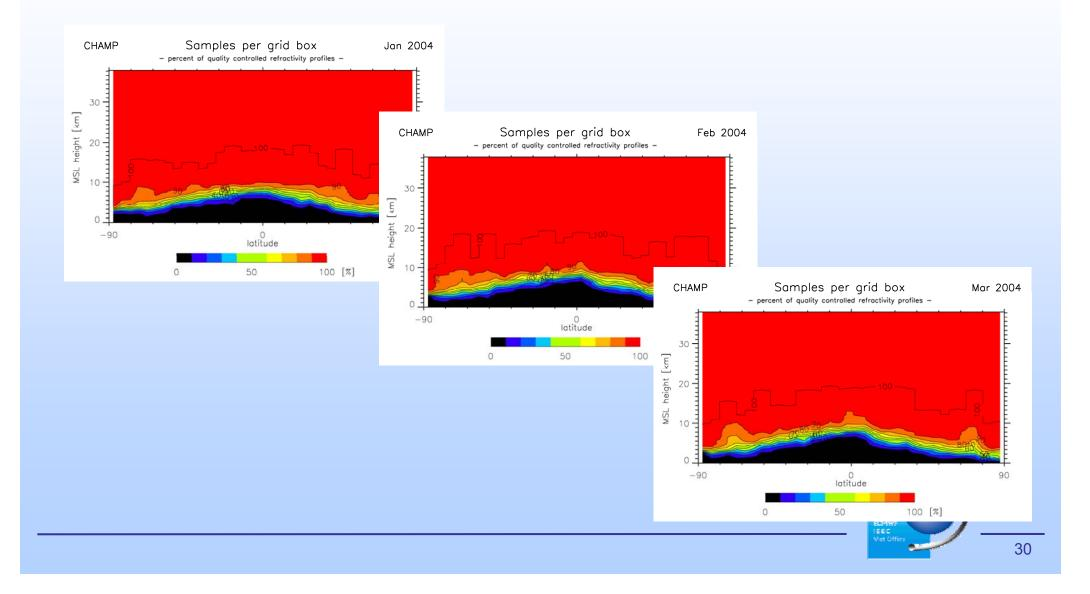
- zonal monthly-mean refractivity from CHAMP RO data -



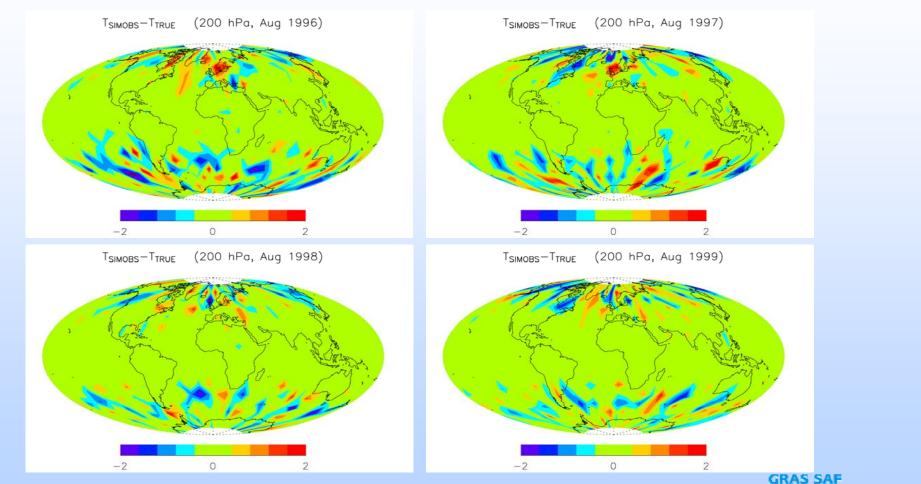
- zonal monthly-mean "dry" temperature from CHAMP RO data -



- relative grid-box sampling density from CHAMP RO data -

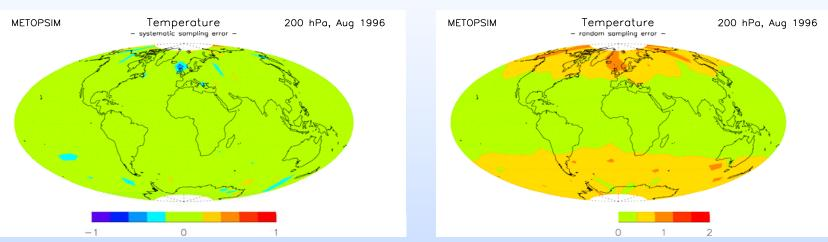


estimates of sampling errors



Make "observations" during 25 August months in ERA-40 at the actually observed locations and times. Compute the "observed" climate data, the corresponding "true" climate data, and get 25 error fields.

- estimates of sampling errors -



Systematic and random errors due to the sampling



– summary -

- we plan to extend the range of offline products by developing a set of GRAS SAF climate data products: zonal monthly means of BA, N, T, q, and Z (geopot. height) at a 5 degree latitudinal resolution
- the primary climate data grid will be supplemented by lower temporal (seasonal, annual) and spatial (hemispheric, global) resolutions
- the focus is on GRAS RO data, but we will also investigate the joint use of data from other RO missions (e.g., CHAMP, COSMIC)
- the climate data products will be made available to users on GARF during the first half of 2010 (following a Climate ORR review)
- prototype climate data products have already been developed from CHAMP data for the year 2004, with a focus on refractivity but also temperature. A range of associated climate data and statistics are also produced for monitoring and development purposes.

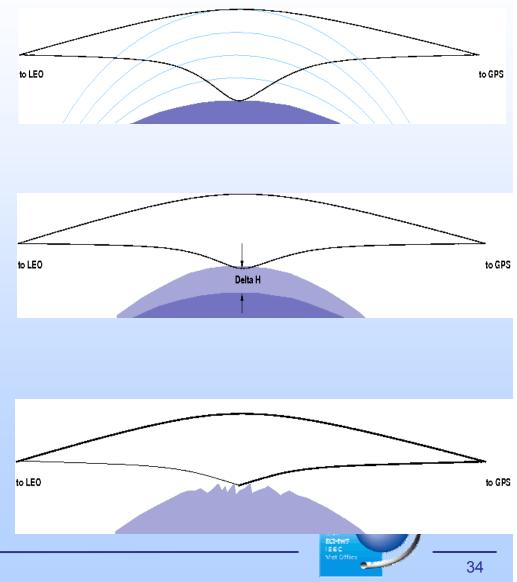


RO Surface Reflections

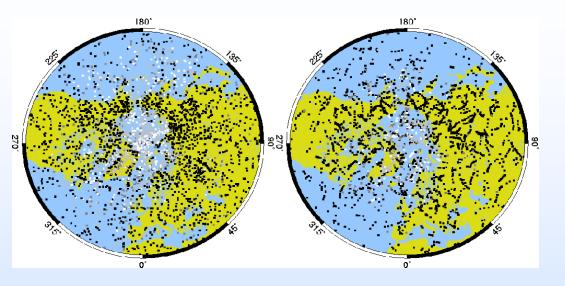
Quality check of RO data;

Additional possible applications:

- Altimetry: vertical displacements of the reflecting surface change the delay of the reflected signal with respect to the direct;
- Sea Ice type/coverage: dielectric and structural properties of the surface might modify the reflecting capabilities of the surface;



Sea and Ice RO Reflections



North pole region: Feb (left) and Sept (right) 2004+2005

Sea Ice type/coverage: preliminary work show seasonal patterns in the quantity/quality/power of reflected signals over the Polar Ice.

- Power: how to define Reflected Power? normalization?
- Other effects: is the Reflected Power affected by atmospheric conditions? other effects rather than/in addition to surface properties?
- Scattering Modelst: are there ice/ice-type scattering models suitable for Lband and grazing angles of elevation?





Summary & Outlook

- GRAS SAF: Will supply continuous, operational radio occultation data for NWP weather forecasts (in near-real time) and climate research (offline) as part of EUMETSAT's EPS system; RO refractivity products from GRAS on MetOp are expected to be available from Sept 2008
- NWP: RO impact results are very encouraging and support the case for assimilating GPS RO measurements operationally
- **CLIMATE:** RO data are ideal for climate studies (global, calibration free)

- New applications:

- Surface reflections
- Planetary boundary layers

GRAS SAF data, ROPP, information:



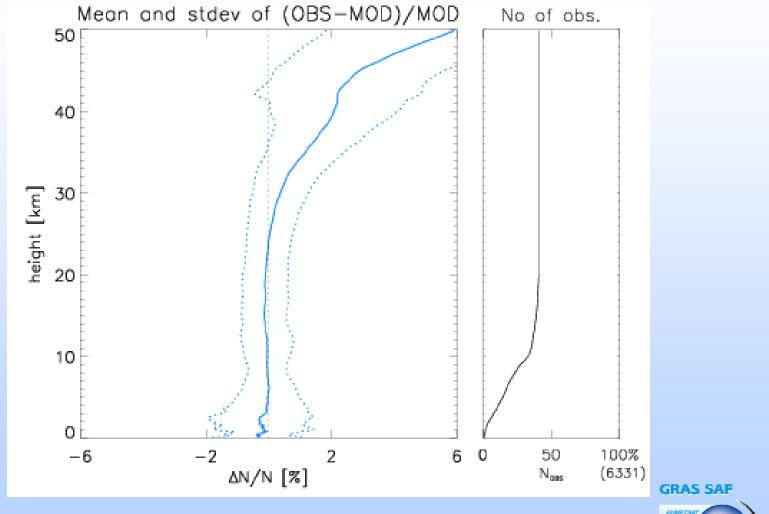






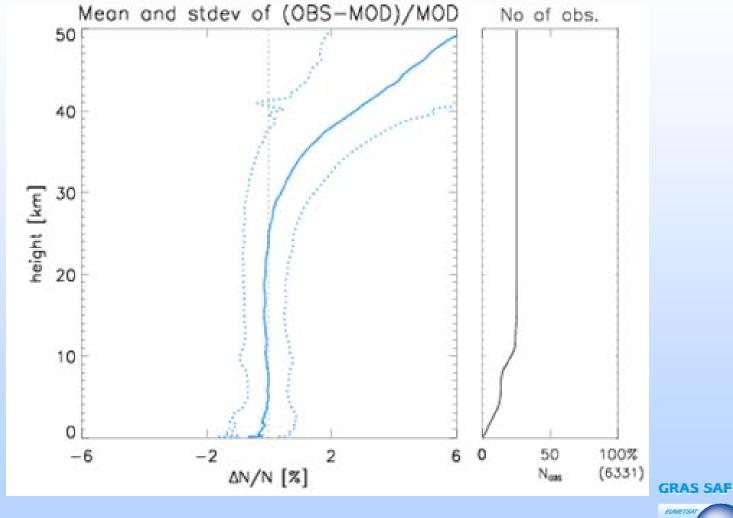


Mid latitudes



EUMETSAT

High latitudes



Dri BCHWF TEEC Vet Office

Processing/inversion steps

- Elimination of impact parameter ambiguities (monotonization)
- Linear interpolation to a fixed impact parameter grid with steps ~100 m
- Smoothing of bending angles using a sliding cubic polynomial fit (~1 km window)
- Identification of a climatological refractivity profile (from the MSIS90 model)
- Calculation of MSIS90 climatological model bending angle using the Abel transform
- Calculation of fitting factor from linear regression of the data to the climatological model bending angle profile in the height interval 30-50 km.
- Multiplication of climatological bending angle profile with the fitting factor
- Combined ionospheric correction and statistical optimization
 - ► Calculation of strongly smoothed ionospheric signal (L1 L2)
 - Estimation of ionospheric signal and noise covariances using the highest part (above 50 km)
 - Calculation of relative mean deviation of neutral bending angle from the model bending angle using the data at heights 12-35 km
 - Optimal linear combination using the covariances
- Inversion to refractivity via the Abel transform assuming exponential decrease of the bending angle profile above ~100 km



zonal monthly-mean refractivity from ECMWF

