A European Regional Reanalysis (EURRA)

Elements of a possible project

Results from a Workshop, 21-22 November 2005, ECMWF

Adrian Simmons

Participants • European Environment Agency

- Philippe Crouzet

ECMWF Member States

- Austria (Helfried Scheifinger)
- Denmark (Eigil Kaas, Leif Laursen)
- Finland (Carl Fortelius, Sylvain Joffre)
- France (Pierre Bessemoulin, François Bouttier)
- Germany (Franz Berger, Jörg Schulz)
- Netherlands (Jeanette Onvlee)
- Norway (Øyvind Saetra, Ole Einar Tveito)
- Portugal (Pedro Viterbo)
- Spain (Jana Sánchez Arriola)
- Sweden (Bengt Dahlström, Anna Jansson, Per Kållberg)
- Switzerland (Mark Liniger)
- United Kingdom (Richard Jones, Andrew Lorenc)
- Invited Expert
 - Fedor Mesinger (NCEP & University of Maryland)

• ECMWF

- Dick Dee, Sakari Uppala, Adrian Simmons
- Dominique Marbouty, Philippe Bougeault, Walter Zwieflhofer, Tony Hollingsworth

Why?

Clear requirement for processed data expressed by the European Environment Agency (EEA):

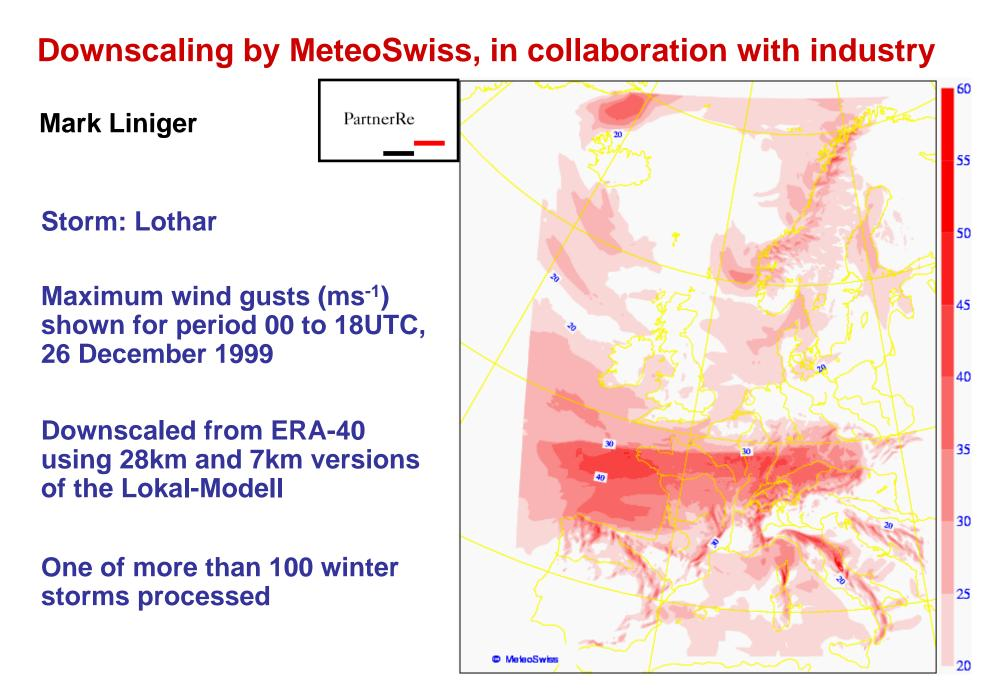
- Primary interest is in data over land for assessing primary water resources, water composition, status and potential of ecosystems, air quality and climate-change issues
- Interest in ocean data for coastal erosion and sediment transport
- Partner bodies have other interests, e.g. JRC's activities in flood- and crop-forecasting
- Coverage back to 1975/76 is required; coverage to the late 1940s is desirable if product quality is sufficient
- Resolution should be 10km or finer if feasible
- Hindcast and forecast/simulation data are also required

Other envisaged requirements include those of offshoreenergy and insurance industries

How?

Various approaches are possible:

- Downscaling of ERA-40 and successor global reanalyses using regional models and lower-boundary values
- Separate approaches for particular types of fields, such as:
 - Specialised analyses of two-metre temperature, precipitation, snow cover, …
 - Surface analyses from Land Data Assimilation Systems
 - Analyses of atmospheric constituents from regional air-quality models
- Full European-domain reanalyses using regional data assimilation systems



SMHI mesoscale analysis

Anna Jansson and Per Kållberg

Resolution:

- 11 km
- 6 hourly

Analysed parameters:

- 2 m temperature
- 12 and 24 h acc. precipitation
- 10 m u- and v-wind

Analysed method:

Optimal Interpolation

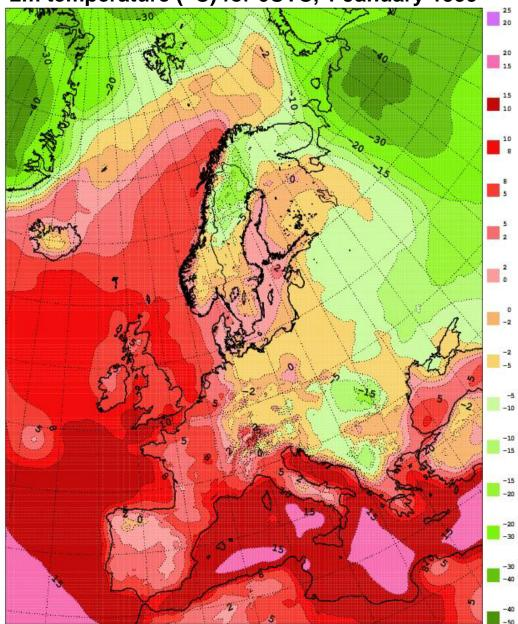
Time period:

• 1990 – 2004

Input data:

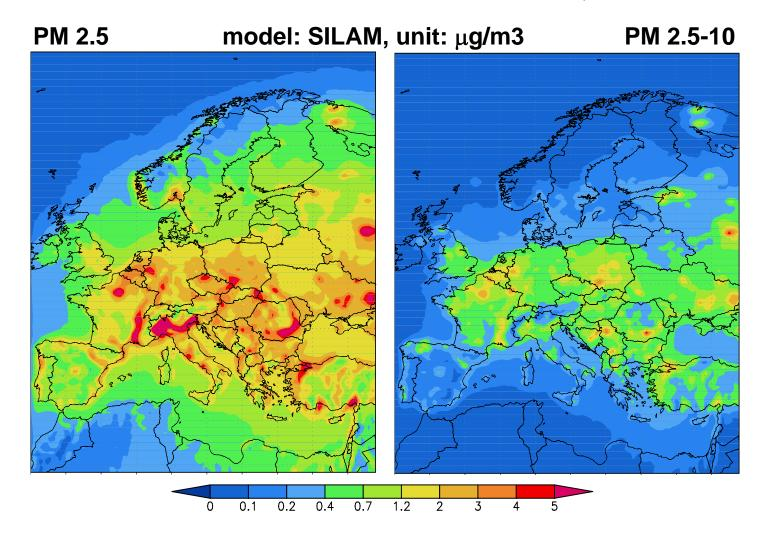
- ERA-40/ECMWF-OPS as first guess
- Observations from SMHI's archive

2m temperature (°C) for 6UTC, 1 January 1999

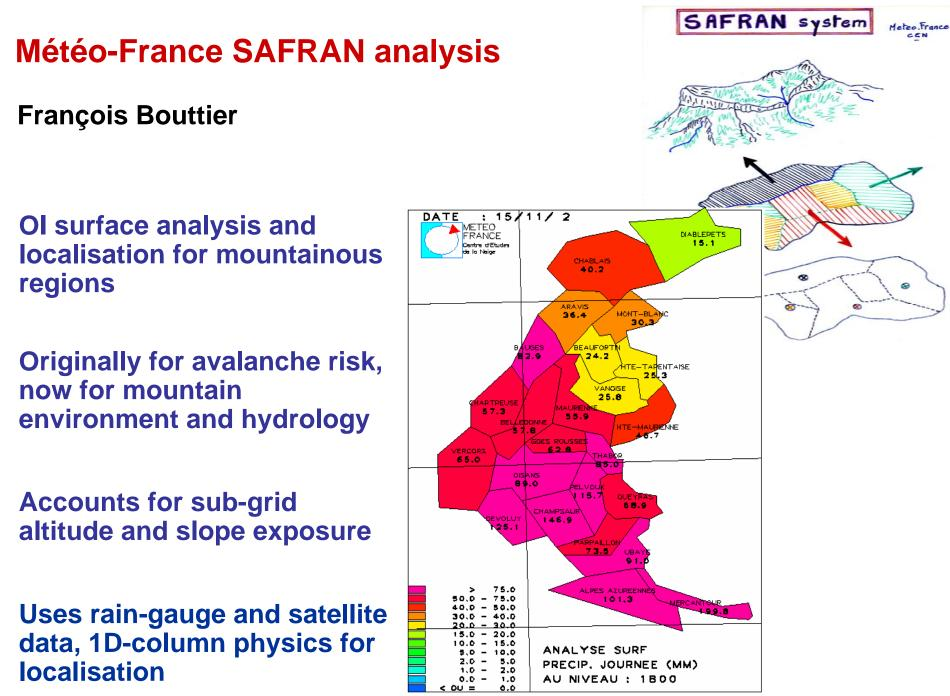


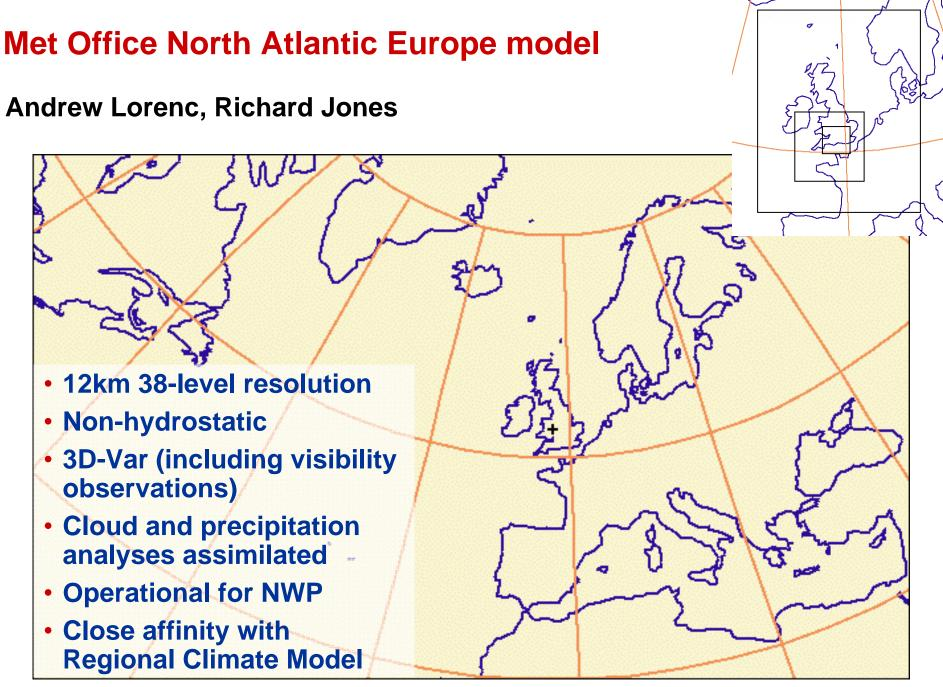
FMI analysis of atmospheric composition


Sylvain Joffre



Particulate matter concentrations, 2000

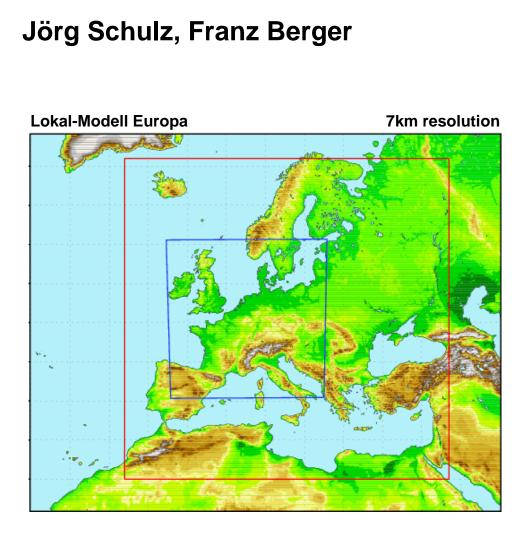




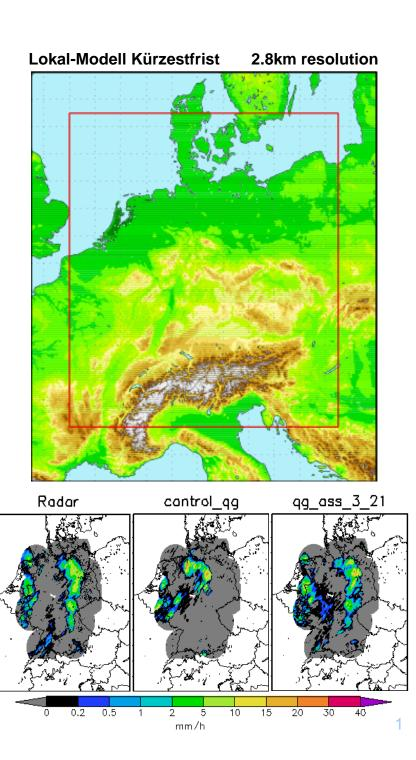


Analysis: radar composite + precipitation rates derived from satellite and synoptic reports where radar data were unavailable. Archived since 2002.

CDLDUR KEY [mm/hr] 0.0 : 0.25 0.25 : 0.5 0.5 : 1.0 1 : 2 2 : 4 4 : 6 6 : 16 16 : 32 >32



DWD local and mesoscale models



North American Regional Reanalysis

Fedor Mesinger

Resolution:

- 32 km
- 3 hourly

Analysis:

- 3D-Var
- Assimilation of analysed precip

January

NARR

Lateral BCs:

NCEP-DOE Reanalysis 2

Time period:

200

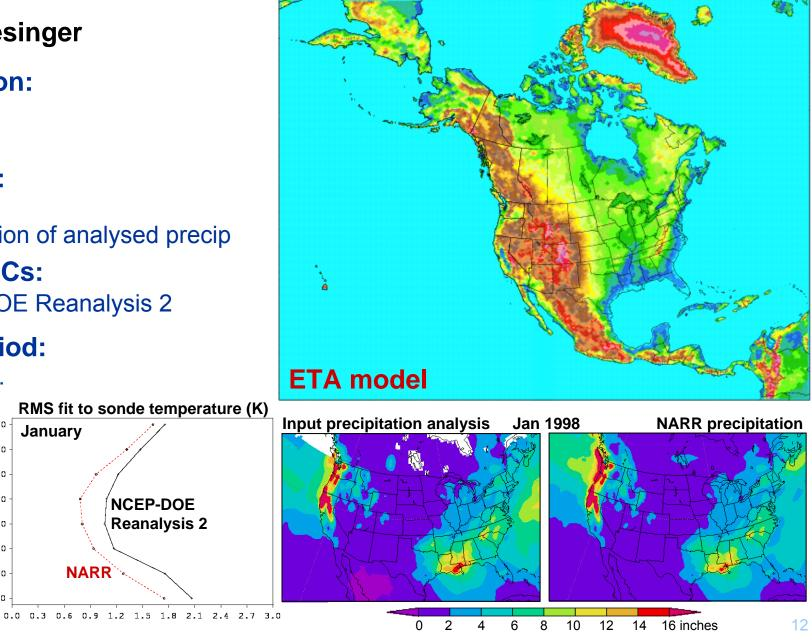
250 300

edu 500

700

850 1000

• 1979 – ...



EUROGRID Showcase

Bengt Dahlström

• A project now adopted by the EUMETNET Council

• EUROGRID was conceived as:

- creating a database of gridded meteorological values covering Europe (now viewed as coming from EURRA)
- providing a product-generation system based on this database
- providing a system for dissemination of information to users

• EUROGRID Showcase is a demonstrator, providing:

- a sample database of gridded values
- a package for the creation of climatological products
- an assessment of present estimation methods for temperature, precipitation, wind and humidity
- a report on experience from the Showcase
- Implications for data services for EURRA will need to be assessed with EUMETNET and the EEA

Examples of possible national contributions of digitised data for assimilation/validation

| Netherlands | Radar and other ground-based remote sensing data Cabauw validation data Atmospheric composition data | |
|-------------|--|--|
| Norway | Historical sea-ice data – weekly since 1960s Gridded 1km resolution temperature, precipitation and snow-water-equivalent over Norway | |
| Portugal | Data rescue would be focussed on EURRA Additonal precipitation data Navy buoys | |
| Spain | All available GTS and climatological-network data Pluviometric data are already in digitised form, but early radiosonde, pilot and synop data need digitisation | |

Elements of a EURRA project

- 1) Design and organisation
- **2)** Development of database of observations
- **3)** Provision of input data fields and other 2D analyses
- **4)** R&D in data assimilation for regional reanalysis
- **5)** Production of reanalyses
 - Pre-production testing
 - Production itself
 - Post-processing
- 6) Validation
- 7) Dissemination

EURRA element 1: Design and organisation

Timetable and scope of project

- What balance should be struck between 3D/4D data assimilation activities and specialised 2-D analysis activities?
- Should project include future ERA-65/75 global reanalysis?
- What are possible production phases? Over what domain?
- User requirements and involvement
 - Needed for detailed design and implementation
- Overall organisation of project
 - Leadership
 - Choice of regional data assimilation system(s)
 - Distribution of other tasks
 - Cost estimates
 - Funding possibilities
- Management structure

Possible EURRA timetable and production phases

| Phase | Resolution | Name and | Production |
|-------|---------------|--|------------|
| | and Period | nature | period |
| 1 | 10km regional | EURRA-1 | 2008-2010 |
| | 1957-2009 | Downscaled from ERA-40 and ERA-Interim | 2006-2010 |
| 2 | 10km regional | EURRA-2 | 2009-2010 |
| | 1989-2009 | Reanalysis using ERA-Interim lateral BCs | |
| 3a | 10km regional | EURRA-3 | 2011-2013 |
| | 1938/48-2012 | Reanalysis using ERA-65/75 lateral BCs | |
| 3b | 2km regional | EURRA-4 | 2011-2013 |
| | 1938/48-2012 | Downscaled from EURRA-3 | |
| | 2km regional | EURRA-5 | |
| 4 | 2km regional | Reanalysis using lateral BCs from | 2014-2015 |
| | 1989-2012 | ERA-65/75 and/or EURRA3 | |

EURRA element 2: Development of database of observations

- Should be linked with other activities and initiatives
 - ECSN, JRA, NCAR, NCDC, ...
- National European efforts to prepare additional datasets
- EURRA development and production requires:
 - Gathering data from various sources
 - Creating optimal merged input datasets
 - Pre-assimilation formatting and quality control
- Database will be an internal deliverable of EURRA in its own right
 - Data policy issues need consideration
- Applicable for global as well as regional reanalysis

EURRA element 3: Provision of input data fields and other 2D analyses

- Regional assimilation system(s) will require a number of data fields to be specified, depending on design of system
- Fields (mostly time-varying) may include:
 - Sea-surface temperature and ice distributions
 - Lake temperatures and ice state
 - Land-surface and soil characteristics
 - Precipitation and snow analyses
 - Atmospheric composition

.

- Fields will be external deliverables of EURRA in their own right
- Will be complemented by 2D (model-free or specialised modelbased) analyses of certain observations, as alternatives to reanalysis products. These should be linked to other activities (CM, OSI and other SAFs, ...)

EURRA element 4: R&D in data assimilation for regional reanalysis

- Refinement of regional data assimilation systems for application in reanalysis, including:
 - Specification of background and observation error covariances
 - Bias handling (model as well as observational)
 - Choice of domain
 - Development of monitoring tools and quality measures
 - Implementation of run-time diagnostics in assimilating model
- Use of radar data, and other aspects of use of precip data
- Use of early satellite data
- Coastal ocean assimilation

EURRA element 5: Production of reanalyses

- Pre-production testing
 - Time for this should not be underestimated
- Production
 - Monitoring is key activity
 - Extent of requirement for on-the-fly data-use and bias-correction decisions will depend on extent of pre-data screening and use of adaptive bias-correction systems

Post-processing

- Formation of additional datasets: monthly means, climatologies, subsets for specialised users, …
- Revision of archive streams (time series, feedback information, output grids, ...)
- Blends into validation and dissemination elements

EURRA element 6: Validation

- Linked to primary user requirements
- Activated for pre-production testing
- Done in part by the primary production team, with the remainder distributed among other stakeholders
- Validation should be a "near-real-time" activity as production proceeds
 - Forms a component of production monitoring

EURRA element 7: Dissemination

- Documentation
- Data services
- User support
- Workshops
- Training

EURRA: Next steps

- Workshop report and presentations have been published (now without restriction) on ECMWF website
- Conclusions have been presented to the ECMWF and EUMETNET Councils
- The EEA has discussed the idea of the project with its Member States and received a favourable initial response
- The EEA will announce a vacancy for a Consultant to help develop the project
- It is envisaged that the Consultant will work with representatives of ECMWF and the European regional NWP consortia to develop a detailed proposal for the project